PHASE I ENVIRONMENTAL SITE ASSESSMENT **Agricultural Property** Area 2 of the Gateway Business Park Beloit, WI 53511

> **Prepared For:** Mr. Andrew Janke **City of Beloit 100 State Street** Beloit, Wisconsin 53511

Prepared By: Free Flow Technologies, Ltd. 9918 North Alpine Road Machesney Park, Illinois 61115 (815) 636-0166 Free Flow Technologies, Ltd. Job # 367.18

ËIT removic

Cristopher Proctor, PE

4/23/12 #/23/2012

Date

Date

ABSTRACT

Free Flow Technologies, Ltd. (Free Flow) has conducted a Phase I environmental assessment of the property known as AGRICULTURAL PROPERTY, AREA 2 OF THE GATEWAY BUSINESS PARK, BELOIT, WISCONSIN 53511. The purpose of the Phase I assessment was (1) to conduct a site history and review of the land usage; (2) to identify recognized environmental conditions on the property in accordance with the applicable ASTM standards; and (3) to identify the presence or likely presence of a release or a substantial threat of a release of a petroleum product, hazardous substance or pesticide at, on, to, or from the property. This assessment was conducted in accordance with the applicable provisions of the Wisconsin Department of Natural Resources and ASTM Standards E1527-05 and E1528-06. Angela P. Jevremovic of Free Flow conducted the property survey on April 18, 2012. The interviewing process and review of regulatory databases were conducted between April 6, 2012 and April 23, 2012. No recognized environmental conditions were noted with respect to the property.

TABLE OF CONTENTS

1.0 INTRODUCTION	1
1.1 PURPOSE	1
1.2 DETAILED SCOPE OF SERVICES	
1.3 SIGNIFICANT ASSUMPTIONS	
1.4 LIMITATIONS AND EXCEPTIONS OF ASSESSMENT	1
1.5 SPECIAL TERMS AND CONDITIONS	
1.6 USER RELIANCE	2
2.0 SITE DESCRIPTION	2
2.1 LOCATION AND LEGAL DESCRIPTION	2
2.2 STE AND VICINITY GENERAL CHARACTERISTICS	
2.4 DESCRIPTION OF STRUCTURES, ROADS, AND OTHER IMPROVEMENTS ON SITE	2
2.5 CURRENT USES OF ADJOINING PROPERTIES	
3.0 USER PROVIDED INFORMATION	3
3.1 TITLE RECORDS	
3.1 TITLE RECORDS	
3.3 SPECIALIZED KNOWLEDGE	
3.4 VALUATION REDUCTION FOR ENVIRONMENTAL ISSUES	
3.5 OWNER, PROPERTY MANAGER, AND OCCUPANT INFORMATION	
3.6 REASON FOR PERFORMING PHASE I	3
3.7 OTHER	3
4.0 RECORDS REVIEW	3
4.1 STANDARD ENVIRONMENTAL RECORD SOURCES	
4.1 STANDARD ENVIRONMENTAL RECORD SOURCES	
4.1.2 CERCLIS Sites	
4.1.3 CERCLIS Siles	
4.1.4 RCRA CORRACTS Facilities	
4.1.5 RCRA NON-CORRACTS TSD Facilities	
4.1.6 RCRA Generators	
4.1.7 ERNS List	
4.1.8 Solid Waste Landfill Sites	
4.1.9 LUST Sites	
4.1.9 LOST Sites	
4.1.11 RCRA NLR Sites	
4.1.12 State Spill Sites	
4.1.13 State Other Sites	
4.2 ADDITIONAL ENVIRONMENTAL RECORD SOURCES	
4.2.1 Wisconsin DNR Information	
4.2.2 COMM Information	
4.3 PHYSICAL SETTING SOURCES	
4.3.1 Topographic Map Information	8
4.3.2 Soil Conservation Service Soil Maps	8
4.4 HISTORICAL USE INFORMATION ON THE PROPERTY	8
4.4.1 Aerial Photographs	8
4.4.2 Fire Insurance Maps	
4.4.3 Tax Files	
4.4.4 Title Information	
4.4.5 City Directory Information	
4.4.6 Building Department Records	
4.4.7 Zoning/Land Use Records	
4.4.8 Fire Department Records	11

4.4.9 Health Department Records	11
4.5 HISTORICAL USE INFORMATION ON ADJOINING PROPERTIES	11
5.0 SITE RECONNAISSANCE	
5.1 METHODOLOGY AND LIMITING CONDITIONS	11
5.2 GENERAL SITE SETTING.	
5.2.1 Current Property Use	
5.2.2 Past Property Use	
5.2.3 Current Uses of Adjoining Properties	12
5.2.4 Past Uses of Adjoining Properties	
5.2.5 Current or Past Uses in the Surrounding Area	12
5.2.6 Geologic, Hydrogeologic, Hydrologic, and Topographic conditions	
5.2.7 General Description of Structures	
5.2.8 Potable Water Supply	
5.2.9 Sewage Disposal System	
5.3 INTERIOR/EXTERIOR OBSERVATIONS	
5.3.1 Hazardous Substances in Connection with Identified Uses	
5.3.2 Storage Tanks	
5.3.3 Odors	
5.3.4 Pools of Liquid	
5.3.5 Drums 5.3.6 Hazardous Substance and Petroleum Products Containers	
5.3.7 Unidentified Substance Containers	
5.3.8 Polychlorinated Biphenyls (PCBs)	
5.4 INTERIOR OBSERVATIONS	
5.4.1 Heating/Cooling	
5.4.2 Stains or Corrosion	
5.4.3 Drains and Sumps	
5.5 EXTERIOR OBSERVATIONS	
5.5.1 Pits, Ponds, or Lagoons	
5.5.2 Stained Soil or Pavement	13
5.5.3 Stressed Vegetation	14
5.5.4 Solid Waste	
5.5.5 Waste Water	
5.5.6 Wells	
5.5.7 Septic Systems	14
6.0 INTERVIEWS WITH OWNERS AND OCCUPANTS	
6.1 INTERVIEW WITH OWNER 6.2 INTERVIEW WITH KEY SITE MANAGER	
6.3 INTERVIEW WITH RETSITE MANAGER	
6.4 INTERVIEWS WITH LOCAL GOVERNMENT OFFICIALS	
6.4.1 Local Fire Department	
6.4.2 Local Health Department	14
6.4.3 Local Environmental Agency	14
6.5 INTERVIEWS WITH OTHERS	15
7.0 SUMMARY OF FINDINGS	
8.0 OPINION	
9.0 CONCLUSIONS	
10.0 DEVIATIONS	
11.0 ENVIRONMENTAL PROFESSIONAL STATEMENTS	
12.0 ADDITIONAL SERVICES	
13.0 REFERENCES	
Phase I Environmental Site Assessment	
Priase 1 Environmental Site Assessment	page iii

Tables:

- 1. LUST Sites
- 2. UST Sites
- 3. State Spill Sites
- 4. State Other Sites
- 5. BRRTS Information
- 6. COMM Information
- 7. Aerial Photograph Information
- 8. Assessor Information
- 9. Title Information

Attachments:

- A. Site Location Map
- B. USGS Topographic Map
- C. Plat Map
- D. Photograph Documentation & Site Inspection Checklist
- E. Database Report on the Subject Property
- F. RR Map
- G. Aerial Photographs
- H. Resumes
- I. Contract

1.0 INTRODUCTION

1.1 PURPOSE

The purpose of the Phase I assessment was (1) to conduct a site history and review of the land usage; (2) to identify recognized environmental conditions on the property in accordance with the applicable ASTM standards; and, (3) to identify the presence or likely presence of a release or a substantial threat of a release of a petroleum product, a hazardous substance or pesticide at, on, to, or from the property. Recognized environmental conditions are defined by ASTM as follows: The presence or likely presence of any hazardous substances or petroleum products under conditions that indicate an existing release, a past release, or a material threat of a release of any hazardous substances or petroleum products into structures on the property or into the ground, groundwater, or surface water of the property. The term includes hazardous substances or petroleum products even under conditions in compliance with laws. The term is not intended to include de minimis conditions that generally do not present a material risk of harm to public health or the environment and that generally would not be the subject of an enforcement action if brought to the attention of appropriate government agencies.

1.2 DETAILED SCOPE OF SERVICES

The scope of work is limited by the specific purpose of the Phase I assessment. Our scope of work included a site inspection, interviews with key personnel, and a review of regulatory databases. No sampling was conducted. There are no warranties or representations, expressed or implied, included or intended in this report. We have not been retained to provide advice or consultation on any other environmental or engineering matters relating to the property. Such matters as compliance with zoning and building codes, wetlands, OSHA, stormwater, pretreatment, permitting, contingency planning, training, and other environmental or engineering requirements are outside the scope of this assessment.

The site reconnaissance included an inspection of the property by Angela P. Jevremovic of Free Flow. This inspection included all site boundaries and was conducted on April 18, 2012. This environmental assessment has been conducted and prepared in accordance with customary methods and practices in the field of environmental science and engineering. Free Flow used professional judgment in presenting information and formulating recommendations. Nevertheless, environmental assessments are inherently limited in the sense that information obtained is based on limited research and site investigation.

1.3 SIGNIFICANT ASSUMPTIONS

For the purposes of this report, we have made an estimation of groundwater flow. However, localized groundwater flow direction is site specific and may vary according to seasonal fluctuations.

1.4 LIMITATIONS AND EXCEPTIONS OF ASSESSMENT

The information contained within this environmental assessment is based on the conditions of the subject property at the time of our survey. Future activities or operations that may alter the environmental conditions of the subject property are not addressed in this report.

1.5 SPECIAL TERMS AND CONDITIONS

No special terms or conditions were employed during the preparation of the Phase I Environmental Assessment. This assessment was conducted in accordance with ASTM Standards E1527-05 and E1528-06.

1.6 USER RELIANCE

The information contained in this report is confidential in nature. This report is exclusively for the use and benefit of the City of Beloit and its representatives. It is not for the use or benefit of any other person or entity.

2.0 SITE DESCRIPTION

2.1 LOCATION AND LEGAL DESCRIPTION

The subject property is located in a rural area east of the City of Beloit in Rock County, Wisconsin. The property is situated south and east of Gateway Boulevard, and north of Colley Road. The area has several property identification numbers and addresses which are found in Section 4.4.3, Tax Files. The property is located in part of the southeast quarter of Section 29 and part of the southwest quarter of Section 28, Township 1 North, Range 13 East of the Fourth Principal Meridian. A map of the area is provided in Attachment A, a United States Geological Survey Topographic Map is included in Attachment B and a plat map/site plan (indicating property boundaries) is provided in Attachment C.

2.2 SITE AND VICINITY GENERAL CHARACTERISTICS

The subject property consists of a total of approximately 79 acres of land east of Beloit. No buildings are located on the property. The land consists of some agricultural areas, dirt areas, and grassy areas. See Attachment D for photographic documentation of site conditions.

Visual inspection of the soil surface indicates no areas of apparent spills or contamination. No dead or discolored areas were evident.

The neighboring properties consist of commercial/light industrial properties, agricultural properties and a residential property.

2.3 CURRENT USE OF PROPERTY

The property is currently being used for farming and is currently owned by the Beloit Economic Development Corporation.

2.4 DESCRIPTION OF STRUCTURES, ROADS, AND OTHER IMPROVEMENTS ON SITE

No improvements were observed on the property.

2.5 CURRENT USES OF ADJOINING PROPERTIES

The following property uses were observed in the immediate vicinity of the subject site:

- North: Gateway Blvd. and agricultural properties.
- East: Agricultural and residential properties.

- South: Colley Road; beyond which is a commercial/light Industrial property (Specialty Tool, Inc.) and agricultural properties.
- West: Gateway Blvd.; beyond which is a commercial/light industrial property (The Morse Group) and agricultural properties.

3.0 USER PROVIDED INFORMATION

3.1 TITLE RECORDS

The City of Beloit did not provide any title records.

3.2 ENVIRONMENTAL LIENS OR ACTIVITY AND USE LIMITATIONS

The City of Beloit was not aware of any environmental liens or activity and use limitations for the subject property.

3.3 SPECIALIZED KNOWLEDGE

The City of Beloit was not aware of any environmental problems associated with the subject property.

3.4 VALUATION REDUCTION FOR ENVIRONMENTAL ISSUES

The City of Beloit was not aware of any valuation reduction of the subject property due to environmental issues.

3.5 OWNER, PROPERTY MANAGER, AND OCCUPANT INFORMATION

The subject property is currently owned by Beloit Economic Development Corp. The property is currently being used as farmland.

3.6 REASON FOR PERFORMING PHASE I

Free Flow was retained by the City of Beloit to perform this Phase I Environmental Assessment due to potentially selling the property.

3.7 OTHER

No other information was provided by the City of Beloit.

4.0 RECORDS REVIEW

The following information is based on the site survey, interviews, and regulatory records review. The following subjects are addressed: NPL, CERCLIS, NFRAP, CORRACTS, RCRA TSDs, RCRA generators, ERNS, SWL, leaking underground storage tank (LUST) sites, USTs, RCRA NLR, State Spill, and State Other sites.

The ASTM Standards for Phase I Environmental Assessments (E1527-05 and E1528-06) require that Phase I reports evaluate surrounding properties to assess their potential to impact the subject property. Free Flow contracted FirstSearch Technology Corporation (FirstSearch) to perform a database search of NPL, CERCLIS, NFRAP, CORRACTS, RCRA TSDs, RCRA generators, ERNS, SWF, LUSTs, USTs, RCRA NLR State Spill, and State Other

sites in the area of the subject property. This report can be found in Attachment E. Free Flow carefully reviewed information provided by FirstSearch and made additional inquiries as necessary. Sites that may have the potential to impact the subject property are marked with an asterisk (*). Those sites without an asterisk do not have the potential to impact the subject property. The potential of a site to impact the property is evaluated by 1) direct visual observations (spills, discharges, storage areas, etc.), 2) from information obtained through research of available records relating to matters such as potential soil/groundwater contamination, migratory pathways, etc., 3) from visual inspection of any listed sites, 4) information obtained through the regulatory database search, 5) estimated direction of groundwater flow, and 6) from the proximity/location of any other sites with regard to the subject property.

4.1 STANDARD ENVIRONMENTAL RECORD SOURCES

4.1.1 NPL Sites

The United States Environmental Protection Agency (USEPA) maintains the National Priority List (NPL). Sites on the NPL have been identified by the USEPA as the sites in need of immediate cleanup. Hazardous waste sites are first placed on the CERCLIS list, then further evaluated using the Hazard Ranking System. The sites receiving the highest scores under the Hazard Ranking System may be placed on the NPL. The subject property is not listed on the NPL. No NPL sites are listed within one mile of the subject property.

4.1.2 CERCLIS Sites

The Comprehensive Environmental Response, Compensation, and Liability Act (CERCLA, also known as Superfund) of 1980 created a federal program to contain and remove releases of hazardous substances, and to identify and clean up sites contaminated with hazardous substances. The USEPA controls the implementation of CERCLA in coordination with State Agencies.

The USEPA publishes a federal data base containing all sites reported to the Agency as potential contamination problems. This database, known as CERCLIS (CERCLA Information System), was searched by FirstSearch and has been reviewed by Free Flow to more fully characterize the subject site and its surrounding properties. This list is an automated inventory of all reported sites under review for study or clean up under CERCLA. The subject property is not listed on CERCLIS. No CERCLIS sites are listed within one mile of the subject property.

4.1.3 CERCLIS NFRAP Sites

The USEPA also publishes a list of CERCLA sites that have been reclassified as No Further Remedial Action Planned (NFRAP). This was begun in February of 1995 as part of the Brownfields Redevelopment Program. These former CERCLIS sites have been delisted because a lack of significant contamination was found. The subject property is not listed as a CERCLIS NFRAP site. No CERCLIS NFRAP sites are listed within one mile of the subject property.

4.1.4 RCRA CORRACTS Facilities

The Resource Conservation and Recovery Act (RCRA) of 1976 established the basic framework for federal regulation of hazardous waste. RCRA regulates the generation, transportation, treatment, storage, and disposal of hazardous waste through a comprehensive "cradle to grave" network of hazardous-waste management.

The USEPA maintains the CORRACTS database of corrective action sites which includes all sites where corrective action has been reported. The subject property is not listed on CORRACTS. No CORRACTS facilities are listed within one mile of the subject property.

4.1.5 RCRA NON-CORRACTS TSD Facilities

The USEPA maintains the Resource Conservation and Recovery Information System (RCRIIS) database, which contains information on hazardous waste handlers regulated by the USEPA under RCRA. The treatment, storage and disposal facility (TSD) database is a subset of the complete RCRIS file and includes facilities which treat, store, dispose, or incinerate hazardous waste. The subject property is not listed as a TSD facility. No RCRA TSD facilities are listed within one-half mile of the subject property.

4.1.6 RCRA Generators

The USEPA generates a list of RCRA generators. These are facilities that generate large or small quantities of hazardous waste. To more fully characterize the environmental conditions of the subject site, FirstSearch conducted a search of RCRA generators within one-quarter mile of the site. The subject property is not listed as a RCRA generator. No RCRA generators are listed within one-quarter mile of the subject property.

4.1.7 ERNS List

The Emergency Response Notification System (ERNS) is a computer database that contains information about notifications of releases of oil and hazardous substances that have occurred throughout the United States and have been reported to the National Response Center, the ten USEPA Regions, or the U.S. Coast Guard. FirstSearch conducted a review of ERNS. The subject property is not listed on ERNS. No ERNS sites are located within one-quarter mile of the subject property.

4.1.8 Solid Waste Landfill Sites

The Solid Waste Landfill Site is the WDNR database listing of active and historic landfills. The subject property is not listed as a Solid Waste Landfill Site. No Solid Waste Landfill Sites are listed within one half mile of the subject property.

4.1.9 LUST Sites

The Wisconsin Department of Natural Resources (WDNR) publishes a list of Leaking Underground Storage Tank (LUST) Sites. This list is based on reported incidents of releases to the Agency. LUST sites pose environmental risks to neighboring properties due to their potential for subsurface migration (through soil or groundwater) of contaminants. To more fully characterize the environmental conditions of the subject site, FirstSearch has conducted a search of reported LUST sites within one-half mile of the subject site. The subject property is included on the LUST listing. No other LUST sites are located within one-half mile of the subject property.

NAME	ADDRESS	DISTANCE/ DIRECTION	STATUS
3949 E. Colley Road* 3040 E. Colley Road		SUBJECT PROPERTY	Closed
	Beloit, WI 53511		NFR Letter sent 1/31/05

TABLE 1. LUST SITES

* Potential to Impact the Subject Property

For the purposes of this report, we have made an estimation of groundwater flow. However, localized groundwater flow direction is site specific and may vary according to seasonal fluctuations. Groundwater flow on the subject property varies due to the size of the subject property based on surface topography.

4.1.10 UST Sites

The Wisconsin Department of Commerce (COMM) maintains records of registered USTs and ASTs in Wisconsin. USTs and ASTs are potential sources of environmental concern because of the possibility of spillage and/or leakage of petroleum products or chemicals into the ground. If released, these products have the potential to cause adverse health effects (contamination of drinking water) or life-threatening situations (fires or explosions). For these reasons, Free Flow has inspected the site for evidence of USTs and ASTs. No physical evidence (vent or fill pipes) of any USTs was noted on the subject property. FirstSearch reviewed the COMM listing to determine if the site has any registered USTs or ASTs. The subject property did appear on the COMM listing.

Neighboring sites with USTs and ASTs also have the potential to contaminate the soil and groundwater. For this reason, FirstSearch has reviewed the COMM listing of registered USTs and ASTs in and around the area of the subject property. The following registered UST and AST sites are listed within one-quarter mile of the subject property.

NAME	ADDRESS	DISTANCE/ DIRECTION	STATUS
City of Beloit*	3949 E. Colley Road Beloit, WI 53511	SUBJECT PROPERTY	Closed/Removed 1 UST (Closed/Removed)
Boutelle Realty*	Unknown Beloit, WI 53511	0.23 miles SW ADJACENT PROPERTY	Active 1 UST (Abandoned without product) 3 USTs (In Use)
Lester Wallace*	Route 1 (Colley Rd.) Beloit, WI	0.25 miles SW	Closed 1 UST (Abandoned without product)

TABLE 2. UST SITES

* Potential to Impact the Subject Property

As previously stated, groundwater flow on the subject property varies due to the size of the subject property based on surface topography.

4.1.11 RCRA NLR Sites

The USEPA maintains the RCRA Information System sites. This is a database of facilities not currently classified by the USEPA but still included in the RCRIS database. Reasons for non-classification include: failure to report in a timely matter; no longer in business; no longer in business at the listed address; and no longer generating hazardous waste materials in quantities that require reporting. The subject property is not listed as an NLR site. No NLR sites are located within one-half mile of the subject property.

4.1.12 State Spill Sites

The State Spill Sites is the Wisconsin Department of Natural Resources listing of all spills as maintained by the Remediation and Redevelopment Program Division. The subject property is not listed on the State Spill sites. The following State Spill sites are listed within one-half mile of the subject property:

NAME	ADDRESS	DISTANCE/ DIRECTION	N STATUS	
Kettle Foods Spill*	3150 Kettle Way Beloit, WI 53511	0.5 miles SW	Spill occurred 5/31/08 Spill closed 10/9/08	
Beloit, W15511 Spin closed 10/3/00 Spin closed 10/3/00				

TABLE 3. STATE SPILL SITES

* Potential to Impact the Subject Property

As previously stated, groundwater flow on the subject property varies due to the size of the subject property based on surface topography.

4.1.13 State Other Sites

The State Other Sites is the Wisconsin Department of Natural Resources listing of Emergency Repair Program sites which is a database of non-LUST cleanup sites. The subject property is not listed on the State Other sites. The following State Other sites are listed within one-half mile of the subject property:

TABLE 4. STATE OTHER SITES

NAME	ADDRESS DISTANCE/ DIRECTION		STATUS		
Boettel Rental Property* Colley Road		0.21 miles SW	Closed		
Beloit, WI 53511 ADJACENT PROPERTY NFR letter 2/8/95					
* Potential to Impact the Subject Property					

* Potential to Impact the Subject Property

As previously stated, groundwater flow on the subject property varies due to the size of the subject property based on surface topography.

4.2 ADDITIONAL ENVIRONMENTAL RECORD SOURCES

4.2.1 Wisconsin DNR Information

The mission of the Wisconsin Department of Natural Resources (DNR) is to protect and enhance our natural resources: our air, land, and water; our wildlife, fish and forests and the ecosystems that sustain all life. The DNR is divided into seven main divisions – air and waste, land, forestry, water, customer assistance and external relations, administration and technology, and enforcement and science – to fulfill the mission statement. Free Flow conducted a search via the internet on the Bureau for Remediation and Redevelopment Tracking System (BRRTS) database within the DNR website. On the BRRTS website, the Remediation and Redevelopment (RR) Map was also viewed. This shows the location of 3949 E. Colley Road on the subject property. The Remediation and Redevelopment map can be found as Attachment F. The following information was found for the subject property.

NAME	ADDRESS	DISTANCE/ DIRECTION	STATUS		
3949 E. Colley Road* 3949 E. Colley Road		SUBJECT PROPERTY	LUST Incident		
Beloit, WI 53511 Status: Closed as of 1/31/05					
* Detential to Improce the Cubicat Dranatty					

* Potential to Impact the Subject Property

As previously stated, groundwater flow on the subject property varies due to the size of the subject property based on surface topography.

4.2.2 COMM Information

The Wisconsin Department of Commerce (COMM) provides the following services: the program for petroleum and chemical tanks. The COMM specifically maintains records on underground and aboveground storage tanks in the State of Wisconsin. Free Flow conducted a search via the internet on the COMM database. The following information was found for the subject property.

TABLE 6.	COMM INFORMATION
----------	------------------

NAME	ADDRESS	DISTANCE/ DIRECTION	STATUS	
3949 E. Colley Road*	3949 E. Colley Road Beloit, WI 53511	SUBJECT PROPERTY	UST Contents: Fuel Oil Capacity: 1,000 gallons	
* Potential to Impact the Subject Property				

Potential to Impact the Subject Property

As previously stated, groundwater flow on the subject property varies due to the size of the subject property based on surface topography.

4.3 PHYSICAL SETTING SOURCES

4.3.1 Topographic Map Information

Free Flow obtained a copy of the U.S.G.S. Topographic Map, Shopiere Quadrangle. A copy of the area of the subject property as it appears on the U.S.G.S. map is included in Attachment B.

4.3.2 Soil Conservation Service Soil Maps

Free Flow reviewed the USDA's Soil Survey of Rock County (Soil Survey). Based on information obtained through the Soil Survey, it appears the soil in the vicinity of the subject property has many classifications. More information can be provided upon request.

4.4 HISTORICAL USE INFORMATION ON THE PROPERTY

Review of historical research conducted by Free Flow indicates the property has been agricultural and/or residential since at least 1950. Sections 4.4.1 through 4.4.10 detail the historical information reviewed by Free Flow.

4.4.1 Aerial Photographs

Free Flow reviewed aerial photographs for the area of the subject property which were obtained from the Rock County Engineering Department. The following information was obtained from the aerial photographs:

DATE	INFORMATION				
1950	The subject property appears agricultural. Colley Road is to the south. There is a residential property to the east and another to the north. The remaining adjacent properties are agricultural.				
2000	The subject property as well as the remaining properties appear relatively unchanged from the 1950 aerial photograph.				
2008	The subject property appears relatively unchanged from the 2000 aerial photograph. Gateway Blvd has been constructed surrounding the northwest border of the property. The residential property to the north is no longer there. A light industrial property is now located to the south with another one to the northwest. The remaining surrounding properties appear relatively unchanged from the 2000 aerial photograph.				

TABLE 7. AERIAL PHOTOGRAPH INFORMATION

See Attachment G for a copy of the aerial photographs.

4.4.2 Fire Insurance Maps

Fire insurance maps, such as the Sanborn Fire Insurance Maps, were originally produced by private companies to provide insurance companies with information on the fire risks of buildings. Fire insurance maps also provide valuable information on the past use of the property. Free Flow conducted a search for historic fire insurance maps of the subject property. Sanborn Fire Insurance Maps were not available for the subject property.

4.4.3 Tax Files

Free Flow contacted the City of Beloit Engineering Division for additional information concerning the subject property located in Turtle Township. The Engineering Division gave the following information.

PIN	ADDRESS	SQUARE FOOTAGE	ACREAGE	OWNER	CURRENT ZONING
2285-1000	1301 Gateway Blvd.	245,369	5.6329	Beloit Economic	M-2
	Beloit, WI			Development	General Manufacturing
2285-1005	1351 Gateway Blvd.	284,403	6.5290	Beloit Economic	M-2
	Beloit, WI			Development	General Manufacturing
2285-1010	1405 Gateway Blvd.	346,437	7.9531	Beloit Economic	M-2
	Beloit, WI			Development	General Manufacturing
2285-1015	3200 Apex Drive	134,945	3.0979	Beloit Economic	M-2
	Beloit, WI			Development	General Manufacturing
2285-1020	3220 Apex Drive	124,076	2.8484	Beloit Economic	M-2
	Beloit, WI			Development	General Manufacturing
2285-1025	3240 Apex Drive	292,336	6.7111	Beloit Economic	M-2
	Beloit, WI			Development	General Manufacturing
2285-1030	3330 Apex Drive	165,027	3.7885	Beloit Economic	M-2
	Beloit, WI			Development	General Manufacturing
2285-1035	3350 Apex Drive	171,165	3.9294	Beloit Economic	M-2
	Beloit, WI			Development	General Manufacturing
2285-1040	3370 Apex Drive	169,906	3.9005	Beloit Economic	M-2
	Beloit, WI			Development	General Manufacturing
2285-1045	3400 Venture Drive	184,607	4.2380	Beloit Economic	M-2
	Beloit, WI			Development	General Manufacturing
2285-1050	905 Tubbs Drive	171,143	3.9289	Beloit Economic	M-2
	Beloit, WI			Development	General Manufacturing
2285-1055	3395 Colley Road	138,172	3.1720	Beloit Economic	M-2
	Beloit, WI			Development	General Manufacturing
2285-1060	3355 Colley Road	149,646	3.4354	Beloit Economic	M-2
	Beloit, WI			Development	General Manufacturing
2285-1065	3305 Colley Road	167,919	3.8549	Beloit Economic	M-2
	Beloit, WI			Development	General Manufacturing
2285-1070	3275 Colley Road	223,624	5.1337	Beloit Economic	M-2
	Beloit, WI			Development	General Manufacturing
2285-1075	3215 Colley Road	274,450	6.3005	Beloit Economic	M-2
	Beloit, WI			Development	General Manufacturing
2285-1080	3155 Colley Road	186,672	4.2854	Beloit Economic	M-2
	Beloit, WI			Development	General Manufacturing

TABLE 8. ASSESSOR INFORMATION

4.4.4 Title Information

Ginocchio Enterprises, Inc. of Fox Lake, Illinois, conducted a 60 year deed search report for the subject property. Ownership has not changed for the parcels from the May 2007 title search. The following table illustrates the information received from Ginocchio Enterprises, Inc.

DATE	INSTRUMENT	GRANTOR	GRANTEE
9/13/05	Plat of Subdivision	Beloit Economic Development	Gateway Business Park
1/6/05	Lease	Verizon	City of Beloit
12/9/03	Affidavit of Correction of Restrictions	Beloit Economic Development	
11/12/03	Restrictions	Beloit Economic Development	
8/14/02	Agreement of Option to Purchase	Beloit	Community Development Authority of Beloit/ MLG Developments
8/14/02	Quit Claim Deed	Community Development Authority of Beloit	Beloit Economic Development
8/14/02	Quit Claim Deed	Beloit	Community Development Authority of Beloit
8/14/02	Warranty Deed	Joan Schmidt, Patricia Dalvit, and Jacqueline Jackson	Beloit
12/27/00	Lease	Beloit Economic Development	Beloit
12/27/00	Quit Claim Deed	Community Development Authority	Beloit Economic Development
12/27/00	Quit Claim Deed	Community Development Authority	Beloit
12/27/00	Agreement and Option to Purchase	Beloit Economic Development/ Community Development Authority	MLG Investments 2000, LLC
12/27/00	Warranty Deed	Elizabeth and Lester Wallace	Beloit
10/16/00	Annexation	Beloit	Dougan Farm
10/16/00	Annexation	Beloit	Elizabeth and Lester Wallace
6/18/98	Representative Deed	Ronald Dougan Estate	Joan Schmidt, Patricia Dalvit, and Jacqueline Jackson
11/30/89	Grant of Easement	Lester Wallace	Rock County Electric Co-op
11/7/88	Grant of Easement	Lester Wallace	Wisconsin P & L
10/28/88	Termination of Joint Tenancy	Vera Dougan, deceased	Ronald Dougan
7/10/86	Quit Claim Deed	Ronald and Vera Dougan	Ronald and Vera Dougan
3/27/81	Warranty Deed	Stanley Wallace	Elizabeth and Lester Wallace
4/6/81	Warranty Deed	Harry Wallace, by Trustee and Mabel Wallace	Elizabeth and Lester Wallace
3/26/81	Warranty Deed	Ruth Wallace Doty	Elizabeth and Lester Wallace
4/9/81	Warranty Deed	George Keeney	Elizabeth and Lester Wallace
3/3/66	Land Contract	Hattie Blodgett	Elizabeth and Lester Wallace
12/7/64	Probate	Selvey Blodgett Estate	Hattie Blodgett
8/20/58	Award of Damages	State Highway Department of Wisconsin	Selvey K. Blodgett
11/3/36	Grant of Easement	Ronald Dougan	Rock County Electric Co-op
11/3/36	Grant of Easement	Selvey K. Blodgett	Rock County Electric Co-op
5/9/36	Warranty Deed	Katie and Sylvester Sneid	Ronald Dougan
3/1/19	Warranty Deed	T.D. Woolsey	Selvey K. Blodgett

TABLE 9. TITLE INFORMATION

4.4.5 City Directory Information

City directories typically list properties by occupant/owner, address and phone number. Valuable information may be obtained from a city directory concerning past uses of a property. The subject property has been assigned new street

addresses; therefore, the listings were not found in past city directories. Also, only box numbers were listed on Colley Road in the past city directories so no address listings were found.

4.4.6 Building Department Records

Free Flow contacted the City of Beloit Community Development Office concerning the subject property. The Building Department did not respond by the date of this report. If any information is identified that would affect the outcome of this report, it will be forwarded.

4.4.7 Zoning/Land Use Records

Free Flow contacted the City of Beloit Engineering Office to obtain current zoning on the subject property. The parcels on the subject property are zoned M2 – General Manufacturing District. No other information was provided concerning the subject property.

4.4.8 Fire Department Records

Free Flow contacted the City of Beloit Fire Department concerning the subject property. The Fire Department did not respond by the date of this report. If any information becomes available that would affect the outcome of this report, it will be forwarded.

4.4.9 Health Department Records

Free Flow contacted the Rock County Health Department concerning any records for the subject property. The Health Department did not have any information regarding the subject property.

4.5 HISTORICAL USE INFORMATION ON ADJOINING PROPERTIES

Free Flow reviewed historic aerial photographs of the subject property and adjoining properties. The neighboring properties consist of commercial/light industrial properties, agricultural properties and residential properties.

5.0 SITE RECONNAISSANCE

5.1 METHODOLOGY AND LIMITING CONDITIONS

The site reconnaissance included an inspection of the facility on April 18, 2012 by Angela P. Jevremovic of Free Flow. This inspection included the inspection of all site boundaries. This environmental assessment has been conducted and prepared in accordance with customary methods and practices in the field of environmental science and engineering. Free Flow used professional judgment in presenting information and formulating recommendations. Nevertheless, environmental assessments are inherently limited in the sense that information obtained is based on limited research and site investigation.

5.2 GENERAL SITE SETTING

5.2.1 Current Property Use

The subject property is currently being used as farmland.

5.2.2 Past Property Use

Past property uses are detailed in Section 4.4.

5.2.3 Current Uses of Adjoining Properties

Adjoining property uses are detailed in Section 2.5.

5.2.4 Past Uses of Adjoining Properties

Past adjoining property uses as identified visually and through historic research and interviews include commercial/light industrial properties, agricultural properties and residential properties. These property uses are not likely to impact the subject property.

5.2.5 Current or Past Uses in the Surrounding Area

Free Flow observed the surrounding area for potential impacts to the subject property. No potential impacts were observed.

5.2.6 Geologic, Hydrogeologic, Hydrologic, and Topographic conditions

For the purposes of this report, Free Flow reviewed the U.S.D.A. Soil Survey of Rock County (Soil Survey) for additional information concerning geology of the subject property. Information obtained from the Soil Survey is discussed in Section 4.3.2.

General topography of the subject property is rolling.

5.2.7 General Description of Structures

No structures were observed on the subject property.

5.2.8 Potable Water Supply

Currently, access to public potable water is available for the subject property from the City of Beloit. Lines would need to be constructed from Gateway Blvd.

5.2.9 Sewage Disposal System

Currently, access to a public sewage system is available for the subject property from the City of Beloit. Lines would need to be constructed from Gateway Blvd.

5.3 INTERIOR/EXTERIOR OBSERVATIONS

5.3.1 Hazardous Substances in Connection with Identified Uses

Hazardous wastes and materials refer to a wide variety of substances that have the potential to endanger human health or the environment if they are not properly handled. Improper management of these substances can lead to contamination of surface water, soil, or groundwater. No hazardous substances were observed on the subject property.

5.3.2 Storage Tanks

No evidence of USTs or ASTs was noted on the subject property.

5.3.3 Odors

No strong, pungent or noxious odors were noted during Free Flow's site inspection.

5.3.4 Pools of Liquid

No standing surface water was noted on the property during Free Flow's site inspection.

5.3.5 Drums

For the purposes of this report, drums refer to hazardous substance or petroleum product containers from 5 gallons in size to 55 gallons in size. No drums of hazardous substances or petroleum products were noted on the subject property.

5.3.6 Hazardous Substance and Petroleum Products Containers

No hazardous substances or petroleum product containers were observed on the subject property.

5.3.7 Unidentified Substance Containers

No unidentified substance containers were observed on the subject property.

5.3.8 Polychlorinated Biphenyls (PCBs)

The Toxic Substance Control Act (TSCA), passed in 1976, regulates chemicals that may cause adverse health effects or may negatively impact the environment. PCBs, a suspected carcinogen, are regulated under this law. PCB containing oil was manufactured in the United States between 1929 and 1976. Because of their stability and high heat resistance, PCBs were used as nonflammable cooling oils in electrical transformers, hydraulic equipment, capacitors, and other electrical equipment. Two pad mounted transformers were observed on the southwest corner of the subject property. No transformers or other PCB containing equipment prior to 1976 was observed on the subject property.

5.4 INTERIOR OBSERVATIONS

5.4.1 Heating/Cooling Not Applicable.

5.4.2 Stains or Corrosion

Not Applicable.

5.4.3 Drains and Sumps

Not Applicable.

5.5 EXTERIOR OBSERVATIONS

5.5.1 Pits, Ponds, or Lagoons

No pits, ponds or lagoons were noted on the subject property.

5.5.2 Stained Soil or Pavement

No stained soil or pavement was noted on the subject property.

5.5.3 Stressed Vegetation

No areas of stressed vegetation (from something other than insufficient water) were noted on the subject property.

5.5.4 Solid Waste

At the time of Free Flow's inspection, no solid waste was being generated from the subject property. One pile of refuse including tires was noted on the subject property.

5.5.5 Waste Water

No wastewater is discharged from the subject property.

5.5.6 Wells

No wells were noted on the subject property during the site inspection.

5.5.7 Septic Systems

No septic system was noted on the subject property during the site inspection.

6.0 INTERVIEWS WITH OWNERS AND OCCUPANTS

6.1 INTERVIEW WITH OWNER

Free Flow contacted Andrew Janke, a representative of the owner, about the subject property. Mr. Janke was not aware of any environmental issues that would affect the subject property.

6.2 INTERVIEW WITH KEY SITE MANAGER

Not Applicable.

6.3 INTERVIEW WITH OCCUPANTS

Not Applicable

6.4 INTERVIEWS WITH LOCAL GOVERNMENT OFFICIALS

6.4.1 Local Fire Department

Free Flow requested information concerning the subject property from the City of Beloit Fire Department. The information provided by the Fire Department can be found in Section 4.4.8.

6.4.2 Local Health Department

Free Flow requested information concerning the subject property from the Rock County Health Department. The information provided by the Health Department can be found in Section 4.4.9.

6.4.3 Local Environmental Agency

Free Flow requested information concerning the subject property from the Wisconsin Department of Natural Resources. The information provided by the WDNR can be found in Section 4.2.1.

6.5 INTERVIEWS WITH OTHERS

Free Flow did not interview any additional people concerning the subject property.

7.0 SUMMARY OF FINDINGS

- The subject property is currently owned by Beloit Economic Development Corp. The subject property is currently being used as agricultural.
- All historical information reviewed by Free Flow indicates the property has been used as farmland since at least 1950. Prior to its use as farmland, it is most likely the property was vacant and undeveloped.
- The property consists of approximately 79 acres. The property is zoned M2 General Manufacturing District.
- No public water is provided to the site at this time. No sewer service is provided to the site at this time. However, both are available.
- The subject property is not listed on NPL, CERCLIS, NFRAP, CORRACTS, RCRA TSDs, RCRA generators, ERNS, SWL, LUSTs, USTs, NLR, State Other and State Spill sites in the FirstSearch database.
- The subject property is listed as an UST/AST and LUST site on the COMM and BRRTS databases.
- 2 UST, no RCRA generator, and no ERNS sites are located within one-quarter mile of the subject property.
- No LUST, no RCRA TSD, no NLR, 1 State Spill, 1 State Other and no SWL sites are located within one-half mile of the subject property.
- No NPL, no CERCLIS, no CERCLIS-NFRAP, and no CORRACTS sites are located within one mile of the subject property.
- The nearest waterway to the subject property is an unnamed tributary located north of the subject property.

8.0 OPINION

Recognized Environmental Conditions are defined by ASTM as follows:

The presence or likely presence of any hazardous substances or petroleum products under conditions that indicate an existing release, a past release, or a material threat of a release of any hazardous substances or petroleum products into structures on the property or into the ground, groundwater, or surface water of the property. The term includes hazardous substances or petroleum products even under conditions in compliance with laws. The term is not intended to include de minimis conditions that generally do not present a material risk of harm to public health or the environment and that generally would not be the subject of an enforcement action if brought to the attention of appropriate government agencies. Historic recognized environmental conditions are defined by ASTM as follows: an environmental condition which in the past would have been considered a recognized environmental condition currently. A past release of any hazardous substance or petroleum product that occurred in connection with the property and has been remediated, with such remediation accepted by the responsible regulatory agency (as evidenced by the issuance of a no further action letter or equivalent) would be considered a historical recognized environmental condition.

The following recognized environmental conditions, historic recognized environmental conditions, and de minimis conditions were noted on the property:

Recognized Environmental Conditions: None

Historic Recognized Environmental Conditions:

• The subject property is listed as an UST/AST and LUST site.

When reviewing the BRRTS and COMM databases, the subject property was listed as a Leaking Underground Storage Tank (LUST) and an Underground Storage Tank (UST) site. This was also verified in the FirstSearch report. The site had one 1,000 gallon fuel oil underground storage tank which was removed on June 18, 2004. During the removal, the tank was found to have leaked and became a LUST site. Clean up was performed at the site and according to the BRRTS database, the LUST incident was considered closed as of 1/31/05 under NR708.09. The address listed for the UST and LUST site is 3949 Colley Road. The subject property and surrounding area was re-parceled in the mid 2000's. Formerly, the address of 3949 Colley Road was on a portion of the subject property. Looking at an aerial map, it appears that the driveway to the former residence at 3949 Colley Road is on the property while the actual home and yard (the most likely location of the tank) were located north of the subject property. Based on the COMM and DNR documentation as well as an aerial map, it appears that this issue has not impacted the soil and/or groundwater on the subject property.

De Minimis Conditions: None

9.0 CONCLUSIONS

We have performed a Phase I Environmental Site Assessment in conformance with the scope and limitations of ASTM Practice E1527 of AGRICULTURAL PROPERTY, AREA 2 OF THE GATEWAY BUSINESS PARK, BELOIT, WISCONSIN 53511. Any exceptions to, or deletions from, this practice are described in Section 10 of this report. No recognized environmental conditions were noted with respect to the property.

10.0 DEVIATIONS

Free Flow did not deviate from ASTM Practice E1527 in preparation of this report.

11.0 ENVIRONMENTAL PROFESSIONAL STATEMENTS

We declare that, to the best of our professional knowledge and belief, we meet the definition of Environmental Professional as defined in Section 312.10 of 40 CFR 312.

We have the specific qualifications based on education, training, and experience to assess a property of the nature, history, and setting of the subject property. We have developed and performed the all appropriate inquiries in conformance with the standards and practices set forth in 40 CFR Part 312.

12.0 ADDITIONAL SERVICES

No additional services were performed under this contract.

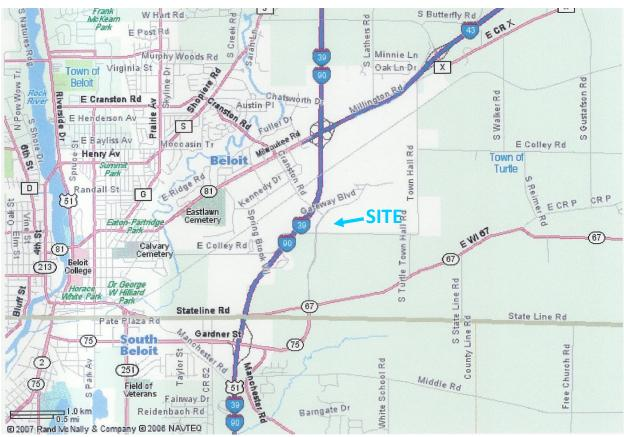
13.0 REFERENCES

1. Persons Interviewed or Contacted:

NAME/TITLE	AGENCY	TELEPHONE NUMBER	DATE CONTACTED
Andrew Janke	City of Beloit	FAX (608) 364-6756	4/6/12
Tim Banwell	Rock County Health Department	(608) 757-5441 Email: <u>banwell@co.rock.wi.us</u>	4/6/12
Gary Schenck	City of Beloit Fire Department	(608) 364-2900 Email: schenckg@ci.beloit.wi.us	4/6/12
Gail	City of Beloit Community Development	FAX (608) 364-6609	4/6/12
Harry Mathos	City of Beloit Public Works	(608) 364-2888 Email: <u>mathosh@ci.beloit.wi.us</u>	4/6/12
NA	City of Beloit	www.cityofbeloitwi.mygisonline.com	4/6/12
Eric Scott	Dept. of Commerce Region Chief for Rock County area	(608) 266-8516	5/10/11

- 2. Deed Search Report Ginocchio Enterprises, Inc., Fox Lake, IL, May 7, 2007
- 3. Report on the Subject Property FirstSearch Technology Corporation, April 6, 2012
- 4. Polk City Directories various years City of Beloit Library, Beloit, WI, April 18, 2012
- 5. Aerial photographs various years City of Beloit Engineering Department, Beloit, WI, April 6, 2012
- 6. Current Plat Map City of Beloit Engineering Department, Beloit, WI, April 6, 2012

- 7. Underground Storage Tank Database Department of Commerce for Wisconsin, <u>www.dsps.wi.gov</u>, April 6, 2012
- 8. BRRTS on the Web Wisconsin Department of Natural Resources website for soil or groundwater contamination, April 6, 2012
- 9. Site Location Map <u>www.RandMcNally.com</u> via internet, April 6, 2012
- 10. USDA Soil Conservation Service Soil Survey of Rock County, 1978
- 11. United States Geological Survey Quad: Shopiere, Wisconsin, via internet at <u>http://topomaps.usgs.gov</u>, April 6, 2012
- 12. ASTM Standards on Environmental Site Assessments, E1527-05 and E1528-06
- 13. Environmental Assessment Association (EAA) Basic Guides for Environmental Inspection, 1992
- 14. Specialty Technical Publishing (STP) Site Auditing: Environmental Assessment of Property, 1991 and updates



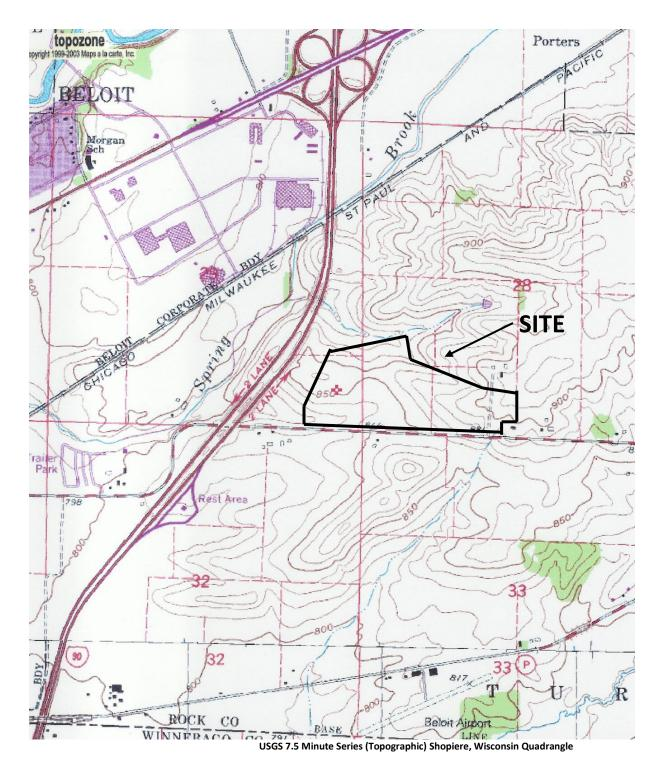
www.Randmcnally.com

Attachment A: SITE LOCATION MAP

Agricultural Property Area 2 of the Gateway Business Park Beloit, Wisconsin



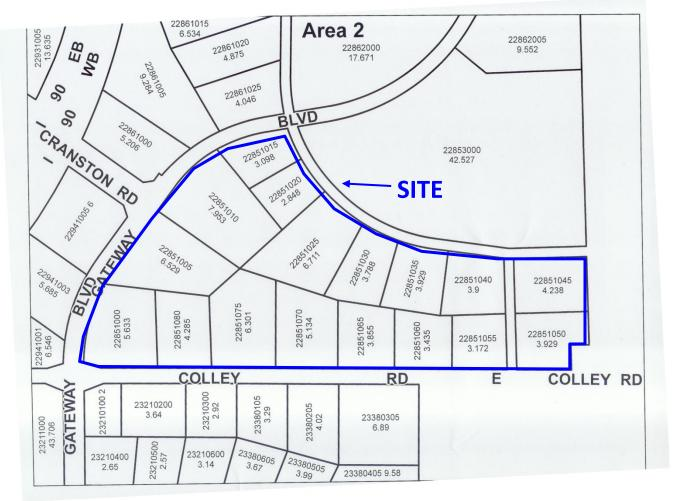
Free Flow Technologies, Ltd.



Attachment B: USGS TOPOGRAPHIC MAP

Agricultural Property Area 2 of the Gateway Business Park Beloit, Wisconsin

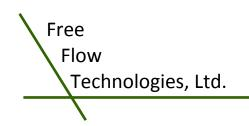
Free Flow Technologies, Ltd.



Plat Map

Attachment C: SITE PLAN/PLAT MAP

Agricultural Property Area 2 of the Gateway Business Park Beloit, Wisconsin





Attachment D:

Photograph Documentation & Site Inspection Checklist

eather Conditions: urrent Owners Name: urrent Owners Address: urrent Owners City, State and Zip: urrent Owners Telephone:	Sunny, 60 degrees F Beloit Economic Development Corp. 500 Public Avenue Beloit, WI 53511
urrent Owners Address: urrent Owners City, State and Zip:	500 Public Avenue
urrent Owners City, State and Zip:	
	Beloit, WI 53511
Irrent Owners Telephone:	
·	c/o Andrew Janke @ (608) 364-6748
te Location Information	
te Name:	Gateway Area 2
e Address:	1301, 1351, 1405 Gateway Blvd. 3200, 3220, 3240, 3330, 3350, 3370 Apex Drive 3400 Venture Drive 905 Tubbs Drive 3155, 3215, 3275, 3305, 3355, 3395 Colley Road
e City, State, and Zip:	Beloit, WI 53511
e Telephone:	NA
te County:	Rock County
e Past Operations:	Agricultural
e Current Operations:	Agricultural and vacant land
eneral Site Data	
errain:	Rolling
creage:	Approximately 79 acres
ea of Buildings/Pavement:	NA
cation of Buildings/Structures:	NA
ea of Surface Water/Wet Lands:	Retention pond located on southwestern portion of property.
oundwater Depth/Direction of Flow:	Varies due to the size of the property.
cility/Site Information:	
ilities - Water:	City of Beloit
	neral Site Data rrain: reage: ea of Buildings/Pavement: cation of Buildings/Structures: ea of Surface Water/Wet Lands: pundwater Depth/Direction of Flow: cility/Site Information:

	Question	Observation
21	Utilities - Sewer:	City of Beloit
22	Utilities - Power:	Alliant Energy
23	Utilities - Natural Gas/Propane:	Alliant Energy
24	Location of electrical transformers or other electrical equipment containing PCBs:	
	Pad mounted transformer on SW corner.	
25	Discharges/drainage (stormwater runoff, sanitary/storm sewers, floor drains, wastewater disposal, septic systems):	
	Storm drain in northwest corner of property.	Storm drains near southwest corner of the property.
26	Lagoons, pits, surface impoundments:	None observed
27	Cisterns, dry wells:	None observed
28	Monitoring wells, boreholes, water wells:	None observed
29	Drums or storage tanks (USTs/ASTs), pipes, sumps:	None observed
30	Environmental Permits, Licenses or Regulations (RCRA, NPDES, Discharges, USTs, ASTs, Air Emissions, Waste Manifests, Other):	None observed

	Question	Observation
	Waste Management	
31	Solid Waste (open dumping, landfills, dumpsters):	Roadside debris was observed.
20		Nexa abaariad
32	Air Emissions:	None observed.
<u> </u>	Interior Housekeeping	
33	Work Areas:	NA
34	Materials and Supplies:	NA
35	Waste Storage:	NA
36	Drains:	NA
<u> </u>	Exterior Housekeeping	
37	Work Areas/General Areas: Image: Constraint of the second secon	Southern portion of property - Farmland.
	Berm area.	Eastern portion of property - Farmland.

	Question	Observation
38	Waste Storage/Disposal:	NA
39	Loading Areas:	NA
40	Soil Conditions (discoloration, mounding, erosion, disturbed):	Good condition.
41	Landscaping and Vegetation:	Good condition.
42	Presence of Animal Life:	Yes.
43	Unusual or Noxious Odors:	None observed.
44	Dust/Smoke:	None observed.
45	Noise Pollution:	Traffic noise from I-90, Cranston Road, and Gateway Blvd.
46	Other:	NA
	Historical Events	
47	Any evidence of fires, explosions, leaks, releases, etc	None observed.
	Sensitive Receptors within 1,000 feet	
48	Wells/Drinking Water Supplies:	None observed.
49	Residences:	A residence was observed directly east of the property.
50	Waterways/Wetlands:	None observed.



	Question	Observation
54	West:	
	Colley Road; beyond which Morse Group.	
	Building Exterior Photos	
55	North Side:	NA
56	East Side:	NA
57	South Side:	NA
58	West Side:	NA
	Property Line Photos	
59	North: Northwestern border.	Northeastern border.



	Question	Observation		
64	3b. Is any adjoining property used as a gasoline station, motor repair facility, commercial printing facility, dry cleaners, photo developing laboratory, junkyard or landfill, or as a waste treatment, storage, disposal, processing, or recycling facility (if applicable, identify which)?	YES	⊡ NO	□ NA
65	4a. Did you observe evidence or do you have any prior knowledge that the property has been used as a gasoline station, motor repair facility, commercial printing facility, dry cleaners, photo developing laboratory, junkyard or landfill, or as a waste treatment, storage, disposal, processing, or recycling facility (if applicable, identify which)?	YES	⊡ NO	□ NA
66	4b. Did you observe evidence or do you have any prior knowledge that any adjoining property has been used as a gasoline station, motor repair facility, commercial printing facility, dry cleaners, photo developing laboratory, junkyard or landfill, or as a waste treatment, storage, disposal, processing, or recycling facility (if applicable, identify which)?	YES	⊡ NO	NA
67	5a. Are there currently any damaged or discarded automotive or industrial batteries, pesticides, paints, or other chemicals in individual containers of >5 gal (19 L) in volume or 50 gal (190 L) in the aggregate, stored on or used at the property or at the facility?	YES	⊡ NO	□ NA
68	5b. Did you observe evidence or do you have any prior knowledge that there have been previously any damaged or discarded automotive or industrial batteries, or pesticides, paints, or other chemicals in individual containers of >5 gal (19 L) in volume or 50 gal (190 L) in the aggregate, stored on or used at the property or at the facility?	YES	⊡ NO	NA
69	6a. Are there currently any industrial drums (typically 55 gal (208 L)) or sacks of chemicals located on the property or at the facility?	YES	✓ NO	NA
70	6b. Did you observe evidence or do you have any prior knowledge that there have been previously any industrial drums (typically 55 gal (208 L)) or sacks of chemicals located on the property or at the facility?	YES	⊡ NO	NA
71	7a. Did you observe evidence or do you have any prior knowledge that fill dirt has been brought onto the property that originated from a contaminated site?	YES	✓ NO	NA
72	7b. Did you observe evidence or do you have any prior knowledge that fill dirt has been brought onto the property that is of an unknown origin?	YES	✓ NO	NA
73	8a. Are there currently any pits, ponds, or lagoons located on the property in connection with waste treatment or waste disposal?	YES	✓ NO	□ NA
74	8b. Did you observe evidence or do you have any prior knowledge that there have been previously, any pits, ponds, or lagoons located on the property in connection with waste treatment or waste disposal?	YES	⊡ NO	□ NA
75	9a. Is there currently any stained soil on the property?	YES	✓ NO	NA
76	9b. Did you observe evidence or do you have any prior knowledge that there has been previously, any stained soil on the property?	YES	✓ NO	□ NA
77	10a. Are there currently any registered or unregistered storage tanks (above or underground) located on the property?	YES	✓ NO	NA

Assessment Report Gateway - Area 2 4/18/2012

	Question	Observation		
78	10b. Did you observe evidence or do you have any prior knowledge that there have been previously, any registered or unregistered storage tanks (above or underground) located on the property?	YES	NO	NA
79	11a. Are there currently any vent pipes, fill pipes, or access ways indicating a fill pipe protruding from the ground on the property or adjacent to any structure located on the property?	YES	NO	NA
80	11b. Did you observe evidence or do you have any prior knowledge that there have been previously, any vent pipes, fill pipes, or access ways indicating a fill pipe protruding from the ground on the property or adjacent to any structure located on the property?	YES	✓ NO	□ NA
81	12a. Is there currently evidence of leaks, spills, or staining by substances other than water, or foul odors, associated with any flooring, drains, walls, ceilings, or exposed grounds on the property?	YES	✓ NO	NA
82	12b. Did you observe evidence or do you have any prior knowledge that there have been previously any leaks, spills, or staining by substances other than water or foul odors associated with any flooring, drains, walls, ceilings, or exposed grounds on the property?	YES	NO	□ NA
83	13a. If the property is served by a private well or non-public water system, is there evidence or do you have prior knowledge that contaminants have been identified in the well or system that exceed guidelines applicable to the water system?	YES	NO	✓ NA
84	13b. If the property is served by a private well or non-public water system, is there evidence or do you have prior knowledge that the well has been designated as contaminated by any government environmental/health agency?	YES	NO	✓ NA
85	14. Does the owner or occupant of the property have any knowledge of environmental liens or governmental notification relating to past or recurrent violations of environmental laws with respect to the property or any facility located on the property?	YES	NO NO	NA
86	15a. Has the owner or occupant of the property been informed of the past existence of hazardous substances or petroleum products with respect to the property or any facility located on the property?	YES	NO	NA
87	15b. Has the owner or occupant of the property been informed of the current existence of hazardous substances or petroleum products with respect to the property or any facility located on the property?	YES	NO	NA
88	15c. Has the owner or occupant of the property been informed of the past existence of environmental violations with respect to the property or any facility located on the property?	YES	NO	NA
89	15d. Has the owner or occupant of the property been informed of the current existence of environmental violations with respect to the property or any facility located on the property?	YES	✓ NO	NA

Assessment Report Gateway - Area 2 4/18/2012

	Question	Observation		
90	16. Does the owner or occupant of the property have any knowledge of any environmental site assessment of the property or facility that indicated the presence of hazardous substances or petroleum products on, or contamination of, the property or recommended further assessment of the property?	YES	✓ NO	□ NA
91	17. Does the owner or occupant of the property know of any past, threatened, or pending lawsuits or administrative proceedings concerning a release or threatened release of any hazardous substance or petroleum products involving the property by any owner or occupant of the property?	YES	✓ NO	NA
92	18a. Does the property discharge waste water (not including sanitary waste or storm water) onto or adjacent to the property and/or into a storm water system?	YES	✓ NO	NA
93	18b. Does the property discharge waste water (not including sanitary waste or storm water), onto or adjacent to the property and/or into a sanitary sewer system?	YES	✓ NO	NA
94	19. Did you observe evidence or do you have any prior knowledge that any hazardous substances or petroleum products, unidentified waste materials, tires, automotive or industrial batteries, or any other waste materials have been dumped above grade, buried and/or burned on the property?	☐ YES	✓ NO	NA
95	20. Is there a transformer, capacitor, or any hydraulic equipment for which there are any records indicating the presence of PCBs?	YES	✓ NO	NA
96	21. Do any of the following Federal government record systems list below:	the property or any pr	operty within the sea	rch distance noted
97	21a. National Priorities List - within 1.0 mile (1.6 km)?	YES	✓ NO	NA
98	21b. CERCLIS List - within 0.5 miles (0.8 km)?	YES	✓ NO	NA
99	21c. CERCLIS NFRAP site list - property and adjoining properties?	YES	✓ NO	NA
100	21d. RCRA CORRACTS Facilities - within 1.0 miles 91.6 km)?	YES	✓ NO	NA
101	21e. RCRA non-CORRACTS TSD Facilities - within 0.5 miles (0.8 km)?	YES	✓ NO	NA
102	21f. RCRA Generators List - property and adjoining properties?	YES	✓ NO	
103	21g. ERNS list - property only?	YES	✓ NO	NA
104	22. Do any of the following state record systems list the property or	any property within th	e circumference of th	e area noted below:
105	22a. State-Equivalent NPL - within 1.0 miles (1.6 km)?	YES	✓ NO	NA
106	22b. State-Equivalent CERCLIS - within 0.5 miles (0.8 km)?	YES	✓ NO	NA
107	22c. State landfill and/or solid waste disposal sites list - within 0.5 miles (0.8 km)?	YES	✓ NO	NA
108	22d. Leaking Underground Storage Tank (LUST) List - within 0.5 miles (0.8 km)?	✓ YES	NO	NA
109	22e. Registered Underground Storage Tank List - property and adjoining properties?	✓ YES	NO	NA
110	23. Site Inspection Completed By:	Angela Jevremovic		
111	24. Preparer's relationship to the site?	Contractor		
112	25. Preparer's relationship to user?	Consultant/Contrac	tor	
113	26. User's relationship to site?	Owner		

Galeway Flopelly TVPA 🔶				Name: Address;	Si The	Andrew Council	Beloit Economic De Ndruw M 100 State Street	velopment (N	Owner: <i>Great</i> Beloit Economic <u>Development しか PUIXT</u> NU Name: And たいん Tank i Address: 100 State Street
	-			Phone:	þ	Beloit. WI 535 08 - 310 4 -	Beloit. WI 53511 18-3104-67	48	
Question		Owner		Occupan	Occupants (if applicable)	cable)	Observed During Site Visit	ring Site Visit	If yes, provide description
1a. Is the property used for an industrial use?	Yes	J	Unk	Yes	No	Cnk	Yes	No	
	(es)	No	Unk	Yes	No	Unk	Yes	No	
2a. Did you observe evidence or do you have any prior knowledge that the <i>property</i> has been used for an industrial use in the past?	Yes	(P)	Cnk	Yes	οN	Unk	Yes	N	
2b. Did you observe evidence or do you have any prior knowledge that any adjoining property has been used for an industrial use in the past?	Yes	(°2)	Cnk	Yes	N	Cink	Yes	Q	
3a. Is the property used as a gasoline station, motor repair facility, commercial printing facility, dry cleaners, photo developing laboratory, junkyard or landfill, or as a waste treatment, storage, disposal, processing, or recycling facility (if applicable, identify which)?	Yes	ON	Cuk	Yes	о ₂	лик	Yes	ON N	
3b. Is any adjoining property used as a gasoline station, motor repair facility, commercial printing facility, dry cleaners, photo developing laboratory, junkyard or landfill, or as a waste treatment, storage, disposal, processing, or recycling facility (if applicable, identify which)?	Yes	(ON)	C C	Yes	°N N	ж С	Yes	No	
4a. Did you observe evidence or do you have any prior knowledge that the property has been used as a gasoline station, motor repair facility, commercial printing facility, dry cleaners, photo developing laboratory, junktyard or landfill, or as a waste treatment, storage, disposal, processing, or recycling facility (if applicable, identify which)?	Yes	2	лик С	Yes	° N	Cuk	Yes	2	

TRANSACTION SCREEN QUESTIONNAIRE

.

Free Flow Technologies, Ltc 9918 N. Alpine Road Machesney Park, IL 61115

Phone: 815/636-016 Fax: 815/636-0560 Page 1 of 6

If yes, provide description											
ing Site Visit	°2	No	0Z	No	oN	N	N	N	Q	No	oN
Observed During Site Visit	Yes	Yes	Yes	Yes	Yes	Yes	Yes	Yes	Yes	Yes	Yes
cable)	Unk	Unk	Unk	Unk	Unk	Unk	Unk	Unk	AnU U	Unk	Lnk C
Occupants (if applicable)	No	No	°N N	N	No	Ŷ	No	No	٩	No	°.
Occupan	Yes	Yes	Yes	Yes	Yes	Yes	Yes	Yes	Yes	Yes	Yes
	лк С	ж	лак С	Unk	Unk	ЧЧ	Ľ	N ⁿ k	ЧЧ	Unk	Unk
Owner	ON	ON	(PZ)	ON	() 2	I	ŶZ.	(PZ)	(P)	(NQ)	Z
	Yes	Yes	Yes	Yes	Yes	Yes	Yes	Yes	Yes	Yes	Yes
Question	4b. Did you observe evidence or do you have any prior knowledge that any adjoining property has been used as a gasoline station, motor repair facility, commercial printing facility, dry cleaners, photo developing laboratory, junkyard or landfill, or as a waste treatment, storage, disposal, processing, or recvcling facility (ff applicable, identify which)?	5a. Are there currently any damaged or discarded automotive or industrial batteries, pesticides, paints, or other chemicals in individual containers of >5 gal (19 L) in volume or 50 gal (190 L) in the aggregate, stored on or used at the <i>property</i> or at the facility?	5b. Did you observe evidence or do you have any prior knowledge that there have been previously any damaged or discarded automotive or industrial batteries, or pesticides, paints, or other chemicals in individual containers of >5 gal (19 L) in volume or 50 gal (190 L) in the aggregate, stored on or used at the property or at the facility?	6a. Are there currently any industrial drums (typically 55 gal (208 L)) or sacks of chemicals located on the property or at the facility?	6b. Did you observe evidence or do you have any prior knowledge that there have been previously any industrial drums (typically 55 gal (208 L)) or sacks of chemicals located on the property or at the facility?	7a. Did you observe evidence or do you have any prior knowledge that <i>fill dirt</i> has been brought onto the property that onioinated from a contaminated site?	7b. Did you observe evidence or do you have any prior knowledge that <i>fill dirt</i> has been brought onto the property that is of an unknown origin?	8a. Are there currently any <i>pits, ponds,</i> or <i>lagoons</i> located on the <i>property</i> in connection with waste treatment or waste disposal?	8b. Did you observe evidence or do you have any prior knowledge that there have been previously, any pits, ponds, or lagoons located on the property in connection with waste treatment or waste disposal?	9a. Is there currently any stained soil on the property?	9b. Did you observe evidence or do you have any prior knowledge that there has been previously, any stained soil on the property?

Free Flow Technologies, Ltd. 9918 N. Alpine Road Machesney Park, IL 61115

Phone: 815/636-0166 Fax: 815/636-0560 Page 2 of 6

If yes, provide description							-		
Observed During Site Visit	N	No	No	QN	No	N	QN	ON N	
Observed Du	Yes	Yes	Yes	Yes	Yes	Yes	Yes	Yes]
cable)	Unk	Unk	Unk	Unk	Unk	ляк С	лак С	Curk	лк С
Occupants (if applicable)	No	No	٩ ٩	8	No.	N N	N N	°N N	No
Occupan	Yes	Yes	Yes	Yes	Yes	Yes	Yes	Yes	Yes
-	Unk	ЧЧК	Ччк С	Umk	Unk	Unk	nnk	Unk	Unk
Owner	() Z	ON	(N)	ON	() Z	(P)	(PZ)	(PZ)	ON
	Yes	Yes	Yes	Yes	Yes	Yes	Yes	Yes	Yes
Question	10a. Are there currently any registered or unregistered storage tanks (above or underground) located on the property?	10b. Did you observe evidence or do you have any prior knowledge that there have been previously, any registered or unregistered storage tanks (above or underground) located on the <i>property?</i>	11a. Are there currently any vent pipes, fill pipes, or access ways indicating a fill pipe protruding from the ground on the <i>property</i> or adjacent to any structure located on the <i>property</i> ?	11b. Did you observe evidence or do you have any prior knowledge that there have been previously, any vent pipes, fill pipes, or access ways indicating a fill pipe protruding from the ground on the <i>property</i> or adjacent to any structure located on the <i>property</i> ?	12a. Is there currently evidence of leaks, spills, or staining by substances other than water, or foul odors, associated with any flooring, drains, walls, ceilings, or exposed arounds on the property?	12b. Did you observe evidence or do you have any prior knowledge that there have been previously any leaks, spills, or staining by substances other than water or foul odors associated with any flooring, drains, walls, ceilings, or exposed grounds on the property?	13a. If the property is served by a private well or non- public water system, is there evidence or do you have prior knowledge that contaminants have been identified in the well or system that exceed guidelines applicable to the water system?	13b. If the property is served by a private well or non- public water system, is there evidence or do you have prior knowledge that the well has been designated as contaminated by any government environmental/health agency?	14. Does the owner or occupant of the property have any knowledge of environmental liens or governmental notification relating to past or recurrent violations of environmental laws with respect to the property or

Phone: 815/636-0166 Fax: 815/636-0560 Page 3 of 6

Free Flow Technologies, Ltd. 9918 N. Alpine Road Machesney Park, IL 61115

Question Los tha surrar a nacional of the accorded brown	Owner		Occupant	Occupants (if applicable)	able)	Observed During Site Visit	ng Site Visit
Has the <i>owner</i> or occupant or the property been informed of the past existence of <i>hazardous</i> <i>substances</i> or <i>petroleum products</i> with respect to the <i>property</i> or any facility located on the <i>property?</i>	(a)	ХчЛ	Yes	No	Сnk		
Has the owner or occupant of the property been informed of the current existence of <i>hazardous</i> substances or petroleum products with respect to the property or any facility located on the property?	ON	Unk	Yes	N	Unk	l	
Yes	ON	Unk	Yes	No	Unk		
Yes	ON	Unk	Yes	No	ЧпК		
Yes	oz	Unk	Yes	0 N	Curk	[
Yes	OZ	Unk	Yes	Ŷ	Unk		
Yes	(N)	Unk	Yes	No	Чи П	Yes	No
Yes	ON	Unk	Yes	°N N	Cuk	Yes	No
≺es	ON	Curk	Yes	Ŷ	Unk	Yes	ov

Free Flow Technologies, Ltd. 9918 N. Alpine Road Machesney Park, IL 61115

Phone: 815/636-0166 Fax: 815/636-0560 Page 4 of 6

is there a transformer, capacitor, or any hydraulic	Owner	Occupa	Occupants (if applicable)	Observed Du	Observed During Site Visit	If yes, provide description
equipment for which there are any records indicating the presence of PCBs?		Unk Yes	No		N	
SIGNATURES:						
Unk = "unknown" or "no response"	Owner		Occupant	Site	Site Visit	
	Governi	nent Records/Historical Sou (See guide, Section 10)	Government Records/Historical Sources Inquiry (See guide, Section 10)	luiry		
Do any of the following Federal government record systems list the property or any property within the search distance noted below Netronal Dependence List within 4.0 maile (4.6 Km/s)	ist the property or any p	roperty within the s	search distance note	d below:	Voc 1 (No	
CERCLIS List - within 0.5 mile (0.8 Km)?					\downarrow	
CERCLIS NFRAP site list – property and adjoining properties?	erties?				М	
RCRA CORRACTS Facilities - within 1.0 mile (1.6 Km)?	2 10 0 1/m/0					
PCBA concertor list accords 130 Facilities - Within U.3 IIIIIE (U.6 Nit) ((ULO NIL):				╀	
ERNS list – property only	10				Yes (No	
Do any of the following state record systems list the property or any property within the circumference of the area noted below:	or any property within	the circumference	of the area noted be	low:) (
State-Equivalent NPL – within 1.0 mile (1.6 Km)?					Yes (No	
State-Equivalent CERCLIS – within 0.5 mile (0.8 Km)?					ľ	
State landfill and/or solid waste disposal sites list – within 0.5 mile (0.8 Km)?	in 0.5 mile (0.8 Km)?					
Leaking Underground Storage Tank (LUST) List - within 0.5 mile (0.8 Km)?	1 0.5 mile (0.8 Km)?				Yes No	
Registered Underground Storage Tank List – property and adjoining properties?	and adjoining properties	2			Yes No	
23. Based upon a review of <i>fire insurance maps</i> or consultation with the local fire department serving the <i>property</i> , all as specified in the guide, are any buildings or other improvements on the <i>property</i> or on an <i>adjoining property</i> identified as having been used for an industrial use or uses likely to lead to contamination of the <i>property</i> ?	vith the local fire depart adjoining property identi	ment serving the <i>p</i> ified as having bee	operty, all as specifing the structure of the structure o	ied in the guide, tal use or uses	Yes	(NA)
The preparer of the transaction screen questionnaire must complete and sign the following statement. (For definition of "preparer" and "User," see 5.3 or 3.3.25).	must complete and	sign the followi	ng statement. (I	^z or definition of	"preparer" and "	User," see 5.3 or 3.3.25).
The <i>Owner</i> questionnaire was completed by: Name: Andrew Janke			The Occupant Name:	questonnaire w	The Occupant questonnaire was completed by: Name:	<i>t</i>
Title: Executive Director			Title:			
Fim: Greater Beloit Economic Development Corp.	Corp.		Fim:			
1 <i>v</i> ,			Address:			
Beloit, WI 53511						-
Phone Number: 608.364.6748			Phone Number:	ų		
Date: 4-17-2012			Date:			
Preparer's relationship to site: Owner's Rep.			Preparer's rels	Preparer's relationship to site:		
Preparer's relationship to user:NA	Ĭ		Preparer's rela	Preparer's relationship to user:	Ľ	-
Free Flow Technologies, Ltd.						Phone: 815/636-0166
						Eav. 815/636_0560

Attachment E:

Database Report on the Subject Property

FirstSearch Technology Corporation

Environmental FirstSearchTM Report

Target Property: GATEWAY AREA 2

GATEWAY BLVD

BELOIT WI 53511

Job Number: 367.18

PREPARED FOR:

Free Flow Technologies, Inc. 9918 North Alpine Road

Machesney Park, IL 61115

04-06-12



Tel: (317) 823-3500

Fax: (317) 823-3535

Environmental FirstSearch is a registered trademark of FirstSearch Technology Corporation. All rights reserved.

Target Site: GATEWAY BLVD

BELOIT WI 53511

FirstSearch Summary

Database	Sel	Updated	Radius	Site	1/8	1/4	1/2	1/2>	ZIP	TOTALS
NPL	Y	02-01-12	1.00	0	0	0	0	0	0	0
NPL Delisted	Y	02-01-12	0.50	0	0	0	0	-	0	0
CERCLIS	Y	02-01-12	0.50	0	0	0	0	-	0	0
NFRAP	Y	02-27-12	0.50	0	0	0	0	-	0	0
RCRA COR ACT	Y	02-27-12	1.00	0	0	0	0	0	0	0
RCRA TSD	Y	01-10-12	0.50	0	0	0	0		0	0
	Y	01-10-12	0.50	0	0	0	0	-	2	2
RCRA GEN	Y					0	0	-		$\overset{2}{0}$
Federal Brownfield	-	02-01-12	0.50	0	0	Ŭ	0	-	0	0
ERNS	Y	01-11-12	0.25	0	0	0	-	1	5	6
Tribal Lands	Y	12-01-05	1.00	0	0	0	0	0	2	2
State/Tribal Sites	Y	09-20-00	1.00	0	0	0	0	0	0	0
State Spills 90	Y	03-21-12	0.25	0	0	0	-	9	32	41
State/Tribal SWL	Y	10-01-09	0.50	0	0	0	0	1	4	5
State/Tribal LUST	Y	03-21-12	0.50	0	0	0	1	1	0	2
State/Tribal UST/AST	Y	02-10-12	0.50	0	0	1	2	2	14	19
State/Tribal EC	Y	06-01-10	0.50	0	0	0	0	-	1	1
State/Tribal IC	Y	06-01-10	0.50	0	0	0	0	-	1	1
State/Tribal VCP	Y	10-31-11	0.50	0	0	0	0	-	0	0
State/Tribal Brownfields	Y	10-31-11	0.50	0	0	0	0	-	0	0
Federal IC/EC	Y	03-13-12	0.50	0	0	0	0	-	0	0
- TOTALS -				0	0	1	3	14	61	79

Notice of Disclaimer

Due to the limitations, constraints, inaccuracies and incompleteness of government information and computer mapping data currently available to FirstSearch Technology Corp., certain conventions have been utilized in preparing the locations of all federal, state and local agency sites residing in FirstSearch Technology Corp.'s databases. All EPA NPL and state landfill sites are depicted by a rectangle approximating their location and size. The boundaries of the rectangles represent the eastern and western most longitudes; the northern and southern most latitudes. As such, the mapped areas may exceed the actual areas and do not represent the actual boundaries of these properties. All other sites are depicted by a point representing their approximate address location and make no attempt to represent the actual areas of the associated property. Actual boundaries and locations of individual properties can be found in the files residing at the agency responsible for such information.

Waiver of Liability

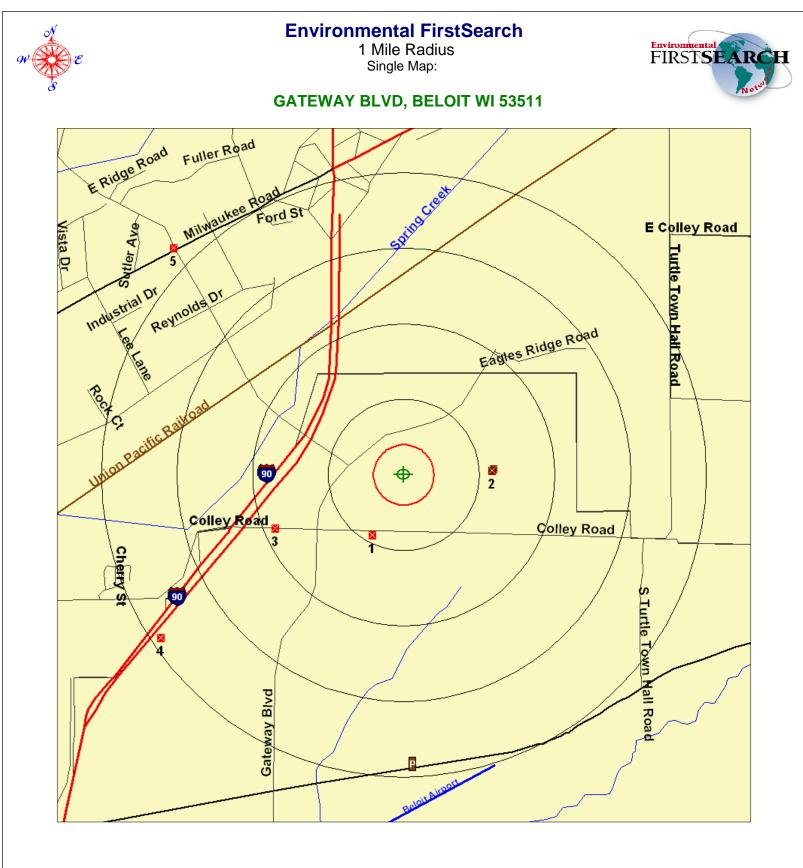
Although FirstSearch Technology Corp. uses its best efforts to research the actual location of each site, FirstSearch Technology Corp. does not and can not warrant the accuracy of these sites with regard to exact location and size. All authorized users of FirstSearch Technology Corp.'s services proceeding are signifying an understanding of FirstSearch Technology Corp.'s searching and mapping conventions, and agree to waive any and all liability claims associated with search and map results showing incomplete and or inaccurate site locations.

Environmental FirstSearch Site Information Report

Request Date: Requestor Na Standard:		emovic	Search Type: Job Number:	
	Target Site:	GATEWAY BLVD BELOIT WI 53511		
		Demographics	,	
Sites: 79		Non-Geocoded: 61	Рори	lation: NA
Radon: 3.6 -	14.3 PCI/L			
		Site Location		
	<u>Degrees (Decimal)</u>	Degrees (Min/Sec)		<u>UTMs</u>
Longitude:	-88.970756	-88:58:15	Easting:	338096.663
Latitude:	42.512944	42:30:47	Northing:	4708398.043
Elevation:	861		Zone:	16
		Comment		
Comment:				

Additional Requests/Services

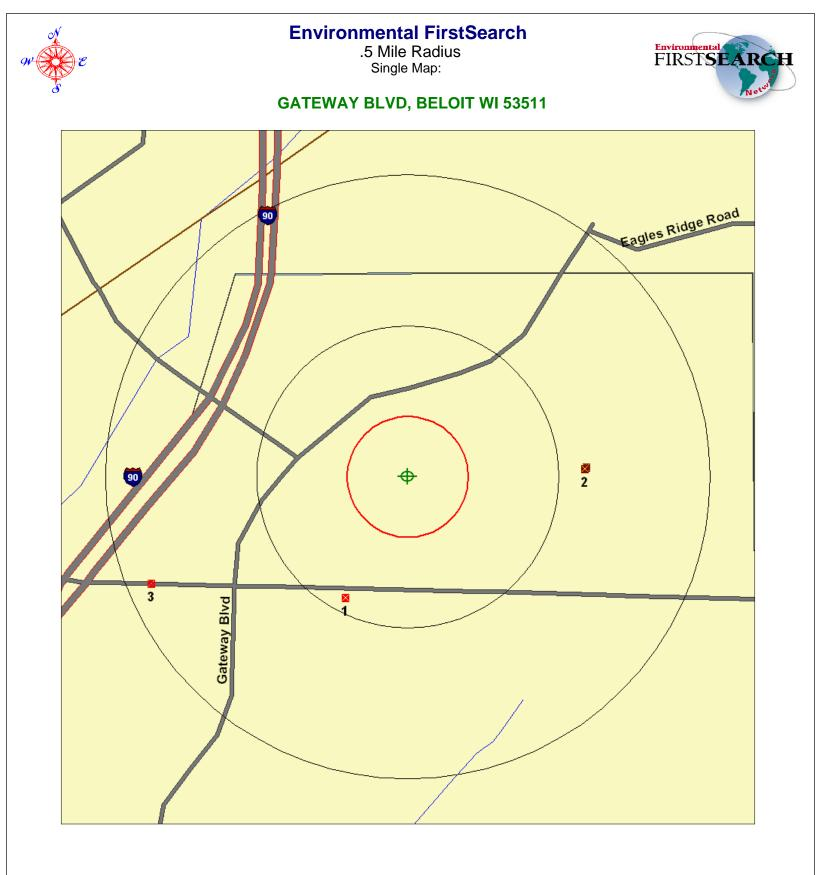
Adjacent ZIP Codes: 1	Mile(s)	Services:		
ZIP Code City Name	ST Dist/Dir Sel		Requested? Dat	te
53525 CLINTON	WI 0.89 SE Y	Fire Insurance Maps	No	
		Aerial Photographs	No	
		Historical Topos	No	
		City Directories	No	
		Title Search/Env Liens	No	
		Municipal Reports	No	
		Online Topos	No	



ſ

Source: 2005 U.S. Census TIGER Files

Target Site (Latitude: 42.512944 Longitude: -88.970756)
Identified Site, Multiple Sites, Receptor
NPL, DELNPL, Brownfield, Solid Waste Landfill (SWL), Hazardous Waste
Triballand
Railroads
Black Rings Represent 1/4 Mile Radius; Red Ring Represents 500 ft. Radius



ſ

Source: 2005 U.S. Census TIGER Files

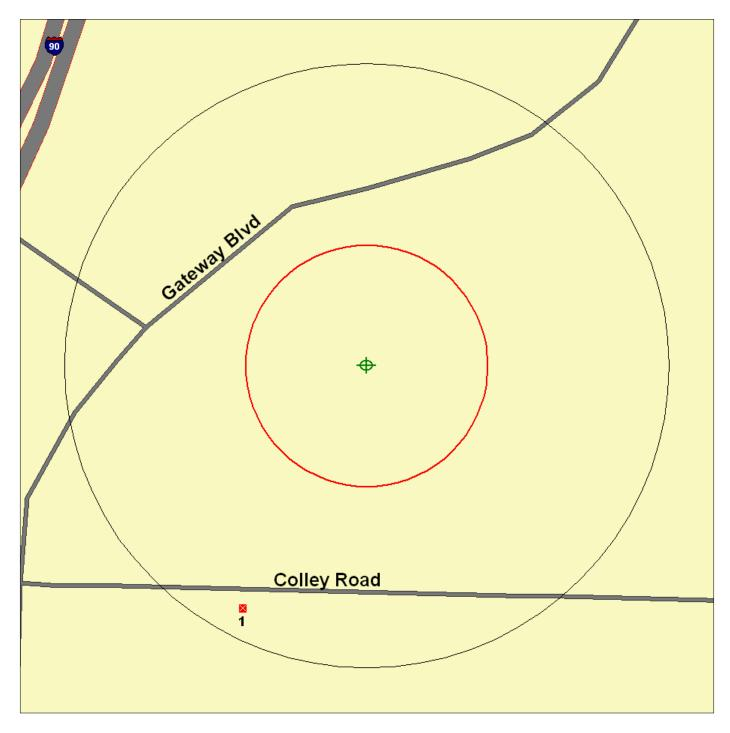
Target Site (Latitude: 42.512944 Longitude: -88.970756)
Identified Site, Multiple Sites, Receptor
NPL, DELNPL, Brownfield, Solid Waste Landfill (SWL), Hazardous Waste
Triballand
Railroads
Black Rings Represent 1/4 Mile Radius; Red Ring Represents 500 ft. Radius



Environmental FirstSearch .25 Mile Radius Single Map:



GATEWAY BLVD, BELOIT WI 53511



🗙 🧯

Source: 2005 U.S. Census TIGER Files

Target Site (Latitude: 42.512944 Longitude: -88.970756)	Φ
Identified Site, Multiple Sites, Receptor	\times
NPL, DELNPL, Brownfield, Solid Waste Landfill (SWL), Hazardous Waste	\otimes
Triballand	
Railroads	
Black Rings Represent 1/4 Mile Radius: Red Ring Represents 500 ft, Radius	

Target Property:GATEWAY BLVDJOB:BELOIT WI 53511			JOB: 367	.18	
TOTAL:	79	GEOCODED: 18	NON GEOCODED: 61	SELECTED:	1
Page No.	DB Type	Site Name/ID/Status	Address	Dist/Dir Map II	D ElevDiff
34	ENGCONTROL	REGAL BELOIT-DURST FACILITY 0254001678/CLOSED	BUSS RD BELOIT WI 53511	NON GC	N/A
1	ERNS	I-90 / NORTHBOUND / NEAR BELOIT WE NRC-653289/MOBILE	UNKNOWN BELOIT WI	0.97 SW 4	- 53
40	ERNS	UNION PACIFIC RAILROAD NRC-841323/RAILROAD NON-RELEASE	UNKNOWN BELOIT WI 53511	NON GC	N/A
43	ERNS	I90 EXIT 183 AT THE CITGO TRUCKSTO NRC-717175/MOBILE	UNKNOWN BELOIT WI	NON GC	N/A
46	ERNS	CP RAIL SYSTEM 444153/RAILROAD	UNKNOWN BELOIT WI 53511	NON GC	N/A
47	ERNS	ABC SUPPLIES 255541/FIXED FACILITY	GRAND AVE BELOIT WI 53511	NON GC	N/A
48	ERNS	ROUTE 39 AND I-90 WEST BOUND NRC-771954/MOBILE	39/I-90 WEST BELOIT WI	NON GC	N/A
51	INSTCONTROL	REGAL BELOIT-DURST FACILITY 0254001678/CLOSED	BUSS RD BELOIT WI 53511	NON GC	N/A
4	LUST	3949 E COLLEY RD 0354529632/CLOSED	3949 E COLLEY RD BELOIT WI 53511	0.29 NE 2	+ 44
6	LUST	SPEEDWAY 4293 0354558148/OPEN	2781 MILWAUKEE ROAD BELOIT WI 53511	1.07 NW 5	- 51
57	RCRAGN	EMPIRE LIMESTONE INC WID980616775/TRANSPORTER	NEWARK RD BELOIT WI 53511	NON GC	N/A
59	RCRAGN	BELOIT RIVERWALK BIKE and PEDESTRI WIR000119073/VGN	OLD RR CORRIDOR BELOIT WI 53511	NON GC	N/A
8	SPILLS	ALLIANT ENERGY SPILL 0454557208/CLOSED	E CRANSTON RD and SHOPIERE BELOIT WI 53511	2.08 NW 6	- 60
10	SPILLS	PANGEAN CMD SPILL 0454557746/CLOSED	1300 MILWAUKEE ST BELOIT WI 53511	2.15 SW 8	- 77
12	SPILLS	QUEST 7 SPILL 0454557925/CLOSED	1445 YATES AVE BELOIT WI 53511	2.43 NW 9	- 66
14	SPILLS	ALLIANT ENERGY SPILL 0454557531/CLOSED	CRANSTON RD and PRAIRIE RD BELOIT WI 53511	2.49 NW 10	- 61
16	SPILLS	PARK ST and BROAD ST SPILL 0454555959/CLOSED	PARK ST and BROAD ST BELOIT WI 53511	3.05 SW 12	- 108
18	SPILLS	360 GRAND ST 0454515438/CLOSED	360 GRAND ST BELOIT WI	3.45 SW 13	- 120
20	SPILLS	RICHARD A ARMSTRON SPILL 0454558309/CLOSED	1113 FREDERICK ST BELOIT WI	5.12 SW 15	- 20
22	SPILLS	BEDROCK GRINDING SPILL 0454554194/CLOSED	1105 E L T TOWNLINE RD BELOIT WI 53511	5.31 NW 16	- 72
24	SPILLS	HWY 51 and DRIFTWOOD 0454443767/CLOSED	HWY 51 and DRIFTWOOD BELOIT WI	7.23 NW 17	- 70

Targ	Target Property:GATEWAY BLVD BELOIT WI 53511JOB: 367.18				
TOTAL:	79	GEOCODED: 18	NON GEOCODED: 61	SELECTED:	1
Page No.	DB Type	Site Name/ID/Status	Address	Dist/Dir Map ID	ElevDiff
61	SPILLS	CRANSTON RD 0454050637/CLOSED	CRANSTON RD BELOIT WI 53511	NON GC	N/A
63	SPILLS	MARTIN DUGGAN AG-96403073001/CLOSED SPILL CASES	7245 STATE LINE RD BELOIT WI 53511	NON GC	N/A
64	SPILLS	MARTIN DUGGAN 0454546435/CLOSED	7245 STATE LINE RD BELOIT WI	NON GC	N/A
66	SPILLS	KEN OLSON SPILL 0454556473/CLOSED	MADISON ROAD/NEWARK RD BELOIT WI 53511	NON GC	N/A
68	SPILLS	143 SPILL 0454555502/CLOSED	140 RAMP WB BELOIT WI 53511	NON GC	N/A
70	SPILLS	RAIL MP 31 2 0454050934/CLOSED	UNKNOWN BELOIT WI 53511	NON GC	N/A
72	SPILLS	GREEN ROCK FS-JANESVILLE 0454546433/CLOSED	EXIT 185B INTERSTATE 90 BELOIT WI	NON GC	N/A
74	SPILLS	GRAND AVE 0454046839/CLOSED	GRAND AVE BELOIT WI	NON GC	N/A
76	SPILLS	FREI GERALD BELOIT AG-09402042001/CLOSED SPILL CASES	5807 S COUNTY ROAD D BELOIT WI 53511	NON GC	N/A
77	SPILLS	OSI 0454461596/CLOSED	QUONSET HUT BELOIT WI	NON GC	N/A
79	SPILLS	FAST TRANSPORT BELOIT 0454546432/CLOSED	EXIT 185B INTERSTATE 90 BELOIT WI	NON GC	N/A
81	SPILLS	CARROLL AND SOUTH TIMM ROAD SPILL 0454558479/CLOSED	SOUTH CARROLL AND TIMM ROAE BELOIT WI	DNON GC	N/A
83	SPILLS	BROAD ST [HISTORIC SPILL] 0454043336/HISTORIC SPILL	BROAD ST BELOIT WI 53511	NON GC	N/A
85	SPILLS	BRIAN TACKETT SPILL 0454556842/CLOSED	STRAUSBURG and BELOIT WI 53511	NON GC	N/A
87	SPILLS	BF GOODRICH FAIRBANKS MORSE ENGINE 0454253711/CLOSED	BF GOODRICH FAIRBANKS MORSE BELOIT WI	NON GC	N/A
89	SPILLS	ALLIANT ENERGY 0454544152/CLOSED	8301 S CR G BELOIT WI 53511	NON GC	N/A
91	SPILLS	ALLIANT ENERGY	BLACKHAWK GENERATING STATIO) NON GC	N/A
		0454544149/CLOSED	BELOIT WI	NON GC	N/A
93	SPILLS	4403 CTH S SPILL 0454554359/CLOSED	4403 COUNTY ROAD S RD S BELOIT WI 53511	NON GC	N/A
95	SPILLS	4 MI W OF TN [HISTORIC SPILL] 0454037211/HISTORIC SPILL	4 MILES WEST OF TOWN BELOIT WI 53511	NON GC	N/A
97	SPILLS	FAST TRANSPORT BELOIT AG-05556013101/CLOSED SPILL CASES	I-90 EXIT 185 B BELOIT WI 53511	NON GC	N/A

Target Property:GATEWAY BLVD BELOIT WI 53511JOB: 367.18					
TOTAL:	79	GEOCODED: 18	NON GEOCODED: 61	SELECTED:	1
Page No.	DB Type	Site Name/ID/Status	Address	Dist/Dir Map ID	ElevDiff
98	SPILLS	WE ENERGIES SPILL 0454552938/CLOSED	HWY 140 and DELCO DR BELOIT WI 53511	NON GC	N/A
100	SPILLS	TURTLE CREEK CONST SITE SPILL 0454550126/CLOSED	BY TURTLE CREEK CONSTRUCTIO BELOIT WI 53511	NON GC	N/A
102	SPILLS	TURTLE CREEK BRIDGE 0454384735/CLOSED	CRANSTON RD BELOIT WI 53511	NON GC	N/A
104	SPILLS	TOWN LINE RD 0454044560/CLOSED	TOWNLINE AVE BELOIT WI 53511	NON GC	N/A
106	SPILLS	SHIRLAND AVE PUMP STATION [HISTORI 0454046776/OPEN	SHIRLAND AVE BELOIT WI 53511	NON GC	N/A
108	SPILLS	ROSEDALE TRANSPORT INC SPILL 04545556295/CLOSED	I-39, EXIT 183 BELOIT WI 53511	NON GC	N/A
110	SPILLS	WASTE MANAGEMENT SPILL 0454550219/CLOSED	INTER OF HWY 81 and BELOIT WI	NON GC	N/A
112	SPILLS	ROCK CNTY HWY DEPT 0454281109/CLOSED	EAST_SIDE OF RIVERSIDE .20 BELOIT WI	NON GC	N/A
114	SPILLS	ROCK 150 TOWNLINE RD RR 3 [HISTORI 0454043297/HISTORIC SPILL	ROCK 150 TOWNLINE RD BELOIT WI	NON GC	N/A
116	SPILLS	PRAIRIE AVE CONCRETE 0454461558/CLOSED	TOWN LINE RD BELOIT WI 53511	NON GC	N/A
118	SPILLS	HWY 81 11 M W OF BELOIT 0454251591/CLOSED	WEST HWY 81 11 M OF BELOIT BELOIT WI	NON GC	N/A
120	SPILLS	ROCK RIVER - OUTFLOW N OF W AVE BR 0454046500/CLOSED	WEST AVE BELOIT WI 53511	NON GC	N/A
26	SWL	BEDROCK GRINDING LLC 154152020/OPERATING	1105 TOWNLINE RD BELOIT WI 53511	4.62 SW 14	- 71
122	SWL	CTY BELOIT SW003025	UNKNOWN BELOIT WI	NON GC	N/A
122	SWL	EARL CROUCH SW003029	UNKNOWN BELOIT WI	NON GC	N/A
123	SWL	THOMAS KOWALSKI COMPOST SITE 154123090/ACTIVE	LIBERTY RD, HWY 81 BELOIT WI 53511	NON GC	N/A
124	SWL	ROCK DISPOSAL INC 154150370/OPERATING	WBR TOWNLINE RD BELOIT WI 53511	NON GC	N/A
125	TRIBALLAND	BUREAU OF INDIAN AFFAIRS CONTACT I BIA-53525	UNKNOWN WI 53525	NON GC	N/A
125	TRIBALLAND	BUREAU OF INDIAN AFFAIRS CONTACT I BIA-53511	UNKNOWN WI 53511	NON GC	N/A
27	UST	BOUTELLE REALTY 127938	UNKNOWN BELOIT WI 53511	0.23 SW 1	- 14

Target Property:GATEWAY BLVDBELOIT WI 53511			JOB: 367		
TOTAL:	79	GEOCODED: 18	NON GEOCODED: 61	SELECTED:	1
Page No.	DB Type	Site Name/ID/Status	Address	Dist/Dir Map ID	ElevDiff
30	UST	CITY OF BELOIT 687290/CLOSED/REMOVED	3949 E COLLEY RD BELOIT WI 53511	0.29 NE 2	+ 44
31	UST	LESTER WALLACE 104527/ABANDONED W/O PROD	UNKNOWN BELOIT WI 53511	0.46 SW 3	- 30
32	UST	MARIA WATSON 752214/CLOSED/REMOVED	1637 COLLEY RD BELOIT WI 53511	2.13 SW 7	- 81
33	UST	BESLY PRODUCTS CORP 56782/CLOSED/REMOVED	UNKNOWN BELOIT WI 53511	2.93 SW 11	- 119
126	UST	WIDMAR INC 59917/IN USE	UNKNOWN BELOIT WI 53511	NON GC	N/A
128	UST	WAYNE SMITH 143510/IN USE	CREEDY ROAD BELOIT WI 53511	NON GC	N/A
129	UST	VIRGINIA WESTERUR 137100/ADMIN CLOSURE	UNKNOWN BELOIT WI 53511	NON GC	N/A
130	UST	ROBERT C and GAIL A HANSEN 56095/CLOSED/REMOVED	UNKNOWN BELOIT WI 53511	NON GC	N/A
132	UST	RAY MATTESON 120935/ABANDONED W/O PROD	CARROL RD BELOIT WI 53511	NON GC	N/A
133	UST	ALLIANT ENERGY - WPandL 156319/TEMP OUT OF SERVICE	CR-G BELOIT WI 53511	NON GC	N/A
134	UST	ALLIANT ENERGY - WPandL 144429/CLOSED/REMOVED	PRAIRIE AVE BELOIT WI 53511	NON GC	N/A
135	UST	ADDY POST 50603/IN USE	SHARON RD BELOIT WI 53511	NON GC	N/A
136	UST	CITY OF BELOIT 775339/IN USE	2608 WEISER DR BELOIT WI 53511	NON GC	N/A
137	UST	JOHN FRANZ 95499/CLOSED FILLED	SHARON RD BELOIT WI 53511	NON GC	N/A
138	UST	HENRY PANN 87615/CLOSED/REMOVED	PADDOCK RD BELOIT WI 53511	NON GC	N/A
139	UST	EARL R KISER 73099/IN USE	UNKNOWN BELOIT WI 53511	NON GC	N/A
140	UST	BETTY KEOUGH 56907/ABANDONED W/O PROD	UNKNOWN BELOIT WI 53511	NON GC	N/A
141	UST	LOUIS HEINZE 85272/IN USE	DUGGAN RD BELOIT WI 53511	NON GC	N/A

I diget I topert, t	ATEWAY BLVD LOIT WI 53511		JOB: 3	67.18	
		ERNS			
SEARCH ID: 7 D	IST/DIR: 0.97 S	SW ELEVAT	TION: 808	MAP ID:	4
NAME: I-90 / NORTHBOUND / N ADDRESS: UNKNOWN BELOIT WI ROCK CONTACT: SUSAN CAMARA SOURCE: NRC	EAR BELOIT WELCC	I I S	REV: 12/31/03 D1: NRC-6532 D2: MOBILE PHONE: 61639557		
<u>SITE INFORMATION</u>					
THIS INFORMATION WAS OBTAIN	ED FROM THE NAT	IONAL RESPONSE CENT	ER		
DATE RECEIVED:	8/8/2003 10:27	20 AM	DATE (COMPLETE:	8/8/2003
10:36:57 AM CALL TAKER:	MAJ4739	CALL TYPE:	INC		
RESPONSIBLE PARTY: PHONE 1: PHONE 2: PHONE 3:	SUSAN CAMA 6163955760 PF				
RESPONSIBLE COMPANY: ORGANIZATION TYPE:	USS HOLLANI PRIVATE ENT				
ADDRESS:	750 E. 40TH ST HOLLAND MI				
SOURCE:	TELEPHONE				
INCIDENT INFORMATION					
INCIDENT DESCRIPTION: THE CA THERE WAS A RELEASE OF MATERI				A TRACTOR TRAI	LER TRUCK,
INCIDENT TYPE: INCIDENT DATE: OCCURRED DISTANCE FROM CITY: DIRECTION FROM CITY:	MOBILE 8/8/2003 6:20:0	DISTANCE UNITS: LOCATION SECTION		WN ENT DATE DESC:	
LOCATION TOWNSHIP: AIRCRAFT TYPE: AIRCRAFT ID: AIRCRAFT FUEL CAPACITY UNITS AIRCRAFT FUEL ON BOARD UNITS AIRCRAFT HANGER: ROAD MILE MARKER: TYPE OF FIXED OBJECT: GENERATING CAPACITY: NPDES: PIPELINE TYPE: PIPELINE TYPE: PIPELINE ABOVE GROUND: PIPELINE COVERED: LOCATION SUBDIVISION: TYPE VEHICLE INVOLVED: DEVICE OPERATIONAL:		LOCATION RANGE: AIRCRAFT MODEL: AIRCRAFT FUEL CA AIRCRAFT FUEL ON AIRCRAFT SPOT NUI AIRCRAFT RUNWAY BUILDING ID: POWER GEN FACILI TYPE OF FUEL: NPDES COMPLIANCI DOT REGULATED: EXPOSED UNDERWAA GRADE CROSSING: RAILROAD MILEPOS CROSSING DEVICE T	BOARD: MBER: NUM: TY: U E: U U TER: N N ST:		
DOT CROSSING NUMBER:		BRAKE FAILURE:	Ν		
DOI CROSSING NUMBER.					

Target Property:	GATEWAY BLVD BELOIT WI 53511		JOB: 367.18
		ERNS	
SEARCH ID: 7	DIST/DIR: 0.97 SW	ELEVATION:	808 MAP ID: 4
NAME: I-90 / NORTHBOUN ADDRESS: UNKNOWN BELOIT WI ROCK CONTACT: SUSAN CAMARA SOURCE: NRC	ID / NEAR BELOIT WELCOM	E CENTER REV: ID1: ID2: STATUS: PHONE:	12/31/03 NRC-653289 MOBILE 6163955760
TANK ABOVE GROUND: TANK REGULATED: TANK ID: CAPACITY OF TANK UNITS: ACTUAL AMOUNT UNITS: PLATFORM LETTER: LOCATION BLOCK ID: DESCRIPTION OF TANK:	ABOVE U	TRANSPORTABLE CONTAIN TANK REGULATED BY: CAPACITY OF TANK: ACTUAL AMOUNT: PLATFORM RIG NAME: LOCATION AREA ID:	E R: U
OCSG NUMBER: STATE LEASE NUMBER: BERTH SLIP NUMBER: INITIAL CONT RELEASE NUM ALLISION: STRUCTURE NAME: AIRBAG DEPLOYED: SERVICE DISRUPT TIME: TRANSIT BUS FLAG: CR END DATE:	: N	OCSP NUMBER: PIER DOCK NUMBER: CONTIN RELEASE TYPE: CONT RELEASE PERMIT: TYPE OF STRUCTURE: STRUCT OPERATIONAL: DATE NORMAL SERVICE: SERVICE DISRUPT UNITS: CR BEGIN DATE: CR CHANGE DATE:	U
FIRE INVOLVED: ANY EVACUATIONS: WHO EVACUATED:	N N	FIRE EXTINGUISHED: NUMBER EVACUATED: RADIUS OF EVACUATION:	U
ANY INJURIES: NUMBER HOSPITALIZED: NUMBER FATALITIES: DAMAGE AMOUNT: AIR CORRIDOR DESC: WATERWAY CLOSED:	N	NUMBER INJURED: ANY FATALITIES: ANY DAMAGES: AIR CORRIDOR CLOSED: AIR CLOSURE TIME: WATERWAY DESC:	N N N
WATERWAY CLOSURE TIME: ROAD DESC: CLOSURE DIRECTION:		ROAD CLOSED: ROAD CLOSURE TIME: MAJOR ARTERY:	N N
TRACK CLOSED: TRACK CLOSURE TIME: MEDIUM DESC: BODY OF WATER: NEAREST RIVER MILE MARK EST DUR OF RELEASE: TRACK CLOSE DIR:		TRACK DESC: MEDIA INTEREST: ADDTL MEDIUM INFO: TRIBUTARY OF: RELEASE SECURED: RELEASE RATE: ST AGENCY ON SCENE:	NONE GROUND / PAVEMENT Y
ST AGENCY RPT NUM: WEATHER CONDITIONS: WIND SPEED: WATER SUPPLY CONTAM: SHEEN COLOR: SHEEN ODOR DESCRIPTION: CURRENT SPEED: WATER TEMPERATURE:	NO REPORT NO. CLEAR U	OTHER AGENCY NOTIFIED: AIR TEMPERATURE: WIND DIRECTION: SHEEN SIZE: DIR OF SHEEN TRAVEL: WAVE CONDITION: CURRENT DIRECTION:	
DESC OF REMEDIAL ACTION: TRAILER	CONTRACTOR C	LEANED UP PAVEMENT / SECU	RED THE LOAD AND CLEANED UP THE
		- (Continued on next page -

Target Property:

GATEWAY BLVD BELOIT WI 53511 **JOB:** 367.18

ERNS					
SEARCH ID: 7 DIST	/ DIR: 0.97 SW	ELEVATION:	808	MAP ID:	4
NAME: I-90 / NORTHBOUND / NEAR ADDRESS: UNKNOWN BELOIT WI ROCK CONTACT: SUSAN CAMARA SOURCE: NRC	BELOIT WELCOME	CENTER REV: ID1: ID2: STATUS: PHONE:	12/31/03 NRC-653289 MOBILE 6163955760		
EMPL FATALITY: COMMUNITY IMPACT: EMPLOYEE INJURIES: OCCUPANT FATALITY: ROAD CLOSURE UNITS: SHEEN SIZE UNITS: FED AGENCY NOTIFIED: SHEEN SIZE LENGTH: SHEEN SIZE WIDTH: OFFSHORE: RELEASE RATE UNIT:	N	PASS FATALITY: WIND SPEED UNITS: PASSENGER INJURIES: CURRENT SPEED UNITS: TRACK CLOSURE UNITS: STATE AGENCY NOTIFIED: NEAREST RIVER MILE MARK: SHEEN SIZE LENGTH UNITS: SHEEN SIZE WIDTH UNITS: DURATION UNIT: RELEASE RATE RATE:	SERC		
ADDITIONAL INFO:	THE CALLER HAD	O NO ADDITIONAL INFORMATIO	N		
MATERIAL INFORMATION					
CHRIS CODE: UN NUMBER:		CASE NUMBER: REACHED WATER:	000000-00-0 NO		
NAME OF MATERIAL: AMOUNT OF MATERIAL: AMOUNT IN WATER:	PHOSPHORIC/CHI 30 GALLON(S)	ROMIC ACID MIX			
OTHER MATERIAL INFORMATION					
VEHICLE NUMBER: VEHICLE FUEL CAPACITY: AMOUNT OF CARGO ON BOARD: CARRIER LICENSED: MOBILE TYPE: VEHICLE MAKE:	150 0 UNKNOWN AMO Y TRACTOR TRAILE	NONCOMPLIANCE WITH HAZ	808824 0 UNKNOWN HAZMAT C MAT: U VEHICLE YI	ARRIER:	Y
MOBILE DETAILS INFORMATION					
TRAIN INFORMATION VESSEL INFORMATION					
<u>VESSEL INFORMATION</u>					

Target Property:	GATEWAY BLV BELOIT WI 53511	D		JOB: 367.1	8	
		LUST				
SEARCH ID: 2	DIST/DIR: 0.2	9 NE ELEV	ATION:	905	MAP ID:	2
NAME: 3949 E COLLEY RE ADDRESS: 3949 E COLLEY RE BELOIT WI 53511 ROCK CONTACT: SOURCE: WI DNR			REV: ID1: ID2: STATUS: PHONE:	3/21/12 0354529632 03-54-529632 CLOSED		
SITE INFORMATION						
FID NUMBER: ACTIVITY NAME: START DATE: END DATE: LAST_ACTION:	NONE 3949 E COLLE 2005-01-31	Y RD				
JURISDICTION: ELIGBLE FOR PECFA FUNDS: DRY CLEANER: CO-CONTAMINATION: AST AT SITE: COMMERCE DATABASE TRAC	NO NO NO					
ACTIVITY COMMENTS *** TRANSFERRED TO DEPT OF	SAFETY AND PROFES	SIONAL SERVICES (DSP:	S) - NO LONGE	ER UNDER DNR JU	JRISDICTION *	**
CONTACT INFO:						
ROLE: CONTACT NAME:	RESPONSIBLE PART BELOIT CITY OF 100 STATE ST BELOIT WI 53511	Y				
ROLE: CONTACT NAME:	PROJECT MANAGER WI DEPT OF SAFETY 201 W WASHINGTON MADISON WI 53703	and PROFESSIONAL SEF	RVICES (DSPS))		
AGENCY ACTION						
DATE: ACTION: COMMENTS: DESCRIPTION:	7/19/2004 NOTIFICATION Date the DNR is notifie	ed of the discovery of the co	ntamination.			
DATE: ACTION: COMMENTS: DESCRIPTION:	8/5/2004 RP LETTER SENT Date of letter to RP not	ifying of legal responsibiliti	es associated w	ith the discovery of	contamination.	
DATE: ACTION:	8/19/2004 STATUS REPORT RE	CEIVED	- (Continued on n	ext page -	

Target Property:	GATEWAY BLVD BELOIT WI 53511	J	OB: 367.18
		LUST	
SEARCH ID: 2	DIST/DIR: 0.29 NE	ELEVATION: 9	MAP ID: 2
NAME: 3949 E COLLEY RI ADDRESS: 3949 E COLLEY RI BELOIT WI 53511 ROCK CONTACT: SOURCE: WI DNR		REV: ID1: ID2: STATUS: PHONE:	3/21/12 0354529632 03-54-529632 CLOSED
COMMENTS: DESCRIPTION:	CONSULTANT HIRED Date updates on progress are received	d. Can be 30, 60, 90 days or oth	er interval.
DATE: ACTION: COMMENTS: INTERCHANGE *** DESCRIPTION: determine degree and extent of cont	11/29/2004 SI REPORT RECEIVED (W/OUT F *** SITE INVESTIGATION DETER Date the DNR receives the Site Invest tamination and forming a basis for choos	MINED BY DSPS TO BE CON tigation Report. Provides inform	MPLETE - FROM DSPS DATA nation regarding activities performed to
DATE: ACTION: COMMENTS: DESCRIPTION: Services (DSPS). DSPS was part of	1/6/2005 ACTIVITY TRANSFERRED TO DS Oversight of medium or low risk petr f the Dept of Commerce until 2011.		E) red to the WI Dept of Safety and Professional
DATE: ACTION: COMMENTS: DESCRIPTION: activity.	1/31/2005 ACTIVITY CLOSED *** NR708 Closure from Commerce Date the Closure Letter or No Further	Data Interchange *** Action letter is sent. NOTE: T	his is the ONLY action code that will close an
DATE: ACTION: COMMENTS: DESCRIPTION:	1/31/2005 CLOSE-OUT UNDER NR708.09 *** NR708 from Commerce Data Int No Further Action required. RP not :		stigation. Not closed out under NR726.

Target Property:	GATEWAY BLVD BELOIT WI 53511		JOB: 367.1	8	
		LUST			
SEARCH ID: 75	DIST/DIR: 1.07 NW	ELEVATION:	810	MAP ID:	5
NAME: SPEEDWAY 4293 ADDRESS: 2781 MILWAUKEE H BELOIT WI 53511 ROCK CONTACT: SOURCE: WI DNR	ROAD	REV: ID1: ID2: STATUS: PHONE:	3/21/12 0354558148 03-54-558148 OPEN		
SITE INFORMATION					
FID NUMBER: ACTIVITY NAME: START DATE: END DATE: LAST_ACTION:	154100980 SPEEDWAY 4293				
JURISDICTION: ELIGBLE FOR PECFA FUNDS: DRY CLEANER: CO-CONTAMINATION: AST AT SITE: COMMERCE DATABASE TRAC	DNR RR NO NO NO KED: NO				
ACTIVITY COMMENTS					
CONTACT INFO:					
ROLE: CONTACT NAME:	RESPONSIBLE PARTY SPEEDWAY LLC 500 SPEEDWAY DR ENON OH 45323				
ROLE: CONTACT NAME:	PROJECT MANAGER JANET DIMAGGIO 3911 FISH HATCHERY RD MADISON WI 53711-5397				
AGENCY ACTION					
DATE: ACTION: COMMENTS: DESCRIPTION:	RP LETTER SENT Date of letter to RP notifying of legal r	esponsibilities associated w	ith the discovery of	contamination.	
DATE: ACTION: COMMENTS: DESCRIPTION:	11/9/2011 NOTIFICATION Date the DNR is notified of the discove	ery of the contamination.			
DATE: ACTION:	1/27/2012 STATUS REPORT RECEIVED				
		- (Continued on n	ext page -	

Target Property:	GATEWAY BLVD BELOIT WI 53511	JOB: 367.1	8
		LUST	
SEARCH ID: 75	DIST/DIR: 1.07 NW	ELEVATION: 810	MAP ID: 5
NAME: SPEEDWAY 4293 ADDRESS: 2781 MILWAUKEI BELOIT WI 53511 ROCK CONTACT: SOURCE: WI DNR	EROAD	REV:3/21/12ID1:0354558148ID2:03-54-558148STATUS:OPENPHONE:OPEN	
COMMENTS: DESCRIPTION:	CONSULTANT VERIFICATION L Date updates on progress are receive	ETTER ed. Can be 30, 60, 90 days or other interval.	

Target Property:	GATEWAY B BELOIT WI 53			•	JOB: 367.1	8	
			SPILLS				
SEARCH ID: 16	DIST/DIR:	2.08 NW	ELEVATI	ON:	801	MAP ID:	6
NAME: ALLIANT ENERGY ADDRESS: E CRANSTON RD BELOIT WI ROCK CONTACT:			ID ID ST	EV: 01: 02: FATUS: HONE:	3/21/12 0454557208 04-54-557208 CLOSED		
SOURCE: WI DNR							
FID NUMBER: ACTIVITY NAME: START DATE: END DATE: LAST_ACTION:	NONE ALLIANT 2011-06-1	ENERGY SPILL					
JURISDICTION: ELIGBLE FOR PECFA FUNDS: DRY CLEANER: CO-CONTAMINATION: AST AT SITE: COMMERCE DATABASE TRA	NO NO NO						
ACTIVITY COMMENTS *** AUTO-POPULATED FROM S	SPILL SERTS SYSTE	M. SPILL ID: 2011	10519SC54-1 ***				
CONTACT INFO:							
ROLE: CONTACT NAME:	PROJECT MANA MICHAEL SCHN 3911 FISH HATC FITCHBURG	IOLLER					
ROLE: CONTACT NAME:	PROJECT MANA TED AMMAN 3911 FISH HATC FITCHBURG						
AGENCY ACTION							
DATE: ACTION: COMMENTS: DESCRIPTION:	5/18/2011 SPILL INCIDENT Date the Spill occ		ported to DNR if ac	tual date u	nknown.		
DATE: ACTION: COMMENTS: DESCRIPTION:	5/19/2011 SPILL REPORTE Date the DNR was	D TO DNR	ill incident.				
DATE: ACTION:	6/15/2011 SPILL CLOSED			- (Continued on ne	ext page -	

Target Property:	GATEWAY BLVD BELOIT WI 53511	JOB: 30	57.18
		SPILLS	
SEARCH ID: 16	DIST/DIR: 2.08 NW	ELEVATION: 801	MAP ID: 6
NAME: ALLIANT ENERGY ADDRESS: E CRANSTON RD BELOIT WI ROCK CONTACT: SOURCE: WI DNR		REV: 3/21/12 ID1: 045455720 ID2: 04-54-557 STATUS: CLOSED PHONE: CLOSED	
COMMENTS: DESCRIPTION: will close an activity.	No further action; RP is not required	to conduct NR716 investigation. NOTE: Th	is is the ONLY action code that
SPILLER ACTION DESC: SPILLER ACTION COMMENT:	Cleanup Method - Excavation		
SPILLER ACTION DESC:	Waste Destination		
SPILLER ACTION COMMENT:	: MALLARD RIDGE LANDFILL		

Target Property:	GATEWAY BLV BELOIT WI 53511			JOB: 367.1	8	
		SPI	LLS			
SEARCH ID: 36	DIST/DIR: 2.1	15 SW	ELEVATION:	784	MAP ID:	8
NAME: PANGEAN CMD SF ADDRESS: 1300 MILWAUKEE BELOIT WI 53511 ROCK CONTACT:			REV: ID1: ID2: STATUS: PHONE:	3/21/12 0454557746 04-54-557746 CLOSED		
SOURCE: WI DNR						
<u>SITE INFORMATION</u>						
FID NUMBER: ACTIVITY NAME: START DATE:	NONE PANGEAN CI	MD SPILL				
END DATE: LAST_ACTION:	2011-10-10					
JURISDICTION: ELIGBLE FOR PECFA FUNDS: DRY CLEANER: CO-CONTAMINATION: AST AT SITE: COMMERCE DATABASE TRAC	NO NO NO					
ACTIVITY COMMENTS *** AUTO-POPULATED FROM S		SPILL ID: 201106295	SC54-1 ***			
CONTACT INFO:						
ROLE: CONTACT NAME:	PROJECT MANAGEI TED AMMAN 3911 FISH HATCHEF FITCHBURG					
ROLE: CONTACT NAME:	PROJECT MANAGEI MICHAEL SCHMOLI 3911 FISH HATCHEF FITCHBURG	LER				
AGENCY ACTION						
DATE: ACTION: COMMENTS:	SPILLS QA/QC COM					
DESCRIPTION:	Date the QA/QC Revie	ew of this Spill Activi	ty was completed.			
DATE: ACTION: COMMENTS: DESCRIPTION:	6/29/2011 SPILL INCIDENT OC Date the Spill occurred		to DNR if actual date t	ınknown.		
DATE:	6/29/2011					
ACTION:	SPILL REPORTED TO	J DINK	- (Continued on ne	ext page -	

Target Property:	GATEWAY BLVD BELOIT WI 53511		JOB: 367.1	8	
		SPILLS			
SEARCH ID: 36	DIST/DIR: 2.15 SW	ELEVATION:	784	MAP ID:	8
NAME: PANGEAN CMD SF ADDRESS: 1300 MILWAUKEE BELOIT WI 53511 ROCK CONTACT: SOURCE: WI DNR	YILL ST	REV: ID1: ID2: STATUS: PHONE:	3/21/12 0454557746 04-54-557746 CLOSED		
COMMENTS: DESCRIPTION:	Date the DNR was notified of the	Spill incident.			
DATE: ACTION: COMMENTS: DESCRIPTION: will close an activity.	10/10/2011 SPILL CLOSED No further action; RP is not require	ed to conduct NR716 investigat	ion. NOTE: This is	the ONLY actio	n code that
SPILLER ACTION DESC:	Cleanup Method - Absorbent				
SPILLER ACTION COMMENT:	OIL DRY				
SPILLER ACTION DESC:	Products/Waste Removed				
SPILLER ACTION COMMENT:					

Target Property:	GATEWAY BLVD BELOIT WI 53511		JOB: 367.1	8	
		SPILLS			
SEARCH ID: 39	DIST/DIR: 2.43 NW	ELEVATION:	795	MAP ID:	9
NAME: QUEST 7 SPILL ADDRESS: 1445 YATES AVE BELOIT WI 53511 ROCK CONTACT: SOURCE: WI DNR		REV: ID1: ID2: STATUS: PHONE:	3/21/12 0454557925 04-54-557925 CLOSED		
SITE INFORMATION					
FID NUMBER: ACTIVITY NAME: START DATE: END DATE: LAST_ACTION:	NONE QUEST 7 SPILL 2011-11-11				
JURISDICTION: ELIGBLE FOR PECFA FUNDS: DRY CLEANER: CO-CONTAMINATION: AST AT SITE: COMMERCE DATABASE TRA	NO NO NO				
ACTIVITY COMMENTS *** AUTO-POPULATED FROM S	SPILL SERTS SYSTEM. SPILL ID: 2011	11110SC54-1 ***			
CONTACT INFO:					
ROLE: CONTACT NAME:	PROJECT MANAGER MICHAEL SCHMOLLER 3911 FISH HATCHERY RD FITCHBURG				
ROLE: CONTACT NAME:	RESPONSIBLE PARTY QUEST 7 1445 YATES AVE BELOIT WI 53511				
ROLE: CONTACT NAME:	PROJECT MANAGER TED AMMAN 3911 FISH HATCHERY RD FITCHBURG				
AGENCY ACTION					
DATE: ACTION: COMMENTS: DESCRIPTION:	SPILLS QA/QC COMPLETED Date the QA/QC Review of this Spill	Activity was completed.			
DATE: ACTION:	11/10/2011 SPILL INCIDENT OCCURRED	- (Continued on no	ext page -	

Target Property:	GATEWAY BLVD BELOIT WI 53511	JOB: 367.18
		SPILLS
SEARCH ID: 39	DIST/DIR: 2.43 NW	ELEVATION: 795 MAP ID: 9
NAME: QUEST 7 SPILL ADDRESS: 1445 YATES AVE BELOIT WI 53511 ROCK CONTACT: SOURCE: WI DNR		REV: 3/21/12 ID1: 0454557925 ID2: 04-54-557925 STATUS: CLOSED PHONE: CLOSED
COMMENTS: DESCRIPTION:	Date the Spill occurred or the date repo	orted to DNR if actual date unknown.
DATE: ACTION: COMMENTS: DESCRIPTION:	11/10/2011 SPILL REPORTED TO DNR Date the DNR was notified of the Spill	l incident.
DATE: ACTION: COMMENTS: DESCRIPTION: will close an activity.	11/11/2011 SPILL CLOSED No further action; RP is not required to	o conduct NR716 investigation. NOTE: This is the ONLY action code that
SPILLER ACTION DESC:	Cleanup Method - Absorbent	
SPILLER ACTION COMMENT:		
SPILLER ACTION DESC:	Waste Destination	
SPILLER ACTION COMMENT:	LANDFILL	

Target Property:	GATEWAY BLVD BELOIT WI 53511		JOB: 367.1	8	
	S	PILLS			
SEARCH ID: 17	DIST/DIR: 2.49 NW	ELEVATION:	800	MAP ID:	10
NAME: ALLIANT ENERGY ADDRESS: CRANSTON RD ar BELOIT WI ROCK		REV: ID1: ID2: STATUS:	3/21/12 0454557531 04-54-557531 CLOSED		
CONTACT: SOURCE: WI DNR		PHONE:			
SITE INFORMATION					
FID NUMBER: ACTIVITY NAME: START DATE: END DATE:	NONE ALLIANT ENERGY SPILL 2011-08-15				
LAST_ACTION: JURISDICTION:	DNR RR				
ELIGBLE FOR PECFA FUNDS: DRY CLEANER: CO-CONTAMINATION: AST AT SITE: COMMERCE DATABASE TRA	NO NO NO				
ACTIVITY COMMENTS *** AUTO-POPULATED FROM S	SPILL SERTS SYSTEM. SPILL ID: 201107	20SC54-1 ***			
CONTACT INFO:					
ROLE: CONTACT NAME:	RP CONTACT/AGENT DANA HALVERSON (FERGUSON) 4002 N BILTMORE LN MADISON WI 53707				
ROLE: CONTACT NAME:	PROJECT MANAGER MICHAEL SCHMOLLER 3911 FISH HATCHERY RD FITCHBURG				
ROLE: CONTACT NAME:	RESPONSIBLE PARTY ALLIANT ENERGY 4902 N BILTMORE LN PO BOX 77007 MADISON WI 53707	7			
ROLE: CONTACT NAME:	PROJECT MANAGER TED AMMAN 3911 FISH HATCHERY RD FITCHBURG				
AGENCY ACTION					
DATE: ACTION:	SPILLS QA/QC COMPLETED				
		- (Continued on n	ext page -	

Target Property:	GATEWAY BLVD BELOIT WI 53511		JOB: 367.1	8	
		SPILLS			
SEARCH ID: 17	DIST/DIR: 2.49 NW	ELEVATION:	800	MAP ID:	10
NAME: ALLIANT ENERGY ADDRESS: CRANSTON RD and BELOIT WI ROCK CONTACT: SOURCE: WI DNR		REV: ID1: ID2: STATUS: PHONE:	3/21/12 0454557531 04-54-557531 CLOSED		
COMMENTS: DESCRIPTION:	Date the QA/QC Review of this Spill	Activity was completed.			
DATE: ACTION: COMMENTS: DESCRIPTION:	7/20/2011 SPILL INCIDENT OCCURRED Date the Spill occurred or the date re	ported to DNR if actual date u	inknown.		
DATE: ACTION: COMMENTS: DESCRIPTION:	7/20/2011 SPILL REPORTED TO DNR Date the DNR was notified of the Sp	ill incident.			
DATE: ACTION: COMMENTS: DESCRIPTION: will close an activity.	8/15/2011 SPILL CLOSED No further action; RP is not required	to conduct NR716 investigati	on. NOTE: This is	the ONLY action	a code that
SPILLER ACTION DESC:	Waste Destination				
SPILLER ACTION COMMENT:	VEOLIA MALLARD RIDGE				
SPILLER ACTION DESC:	Cleanup Method - Excavation				
SPILLER ACTION COMMENT:	THREE 55-GAL DRUMS				
SPILLER ACTION DESC:	Cleanup Method - Absorbent				
SPILLER ACTION COMMENT:					

Target Property:	GATEWAY B BELOIT WI 53			JOB: 367.1	8	
		(SPILLS			
SEARCH ID: 37	DIST/DIR:	3.05 SW	ELEVATION:	753	MAP ID:	12
NAME: PARK ST and BRO. ADDRESS: PARK ST and BRO. BELOIT WI ROCK CONTACT: SOURCE: WI DNR			REV: ID1: ID2: STATUS: PHONE:	3/21/12 0454555959 04-54-555959 CLOSED		
SITE INFORMATION						
FID NUMBER: ACTIVITY NAME: START DATE: END DATE: LAST_ACTION:	NONE PARK ST 2010-09-1	and BROAD ST SPII	L			
JURISDICTION: ELIGBLE FOR PECFA FUNDS: DRY CLEANER: CO-CONTAMINATION: AST AT SITE: COMMERCE DATABASE TRA	NO NO NO					
ACTIVITY COMMENTS *** AUTO-POPULATED FROM S	SPILL SERTS SYSTE	M. SPILL ID: 201009	906SC54-1 ***			
CONTACT INFO:						
ROLE: CONTACT NAME:	PROJECT MANA TED AMMAN 3911 FISH HATC FITCHBURG					
ROLE: CONTACT NAME:	RESPONSIBLE P UNKNOWN UNKNOWN UNKNOWN	ARTY				
ROLE: CONTACT NAME:	PROJECT MANA MICHAEL SCHM 3911 FISH HATC FITCHBURG	IOLLER				
AGENCY ACTION						
DATE: ACTION: COMMENTS: DESCRIPTION:	SPILLS QA/QC C Date the QA/QC F		ctivity was completed.			
DATE: ACTION:	9/6/2010 SPILL INCIDENT	OCCURRED	-	Continued on n	ext page -	

Target Property:	GATEWAY BLVD BELOIT WI 53511	JOB:	367.18
		SPILLS	
SEARCH ID: 37	DIST/DIR: 3.05 SW	ELEVATION: 753	MAP ID: 12
NAME: PARK ST and BRO ADDRESS: PARK ST and BRC BELOIT WI ROCK CONTACT: SOURCE: WI DNR			555959 -555959
COMMENTS: DESCRIPTION:	Date the Spill occurred or the date re	ported to DNR if actual date unknown.	
DATE: ACTION: COMMENTS: DESCRIPTION:	9/6/2010 SPILL REPORTED TO DNR Date the DNR was notified of the Sp	ill incident.	
DATE: ACTION: COMMENTS: DESCRIPTION: will close an activity.	9/13/2010 SPILL CLOSED No further action; RP is not required	to conduct NR716 investigation. NOT	E: This is the ONLY action code that
SPILLER ACTION DESC:	Cleanup Method - Absorbent		

Target Property:	GATEWAY BLVD BELOIT WI 53511		JOB: 367.1	8	
		SPILLS			
SEARCH ID: 11	DIST/DIR: 3.45 SW	ELEVATION:	741	MAP ID:	13
NAME: 360 GRAND ST ADDRESS: 360 GRAND ST BELOIT WI ROCK CONTACT: SOURCE: WI DNR		REV: ID1: ID2: STATUS: PHONE:	3/21/12 0454515438 04-54-515438 CLOSED		
<u>SITE INFORMATION</u>					
FID NUMBER: ACTIVITY NAME: START DATE: END DATE: LAST_ACTION:	NONE 360 GRAND ST 2003-10-27				
JURISDICTION: ELIGBLE FOR PECFA FUNDS: DRY CLEANER: CO-CONTAMINATION: AST AT SITE: COMMERCE DATABASE TRAC	DNR RR NO NO NO KED: NO				
ACTIVITY COMMENTS					
CONTACT INFO:					
ROLE: CONTACT NAME:	PROJECT MANAGER TED AMMAN 3911 FISH HATCHERY RD FITCHBURG				
AGENCY ACTION					
DATE: ACTION: COMMENTS: DESCRIPTION	10/26/2003 SPILL INCIDENT OCCURRED				
DESCRIPTION:	Date the Spill occurred or the date re	ported to DNR if actual date u	inknown.		
DATE: ACTION:	10/26/2003 SPILL REPORTED TO DNR				
COMMENTS: DESCRIPTION:	Date the DNR was notified of the Sp	ill incident.			
DATE: ACTION: COMMENTS:	10/27/2003 SPILL CLOSED			1.0777	
DESCRIPTION: will close an activity.	No further action; RP is not required	to conduct NR716 investigat	on. NOTE: This is	the ONLY action	n code that
SPILLER ACTION DESC:	No Action Taken				
		- (Continued on n	ext page -	

Target Property:	GATEWAY E BELOIT WI 53	BLVD 511		JOB: 3	67.18	
			SPILLS			
SEARCH ID: 11	DIST/DIR:	3.45 SW	ELEVATION	: 741	MAP ID:	13
NAME: 360 GRAND ST ADDRESS: 360 GRAND ST BELOIT WI ROCK CONTACT: SOURCE: WI DNR			REV: ID1: ID2: STATU PHONI	3/21/12 04545154 04-54-515 S: CLOSED E:	5438	
SPILLER ACTION COMMENT:						

Target Property:	GATEWAY B BELOIT WI 53			•	JOB: 367.1	8	
			SPILLS				
SEARCH ID: 41	DIST/DIR:	5.12 SW	ELEVATI	ON:	841	MAP ID:	15
NAME: RICHARD A ARMS ADDRESS: 1113 FREDERICK S BELOIT WI ROCK CONTACT:			ID ID ST	EV: 01: 02: FATUS: 1ONE:	3/21/12 0454558309 04-54-558309 CLOSED		
SOURCE: WI DNR							
SITE INFORMATION FID NUMBER: ACTIVITY NAME: START DATE: END DATE: LAGTA ACTION	NONE RICHARE 2012-02-0	9 A ARMSTRON SP 6	ILL				
LAST_ACTION: JURISDICTION: ELIGBLE FOR PECFA FUNDS: DRY CLEANER: CO-CONTAMINATION: AST AT SITE: COMMERCE DATABASE TRAC	NO NO NO						
ACTIVITY COMMENTS *** AUTO-POPULATED FROM S	PILL SERTS SYSTE	M. SPILL ID: 20110)525SC54-1 ***				
CONTACT INFO:							
ROLE: CONTACT NAME:	PROJECT MANA MICHAEL SCHM 3911 FISH HATC FITCHBURG	IOLLER					
ROLE: CONTACT NAME:	PROJECT MANA TED AMMAN 3911 FISH HATC FITCHBURG						
AGENCY ACTION							
DATE: ACTION: COMMENTS: DESCRIPTION:	5/25/2011 SPILL INCIDENT Date the Spill occu	OCCURRED	orted to DNR if act	tual date u	nknown.		
DATE: ACTION: COMMENTS: DESCRIPTION:	5/25/2011 SPILL REPORTE Date the DNR was	D TO DNR s notified of the Spill	incident.				
DATE: ACTION:	2/6/2012 SPILL CLOSED						
				- (Continued on ne	ext page -	

Target Property:	GATEWAY BLVD BELOIT WI 53511	JOB: 3	67.18
		SPILLS	
SEARCH ID: 41	DIST/DIR: 5.12 SW	ELEVATION: 841	MAP ID: 15
AME: RICHARD A ARMS ADDRESS: 1113 FREDERICK S BELOIT WI ROCK CONTACT: GOURCE: WI DNR	STRON SPILL ST	REV: 3/21/12 ID1: 04545583 ID2: 04-54-558 STATUS: CLOSED PHONE: CLOSED	3309
OMMENTS: DESCRIPTION: ill close an activity.	No further action; RP is not required	to conduct NR716 investigation. NOTE: The second seco	his is the ONLY action code that
PILLER ACTION DESC:	Cleanup Method - Excavation		
PILLER ACTION COMMENT	: MINOR RELEASE		

Target Property:	GATEWAY BLVD BELOIT WI 53511		JOB: 367.1	8	
		SPILLS			
SEARCH ID: 18	DIST/DIR: 5.31 NW	ELEVATION:	789	MAP ID:	16
NAME: BEDROCK GRIN ADDRESS: 1105 E L T TOWN JANESVILLE WI ROCK CONTACT: SOURCE: WI DNR	ILINE RD	REV: ID1: ID2: STATUS: PHONE:	3/21/12 0454554194 04-54-554194 CLOSED		
<u>SITE INFORMATION</u>					
FID NUMBER: ACTIVITY NAME: START DATE: END DATE: LAST_ACTION:	NONE BEDROCK GRINDING SPII 2009-09-29	T			
JURISDICTION: ELIGBLE FOR PECFA FUND DRY CLEANER: CO-CONTAMINATION: AST AT SITE: COMMERCE DATABASE TR	NO NO NO				
	SPILL SERTS SYSTEM. SPILL ID: 2009	90529SC54-1 ***			
CONTACT INFO:					
ROLE: CONTACT NAME:	RESPONSIBLE PARTY BEDROCK GRINDING LLC 1105 E LT TOWNLINE RD ATTN: 1 JANESVILLE WI 53545	LAWRENCE LUELTY/ OWN	NER		
ROLE: CONTACT NAME:	PROJECT MANAGER TED AMMAN 3911 FISH HATCHERY RD FITCHBURG				
ROLE: CONTACT NAME:	RESPONSIBLE PARTY BEDROCK GRINDING LLC 3849 E CREEK RD ATTN: LAWRE BELOIT WI 53511	NCE LUELTY/ OWNER			
ROLE: CONTACT NAME:	PROJECT MANAGER MICHAEL SCHMOLLER 3911 FISH HATCHERY RD FITCHBURG				
ROLE: CONTACT NAME:	FORMER PROJECT MANAGER CONSTANTINE TSORIS 3911 FISH HATCHERY RD FITCHBURG WI 53711				
		- (Continued on ne	ext page -	

	GATEWAY BLVD BELOIT WI 53511	J	IOB: 367.13	8	
	SPILL	S			
SEARCH ID: 18	DIST/DIR: 5.31 NW EL	EVATION:	789	MAP ID:	16
NAME: BEDROCK GRINDING ADDRESS: 1105 E L T TOWNLIN JANESVILLE WI 5354 ROCK CONTACT: SOURCE: WI DNR	IE RD	REV: ID1: ID2: STATUS: PHONE:	3/21/12 0454554194 04-54-554194 CLOSED		
AGENCY ACTION					
COMMENTS:	SPILLS QA/QC COMPLETED Date the QA/QC Review of this Spill Activity w	as completed.			
ACTION: COMMENTS:	5/29/2009 SPILL INCIDENT OCCURRED Date the Spill occurred or the date reported to D	NR if actual date u	ıknown.		
ACTION: COMMENTS:	5/29/2009 SPILL REPORTED TO DNR Date the DNR was notified of the Spill incident.				
ACTION: COMMENTS:	9/29/2009 SPILL CLOSED No further action; RP is not required to conduct	NR716 investigatio	on. NOTE: This is	the ONLY action	n code that
SPILLER ACTION DESC:	Cleanup Method - Absorbent				
SPILLER ACTION COMMENT:					
SPILLER ACTION DESC:	Contractor Hired				
SPILLER ACTION COMMENT:	KEY ENVIRONMENTAL				
SPILLER ACTION DESC:	Other				
SPILLER ACTION COMMENT:	MOST WAS CONSUMED IN FIRE				
	Samples Collected				
SPILLER ACTION DESC:	1				

Target Property:	GATEWAY BLVD BELOIT WI 53511		JOB: 367.1	8	
		SPILLS			
SEARCH ID: 29	DIST/DIR: 7.23 NW	ELEVATION:	791	MAP ID:	17
NAME: HWY 51 and DRIFT ADDRESS: HWY 51 and DRIFT BELOIT WI ROCK CONTACT:		REV: ID1: ID2: STATUS: PHONE:	3/21/12 0454443767 04-54-443767 CLOSED		
SOURCE: WI DNR					
SITE INFORMATION FID NUMBER: ACTIVITY NAME: START DATE: END DATE: LAST_ACTION: JURISDICTION: ELIGBLE FOR PECFA FUNDS: DRY CLEANER: CO-CONTAMINATION: AST AT SITE: COMMERCE DATABASE TRAC	NO NO NO				
ACTIVITY COMMENTS SNOWMOBILE ACCIDENT					
CONTACT INFO:					
ROLE: CONTACT NAME:	RP CONTACT/AGENT KEN CONNER				
ROLE: CONTACT NAME:	PROJECT MANAGER TED AMMAN 3911 FISH HATCHERY RD FITCHBURG				
AGENCY ACTION					
DATE: ACTION: COMMENTS: DESCRIPTION:	2/4/2002 SPILL INCIDENT OCCURRED Date the Spill occurred or the date repo	orted to DNR if actual date	unknown.		
DATE: ACTION: COMMENTS: DESCRIPTION:	2/4/2002 SPILL REPORTED TO DNR Date the DNR was notified of the Spill	incident.			
DATE: ACTION:	3/14/2002 SPILL CLOSED				
		- (Continued on n	ext page -	

Target Property:	GATEWAY BLVD BELOIT WI 53511	JOI	B: 367.18	
		SPILLS		
SEARCH ID: 29	DIST/DIR: 7.23 NW	ELEVATION: 791	MAP ID:	17
NAME: HWY 51 and DRIFT ADDRESS: HWY 51 and DRIFT BELOIT WI ROCK CONTACT: SOURCE: WI DNR	WOOD FWOOD	ID1: 04 ID2: 04	/21/12 454443767 4-54-443767 LOSED	
COMMENTS: DESCRIPTION: will close an activity.	No further action; RP is not required	to conduct NR716 investigation. N	OTE: This is the ONLY action	n code that
SPILLER ACTION DESC:	Waste Destination			
SPILLER ACTION COMMENT	:			
SPILLER ACTION DESC:	Cleanup Method - Absorbent			
SPILLER ACTION COMMENT	: oil is frozen, taking 2 yds of dirt			

Target Property:	GATEWAY BLVD BELOIT WI 53511	J	OB: 367.13	8	
		SWL			
SEARCH ID: 52	DIST/DIR: 4.62 SW	ELEVATION:	790	MAP ID:	14
NAME: BEDROCK GRIND ADDRESS: 1105 TOWNLINE I LAPRAIRIE TN W ROCK CONTACT: SOURCE: WI DNR	RD	REV: ID1: ID2: STATUS: PHONE:	10/1/09 154152020 OPERATING		
<u>SITE INFORMATION</u> STATUS: ACTIVITY TYPE:	OPERATING SW STORAGE/TRE.	ATMENT/PROCESSING FACI	ILITY		

Target Proper	ty: GATEWAY BELOIT WI			JOB: 367	.18	
			UST			
SEARCH ID: 62	DIST/DIR	a: 0.23 SW	ELEVATION:	847	MAP ID:	1
NAME: BOUTELLE ADDRESS: UNKNOWN BELOIT WI 5 ROCK CONTACT: SOURCE:			REV: ID1: ID2: STATUS: PHONE:	04-01-99 127938		
TANK ID: 333603 TANK TYPE: CAPACITY: FED REGULATED: OWNER NAME: OWNER ADDRESS:	UST 1000 NO BOUTELLE REALT 120 W GRAND AVE BELOIT WI 53511		UNKNOWN ABANDONED WITHOU'	T PRODUCT		
USER TYPE: FIRE DEPT: LAND OWNER TYPE:	AGRICULTURAL BELOIT PRIVATE					
TANK DESCRIPTI LEAK DETECTION: CORROSION PROTECTIO OVERFILL PROTECTION SPILL CONTAINMENT: WALL TYPE: TANK MATERIAL: STATUS DATE: <u>PIPING DESCRIPT</u> UNDERGROUND PIPING ABOVEGROUND PIPING PIPING TYPE: LEAK DETECTION: CATASTROPHIC LEAK I	ON: N: <u>ION</u> : : DETECTION:	NO NO SINGLE BARE STEEL YES				
CORROSION PROTECTIO WALL TYPE: PIPE MATERIAL: ABOVEGROUND PIPE M		SINGLE				
CAPACITY: FED REGULATED: OWNER NAME: OWNER ADDRESS:	UST 1000 NO BOUTELLE REALT 120 W GRAND AVE BELOIT WI 53511	CONTENTS: TANK STATUS:	LEADED GASOLINE IN USE	>		
USER TYPE: FIRE DEPT: LAND OWNER TYPE:	AGRICULTURAL BELOIT PRIVATE					
TANK DESCRIPTI LEAK DETECTION: CORROSION PROTECTION OVERFILL PROTECTION SPILL CONTAINMENT: WALL TYPE:	ON:	NO NO SINGLE				
····		SHIOLE	-	Continued on	next page -	

Target Proper	ty: GATEWA BELOIT WI			JOB: 367	.18	
			UST			
SEARCH ID: 62	DIST/DII	R: 0.23 SW	ELEVATION:	847	MAP ID:	1
NAME: BOUTELLE ADDRESS: UNKNOWN BELOIT WI 5 ROCK CONTACT: SOURCE:			REV: ID1: ID2: STATUS: PHONE:	04-01-99 127938		
TANK MATERIAL: STATUS DATE:		BARE STEEL				
PIPING DESCRIPT UNDERGROUND PIPING ABOVEGROUND PIPING PIPING TYPE: LEAK DETECTION: CATASTROPHIC LEAK I CORROSION PROTECTION	: : DETECTION:	YES				
WALL TYPE: PIPE MATERIAL:	UN:	SINGLE				
ABOVEGROUND PIPE M	ATERIAL:	<>	<	>		
TANK ID: 333605 TANK TYPE: CAPACITY: FED REGULATED: OWNER NAME: OWNER ADDRESS:	UST 1000 NO BOUTELLE REALT 120 W GRAND AVE BELOIT WI 53511		DIESEL IN USE			
USER TYPE: FIRE DEPT: LAND OWNER TYPE:	AGRICULTURAL BELOIT PRIVATE					
TANK DESCRIPTI LEAK DETECTION: CORROSION PROTECTION OVERFILL PROTECTION SPILL CONTAINMENT: WALL TYPE: TANK MATERIAL: STATUS DATE:	ON:	NO NO SINGLE BARE STEEL				
<u>PIPING DESCRIPT</u> UNDERGROUND PIPING ABOVEGROUND PIPING PIPING TYPE: LEAK DETECTION:	:	YES				
CATASTROPHIC LEAK I CORROSION PROTECTIO WALL TYPE: PIPE MATERIAL: ABOVEGROUND PIPE M	ON: ATERIAL:	SINGLE	<	>		
<u>TANK ID: 333606</u> TANK TYPE: CAPACITY:	UST 500	CONTENTS:	LEADED GASOLINE	Continued on	next page -	

UST SEARCH ID: 62 DIST/DIR: 0.23 SW ELEVATION: 847 MAP ID: 1 NAME: BOUTELLE REALTY ADDRESS: BUTTON BELOT W153511 BELOT W153511 BELOT W153511 BELOT CONTACT: DITERTION CONTACT: DITERTION BELOT W153511 USE THE DEFT: BELOT LAND OWNER TYPE: AGRICULTURAL FIRE DEFT: BELOT LAND OWNER TYPE: PRIVATE TANK DESCRIPTION LEAK DETECTION: NO WALL TYPE: SINGLE STATUS DATE: PIPING DESCRIPTION UNDERGROUND PIPING: YES ABOVEGROUND P	Target Property	GATEWAY BLVD BELOIT WI 53511		JOB: 367	.18	
NAME: BOUTELLE REALTY REV: 04-01-99 ADDRESS: UNKNOWN BELOIT W153511 ROCK STATUS: CONTACT: PHONE: SOURCE: FED REGULATED: NO TANK STATUS: IN USE OWNER NAME: BOUTELLE REALTY OWNER ADDRESS: 120 W GRAND AVE BELOIT W153511 USER TYPE: AGRICULTURAL EIRE DEPT: BELOIT LAND OWNER TYPE: PRIVATE TANK DESCRIPTION LEAK DETECTION: OVERFILL PROTECTION: NO OVERFILL PROTECTION: NO SPILL CONTAINMENT: NO WALL TYPE: SINGLE TANK MATERIAL: BARE STEEL STATUS DATE: PIPING DEPING: YES ABOVEGROUND PIPING: YES ABOVEGROUND PIPING: YES ABOVEGROUND PIPING: SINGLE TATSTROPHIC LEAK DETECTION: CATASTROPHIC LEAK DETECTION: CATASTROPHIC LEAK DETECTION: WALL TYPE: SINGLE PIPING TYPE: YES ABOVEGROUND PIPING: YES ABOVEGROUND PI			UST			
ADDRESS: UNKNOWN BELOIT W1 53511 BD1: 127938 BELOIT W1 53511 BD2: STATUS: CONTACT: STATUS: CONTACT: PHONE: SOURCE: FED REGULATED: NO TANK STATUS: IN USE OWNER NAME: BOUTELLE REALTY OWNER ADDRESS: 120 W GRAND AVE BELOIT W1 53511 USER TYPE: AGRICULTURAL FIRE DEPT: BELOIT LAND OWNER TYPE: PRIVATE TANK DESCRIPTION: LEAK DETECTION: NO SPILL CONTAINMENT: NO SPILL CONTAINMENT: NO WALL TYPE: SINGLE TANK MATERIAL: BARE STEEL STATUS DARES STEEL STATUS STATUS STATUS STEEL STA	SEARCH ID: 62	DIST/DIR: 0.23 SW	ELEVATION:	847	MAP ID:	1
OWNER NAME: BOUTELLE REALTY OWNER ADDRESS: 120 W GRAND AVE BELOIT WI 53511 USER TYPE: AGRICULTURAL FIRE DEPT: BELOIT LAND OWNER TYPE: BELOIT TANK DESCRIPTION: Image: Control of the control of	ADDRESS: UNKNOWN BELOIT WI 53 ROCK CONTACT:		ID1: ID2: STATUS:			
FIRE DEPT: BELOIT LAND OWNER TYPE: PRIVATE TANK DESCRIPTION LEAK DETECTION: CORROSION PROTECTION: OVERFILL PROTECTION: OVERFILL PROTECTION: NO SPILL CONTAINMENT: NO WALL TYPE: NO DIPING DESCRIPTION UNDERGROUND PIPING: PIPING DESCRIPTION UNDERGROUND PIPING: YES ABOVEGROUND PIPING: VES ABOVEGROUND PIPING: VALL TYPE: SINGLE PIPING DESCRIPTION: VALL TYPE: SINGLE PIPIC MATERIAL: SINGLE	OWNER NAME: OWNER ADDRESS:	BOUTELLE REALTY 120 W GRAND AVE	IN USE			
LEAK DETECTION:CORROSION PROTECTION:OVERFILL PROTECTION:NOSPILL CONTAINMENT:NOWALL TYPE:SINGLETANK MATERIAL:BARE STEELSTATUS DATE:PIPING DESCRIPTIONUNDERGROUND PIPING:YESABOVEGROUND PIPING:PIPING TYPE:LEAK DETECTION:CATASTROPHIC LEAK DETECTION:CORROSION PROTECTION:WALL TYPE:SINGLEPIPE MATERIAL:ABOVEGROUND PIPE MATERIAL:	FIRE DEPT:	BELOIT				
UNDERGROUND PIPING: YES ABOVEGROUND PIPING: PIPING TYPE: LEAK DETECTION: CATASTROPHIC LEAK DETECTION: CORROSION PROTECTION: SINGLE WALL TYPE: SINGLE PIPE MATERIAL: ABOVEGROUND PIPE MATERIAL:	LEAK DETECTION: CORROSION PROTECTIO OVERFILL PROTECTION SPILL CONTAINMENT: WALL TYPE: TANK MATERIAL:	N: NO NO SINGLE				
CORROSION PROTECTION: WALL TYPE: SINGLE PIPE MATERIAL: ABOVEGROUND PIPE MATERIAL:	UNDERGROUND PIPING: ABOVEGROUND PIPING: PIPING TYPE: LEAK DETECTION:	YES				
	CORROSION PROTECTIO WALL TYPE: PIPE MATERIAL:	N: SINGLE				

Target Property:	GATEWAY BLVD BELOIT WI 53511		JOB: 367.18	
		UST		
SEARCH ID: 1	DIST/DIR: 0.29 NE	E ELEVATION:	905 MAP ID :	2
NAME: CITY OF BELOIT ADDRESS: 3949 E COLLEY RI BELOIT WI 53511 ROCK CONTACT: SOURCE: WI DC	D	REV: ID1: ID2: STATUS: PHONE:	2/10/12 687290 CLOSED/REMOVED	
SITE INFORMATION				
TOTAL NUMBER OF TANKS:	1			
TANK INFORMATION:				
REG OBJECT ID: FIRE ID: OBJECT TYPE: STATUS DATE: GALLONS: MARKETER: MUNI NAME: OWNER TYPE:	972403 5301 UST 2004-06-18 00:00:00.0 1000 N BELOIT MUNICIPAL	WANG OBJECT ID: CUST ID: TANK STATUS: CONTENT: OCCUPANCY: FED REGULATED: MUNI TYPE:	384842 CLOSED/REMOVED FUEL OIL RESIDENTIAL N CITY	
OWNER:	CITY OF BELOIT 100 STATE ST BELOIT WI 53511			

Target Property:	GATEWAY BLVD BELOIT WI 53511		JOB: 367.18
		UST	
SEARCH ID: 67	DIST/DIR: 0.46 SV	V ELEVATION:	831 MAP ID: 3
NAME: LESTER WALLACE ADDRESS: UNKNOWN BELOIT WI 53511 CONTACT:	3	REV: ID1: ID2: STATUS: PHONE:	2/10/12 104527 ABANDONED W/O PROD
SOURCE: WIDC			
<u>SITE INFORMATION</u> TOTAL NUMBER OF TANKS:	1		
TANK INFORMATION:			
REG OBJECT ID: FIRE ID: OBJECT TYPE: STATUS DATE: GALLONS: MARKETER: MUNI NAME: OWNER TYPE: OWNER:	336084 5310 UST 250 N TURTLE PRIVATE LESTER WALLACE	WANG OBJECT ID: CUST ID: TANK STATUS: CONTENT: OCCUPANCY: FED REGULATED: MUNI TYPE:	531000053 337603 ABANDONED WITHOUT PRODUCT GASOHOL AGRICULTURAL N TOWN
	RTE 1 BELOIT WI 53511		

Target Property:	GATEWAY BLVD BELOIT WI 53511		JOB: 367.18	
		UST		
SEARCH ID: 69	DIST/DIR: 2.13 SW	ELEVATION:	780 MAP ID :	7
NAME: MARIA WATSON ADDRESS: 1637 COLLEY RD BELOIT WI 53511 ROCK CONTACT: SOURCE: WI DC		REV: ID1: ID2: STATUS: PHONE:	2/10/12 752214 CLOSED/REMOVED	
SITE INFORMATION				
FOTAL NUMBER OF TANKS:	1			
TANK INFORMATION:				
REG OBJECT ID: FIRE ID: OBJECT TYPE: STATUS DATE: GALLONS: MARKETER: MUNI NAME: OWNER TYPE:	1244227 5301 UST 2009-07-09 00:00:00.0 600 N BELOIT PRIVATE	WANG OBJECT ID: CUST ID: TANK STATUS: CONTENT: OCCUPANCY: FED REGULATED: MUNI TYPE:	1121223 CLOSED/REMOVED FUEL OIL RESIDENTIAL N CITY	
OWNER:	MARIA WATSON 2669 EDGE HILL AVEN VIRGINIA BEACH VA			

Target Property:	GATEWAY BLVD BELOIT WI 53511		JOB: 367.18	
		UST		
SEARCH ID: 60	DIST/DIR: 2.93 SW	ELEVATION:	742 MAP ID:	11
NAME: BESLY PRODUCTS ADDRESS: UNKNOWN BELOIT WI 53511 CONTACT: SOURCE: WI DC	S CORP	REV: ID1: ID2: STATUS: PHONE:	2/10/12 56782 CLOSED/REMOVED	
<u>TTE INFORMATION</u> COTAL NUMBER OF TANKS:	1			
TANK INFORMATION:				
REG OBJECT ID: FIRE ID: OBJECT TYPE: STATUS DATE: GALLONS: MARKETER: MUNI NAME: OWNER TYPE:	335010 5303 UST 2002-01-23 00:00:00.0 100 N BELOIT PRIVATE	WANG OBJECT ID: CUST ID: TANK STATUS: CONTENT: OCCUPANCY: FED REGULATED: MUNI TYPE:	530300058 282050 CLOSED/REMOVED FUEL OIL RESIDENTIAL N CITY	
DWNER:	BESLY PRODUCTS CC 100 DEARBORN AVE S BELOIT IL 61080			

Target Property:	GATEWAY B BELOIT WI 535		J	JOB: 367.18	
		ENG	CONTROL		
SEARCH ID: 78	DIST/DIR:	NON GC	ELEVATION:		MAP ID:
NAME: REGAL BELOIT-DU ADDRESS: BUSS RD BELOIT WI 53525 ROCK CONTACT: SOURCE: WI DNR	IRST FACILITY		REV: ID1: ID2: STATUS: PHONE:	6/1/10 0254001678 02-54-001678 CLOSED	
SITE INFORMATION					
LAND USE CONTROL:	LAND USE CONT	TROL (LUC) FOR CA	P OVER CONTAMINATE	ED AREA	
FID NUMBER: ACTIVITY NAME: START DATE: END DATE: LAST_ACTION:	154055110 REGAL BI 3/8/1993 07/31/2006 11/15/2006	ELOIT-DURST FACI	LITY		
JURISDICTION: ELIGBLE FOR PECFA FUNDS: DRY CLEANER: CO-CONTAMINATION: AST AT SITE: COMMERCE DATABASE TRAC	DNR-RR NO NO NO XKED: NO				
ACTIVITY COMMENTS					
CONTACT INFO:					
ROLE: CONTACT NAME:	PROJECT MANA JIM KRALICK 3911 FISH HATCI FITCHBURG WI				
AGENCY ACTION					
DATE: ACTION: COMMENTS:	3/8/1993 NOTIFICATION				
DESCRIPTION:	Date the DNR is no	otified of the discover	y of the contamination.		
DATE: ACTION: COMMENTS:	5/28/1993 SITE INVESTIGA	TION WORKPLAN F	RECEIVED (W/OUT FEE)		
DESCRIPTION: degree and extent of contamination.	Date the DNR rece	vives the Site Investiga	tion Workplan. States the o	bjectives of the invest	stigation to determine the
DATE: ACTION: COMMENTS:	6/4/1993 SITE INVESTIGA	TION WORKPLAN A	APPROVED		
			- C	ontinued on nex	t page -

Target Property:	GATEWAY BLVD BELOIT WI 53511	JOB	367.18
	EN	IGCONTROL	
SEARCH ID: 78	DIST/DIR: NON GC	ELEVATION:	MAP ID:
NAME: REGAL BELOIT-DU ADDRESS: BUSS RD BELOIT WI 53525 ROCK CONTACT: SOURCE: WI DNR	JRST FACILITY	ID2: 02-	/10 4001678 54-001678 DSED
DESCRIPTION: the RR Supervisor has designated to		n is approved verbally or in writing by	DNR staff. For state-lead sites and sites
DATE: ACTION: COMMENTS:	10/1/1993 SITE INVESTIGATION WORKPLA	AN RECEIVED (W/OUT FEE)/2	
DESCRIPTION: degree and extent of contamination.	Date the DNR receives the Site Invest	stigation Workplan. States the objectiv	res of the investigation to determine the
DATE: ACTION: COMMENTS:	12/1/1993 SITE INVESTIGATION WORKPLA	AN APPROVED/2	
DESCRIPTION: the RR Supervisor has designated to		n is approved verbally or in writing by	DNR staff. For state-lead sites and sites
DATE: ACTION: COMMENTS:	3/11/1994 STATUS REPORT RECEIVED		
DESCRIPTION:	Date updates on progress are receive	d. Can be 30, 60, 90 days or other int	erval.
DATE: ACTION: COMMENTS:	6/1/1994 SITE INVESTIGATION WORKPLA	AN RECEIVED (W/OUT FEE)/3	
DESCRIPTION: degree and extent of contamination.	Date the DNR receives the Site Invest	stigation Workplan. States the objectiv	ves of the investigation to determine the
DATE: ACTION: COMMENTS:	6/15/1994 SITE INVESTIGATION WORKPLA	AN APPROVED/3	
DESCRIPTION: the RR Supervisor has designated to	• •	n is approved verbally or in writing by	DNR staff. For state-lead sites and sites
DATE: ACTION: COMMENTS:	12/1/1994 SI REPORT RECEIVED (W/OUT F	EE)	
DESCRIPTION: determine degree and extent of conta	Date the DNR receives the Site Invest amination and forming a basis for choose	stigation Report. Provides information sing the appropriate remedial action.	n regarding activities performed to
DATE:	6/1/1995		
		- Contin	ued on next page -

Target Property:	GATEWAY BLVD BELOIT WI 53511		IOB: 367.18
	E	NGCONTROL	
SEARCH ID: 78	DIST/DIR: NON GC	ELEVATION:	MAP ID:
NAME: ADDRESS: BUSS RD BELOIT WI 53525 ROCK CONTACT: SOURCE: WI DNR	URST FACILITY	REV: ID1: ID2: STATUS: PHONE:	6/1/10 0254001678 02-54-001678 CLOSED
ACTION: COMMENTS:	STATUS REPORT RECEIVED/2		
DESCRIPTION:	Date updates on progress are received	ved. Can be 30, 60, 90 days or of	her interval.
DATE: ACTION: COMMENTS:	10/16/1995 REMEDIAL ACTION OPTIONS F	REPORT RECEIVED (W/OUT F	ΈΕ)
DESCRIPTION: stabilize, eliminate threat of dischar	Date the DNR receives the Remedi rged hazardous substances, restore the	al Action Options Report (workg environment to the extent practic	olan). Includes actions to prevent, minimize, cable. Identify and evaluate options
DATE: ACTION: COMMENTS:	10/18/1995 REMEDIAL ACTION OPTIONS F	REPORT NOT APPROVED	
DESCRIPTION:	Date the RP is told to take some of	her action or a modified action fr	om the one being proposed.
DATE: ACTION: COMMENTS:	12/1/1995 REMEDIAL ACTION OPTIONS F	REPORT RECEIVED (W/OUT F	'EE)/2
DESCRIPTION: stabilize, eliminate threat of dischar	Date the DNR receives the Remedi rged hazardous substances, restore the		olan). Includes actions to prevent, minimize, cable. Identify and evaluate options
DATE: ACTION: COMMENTS:	12/6/1995 REMEDIAL ACTION OPTIONS F	REPORT APPROVED	
DESCRIPTION:	Date the Remedial Action Options	Report is approved by DNR.	
DATE: ACTION: COMMENTS:	4/4/1996 CONSTRUCTION DOC REPORT	RECEIVED (W/OUT FEE)	
DESCRIPTION:	Date the DNR receives the report d	locumenting the remedial system	construction.
DATE: ACTION: COMMENTS:	8/5/1999 LONG TERM MONITORING PLA	AN RECEIVED (W/OUT FEE)	
DESCRIPTION: DNR.	Site investigation is complete, the r	remedy is selected, and a plan for	evaluation of the remedy has been sent to
DATE: ACTION:	9/21/1999 LONG TERM MONITORING PLA		antinued on next
		- L	ontinued on next page -

Target Property:	GATEWAY BLVD BELOIT WI 53511	J	IOB: 367.18
	EN	IGCONTROL	
SEARCH ID: 78	DIST/DIR: NON GC	ELEVATION:	MAP ID:
NAME: REGAL BELOIT-D ADDRESS: BUSS RD BELOIT WI 53525 ROCK CONTACT: SOURCE: WI DNR COMMENTS:	DURST FACILITY	REV: ID1: ID2: STATUS: PHONE:	6/1/10 0254001678 02-54-001678 CLOSED
DESCRIPTION:		nedy is selected, and a plan for	evaluation of the remedy has been sent to
DNR. DNR has reviewed the plan	and it is not approved.		
DATE: ACTION: COMMENTS:	5/2/2000 STATUS REPORT RECEIVED		
DESCRIPTION:	Date updates on progress are received	d. Can be 30, 60, 90 days or ot	her interval.
DATE: ACTION: COMMENTS:	8/9/2000 STATUS REPORT RECEIVED/2		
DESCRIPTION:	Date updates on progress are received	d. Can be 30, 60, 90 days or ot	her interval.
DATE: ACTION: COMMENTS:	5/29/2001 STATUS REPORT RECEIVED/5		
DESCRIPTION:	Date updates on progress are received	d. Can be 30, 60, 90 days or ot	her interval.
DATE: ACTION: COMMENTS:	9/17/2002 STATUS REPORT RECEIVED/6		
DESCRIPTION:	Date updates on progress are received	d. Can be 30, 60, 90 days or ot	her interval.
DATE: ACTION: COMMENTS:	9/29/2003 STATUS REPORT RECEIVED/7		
DESCRIPTION:	Date updates on progress are received	d. Can be 30, 60, 90 days or ot	her interval.
DATE: ACTION: COMMENTS:	8/3/2004 PUSH ACTION TAKEN		
DESCRIPTION:	Any action, either written or verbal, t	aken by DNR to get an inactive	e site moving again.
DATE: ACTION: COMMENTS:	2/24/2005 SITE INVESTIGATION WORKPLA	N RECEIVED (W/OUT FEE)/	4
DESCRIPTION:	Date the DNR receives the Site Inves		bijectives of the investigation to determine the <i>ontinued on next page -</i>

Target Property:	GATEWAY BLVD BELOIT WI 53511	J	OB: 367.18
		ENGCONTROL	
SEARCH ID: 78	DIST/DIR: NON GC	ELEVATION:	MAP ID:
NAME: REGAL BELOIT-D ADDRESS: BUSS RD BELOIT WI 53525 ROCK CONTACT: SOURCE: WI DNR	URST FACILITY	REV: ID1: ID2: STATUS: PHONE:	6/1/10 0254001678 02-54-001678 CLOSED
degree and extent of contamination			
DATE: ACTION: COMMENTS:	3/10/2005 SITE INVESTIGATION WORKI	PLAN APPROVED/4	
DESCRIPTION: the RR Supervisor has designated to		plan is approved verbally or in writ	ng by DNR staff. For state-lead sites and sites
DATE: ACTION: COMMENTS:	7/5/2005 STATUS REPORT RECEIVED/	8	
DESCRIPTION:	Date updates on progress are rece	eived. Can be 30, 60, 90 days or ot	her interval.
DATE: ACTION: COMMENTS:	7/27/2005 CLOSURE REVIEW REQUEST	RECEIVED WITH FEE	
DESCRIPTION:	Date the closure review request is	s received and a fee paid for DNR r	eview.
DATE: ACTION: COMMENTS:	9/30/2005 GIS REGISTRY SITE AUTOPOPULATED FROM 700	/710 ACTION ENTRY ON 20-OC	T-05
DESCRIPTION:	Site conditions merit placement of	on GIS registry.	
DATE: ACTION: COMMENTS:	9/30/2005 DATE GROUNDWATER REGI	STRY FEE RECEIVED	
DESCRIPTION:	Date Fee received for Closed Rer	nediation Groundwater Site Registr	у.
DATE: ACTION: COMMENTS:	9/30/2005 DATE SOIL REGISTRY FEE PA	AID	
DESCRIPTION:	Date Fee received for Closed Rer	nediation Soil Site Registry.	
DATE: ACTION: COMMENTS:	7/31/2006 ACTIVITY CLOSED		
DESCRIPTION: activity.	Date the Closure Letter or No Fun	rther Action letter is sent. NOTE: 7	This is the ONLY action code that will close an
		- C	ontinued on next page -

Target Property:	GATEWAY BLVD BELOIT WI 53511	JOB:	367.18
	El	NGCONTROL	
SEARCH ID: 78	DIST/DIR: NON GC	ELEVATION:	MAP ID:
NAME: REGAL BELOIT- ADDRESS: BUSS RD BELOIT WI 53525 ROCK CONTACT: SOURCE: WI DNR	DURST FACILITY	ID2: 02-5	10 4001678 54-001678 DSED
DATE: ACTION: COMMENTS:	7/31/2006 LAND USE CONTROLS REQUIR	ED AT CLOSURE	
DESCRIPTION: public or environment. Property is	Closure letter (cleanup approval) im s listed in DNR s GIS Registry of Closed		atamination does not pose a threat to the 16 this would have required
DATE: ACTION: COMMENTS:	7/31/2006 LAND USE CONTROL (LUC) FOI	R A CAP OVER CONTAMINATED A	REA
DESCRIPTION: soil (direct contact) or to reduce the	Closure was approved with the require movement of residual contamination in		rotect against exposure to contaminated
DATE: ACTION: COMMENTS:	7/31/2006 RESIDUAL SOIL CONTAMINATI	ON AT OR ABOVE RCL OR SSRCL	
DESCRIPTION: Specific Residual Contaminant Le		soil contamination at or above the Res	idual Contamination Level (RCL) or Site
DATE: ACTION: COMMENTS:	7/31/2006 GROUNDWATER AT OR ABOVE	E CH. NR 140 ENFORCEMENT STAN	IDARD
DESCRIPTION: contamination in excess of ch. NR	Closure was approved with a condit tau a condit tau a condit tau a conditional tau a	ion to record this site in the DNR GIS I or a groundwater use restriction was re	
DATE: ACTION: COMMENTS:	11/15/2006 GIS REGISTRY QAQC COMPLET	ED	
DESCRIPTION:	Date and status that this site had QA	AQC completed for GIS registry.	

	ATEWAY BLVD LOIT WI 53511	J	OB: 367.18
		ERNS	
SEARCH ID: 10	DIST/DIR: NON G	ELEVATION:	MAP ID:
NAME: UNION PACIFIC RAILF ADDRESS: UNKNOWN BELOIT WI 53511 ROCK	COAD	REV: ID1: ID2: STATUS:	12/31/07 NRC-841323 RAILROAD NON-RELEASE
CONTACT: SOURCE: NRC		PHONE:	
SITE INFORMATION			
THIS INFORMATION WAS OBTAIN	NED FROM THE NATIO	AL RESPONSE CENTER	
DATE RECEIVED: 12:12:33 AM	7/8/2007 12:05:53	AM	DATE COMPLETE: 7/8/2007
CALL TAKER:		CALL TYPE:	INC
RESPONSIBLE PARTY: PHONE 1: PHONE 2: PHONE 3:			
RESPONSIBLE COMPANY: ORGANIZATION TYPE:	UNKNOWN		
ADDRESS:	XX		
SOURCE:	TELEPHONE		
INCIDENT INFORMATION			
INCIDENT DESCRIPTION: SEVEN	N RAIL CARS CONTAINI	G GRAIN HAVE DERAILED ON AN	NINDUSTRY TRACK.
INCIDENT TYPE: INCIDENT DATE: OCCURRED	RAILROAD NON 7/7/2007 3:40:00		INCIDENT CAUSE: DERAILMENT INCIDENT DATE DESC:
DISTANCE FROM CITY: DIRECTION FROM CITY: LOCATION TOWNSHIP:		DISTANCE UNITS: LOCATION SECTION: LOCATION RANGE:	
AIRCRAFT TYPE: AIRCRAFT ID: AIRCRAFT FUEL CAPACITY UNIT AIRCRAFT FUEL ON BOARD UNIT AIRCRAFT HANGER: ROAD MILE MARKER:		AIRCRAFT MODEL: AIRCRAFT FUEL CAPACITY: AIRCRAFT FUEL ON BOARD: AIRCRAFT SPOT NUMBER: AIRCRAFT RUNWAY NUM: BUILDING ID:	
TYPE OF FIXED OBJECT: GENERATING CAPACITY: NPDES:		POWER GEN FACILITY: TYPE OF FUEL: NPDES COMPLIANCE:	U U
PIPELINE TYPE: PIPELINE ABOVE GROUND: PIPELINE COVERED:	ABOVE U	DOT REGULATED: EXPOSED UNDERWATER: GRADE CROSSING:	U N N
LOCATION SUBDIVISION: TYPE VEHICLE INVOLVED: DEVICE OPERATIONAL:	STATE LINE Y	RAILROAD MILEPOST: CROSSING DEVICE TYPE:	63.97
DOT CROSSING NUMBER: TANK ABOVE GROUND:	ABOVE	BRAKE FAILURE: TRANSPORTABLE CONTAINER	N t: U
		- Ce	ontinued on next page -

Target Property:	GATEWAY BL BELOIT WI 5351			JOB: 367.18
			ERNS	
SEARCH ID: 10	DIST/DIR: N	NON GC	ELEVATION:	MAP ID:
NAME: UNION PACIFIC RA ADDRESS: UNKNOWN BELOIT WI 53511 ROCK CONTACT: SOURCE: NRC	ILROAD		REV: ID1: ID2: STATUS: PHONE:	12/31/07 NRC-841323 RAILROAD NON-RELEASE
TANK REGULATED: TANK ID: CAPACITY OF TANK UNITS: ACTUAL AMOUNT UNITS: PLATFORM LETTER: LOCATION BLOCK ID: DESCRIPTION OF TANK:	U	CAPA ACTU PLATI	REGULATED BY: CITY OF TANK: AL AMOUNT: FORM RIG NAME: TION AREA ID:	
OCSG NUMBER: STATE LEASE NUMBER: BERTH SLIP NUMBER: INITIAL CONT RELEASE NUM: ALLISION: STRUCTURE NAME: AIRBAG DEPLOYED: SERVICE DISRUPT TIME: IRANSIT BUS FLAG: CR END DATE:	N U	PIER I CONT CONT TYPE STRUC DATE SERVI CR BE	NUMBER: DOCK NUMBER: IN RELEASE TYPE: RELEASE PERMIT: OF STRUCTURE: CT OPERATIONAL: NORMAL SERVICE: ICE DISRUPT UNITS: CGIN DATE: IANGE DATE:	U
FIRE INVOLVED: ANY EVACUATIONS: WHO EVACUATED: ANY INJURIES: NUMBER HOSPITALIZED: NUMBER FATALITIES: DAMAGE AMOUNT: AIR CORRIDOR DESC: WATERWAY CLOSED: WATERWAY CLOSURE TIME: ROAD DESC: CLOSURE DIRECTION:	N N N	NUMB RADIU NUMB ANY F ANY D AIR C AIR C WATE ROAD ROAD	EXTINGUISHED: SER EVACUATED: JS OF EVACUATION: SER INJURED: 'ATALITIES: DAMAGES: ORRIDOR CLOSED: LOSURE TIME: RWAY DESC: CLOSED: CLOSURE TIME: R ARTERY:	U N Y N N
IRACK CLOSED: IRACK CLOSURE TIME: MEDIUM DESC: BODY OF WATER: NEAREST RIVER MILE MARK: EST DUR OF RELEASE: IRACK CLOSE DIR: ST AGENCY RPT NUM: WEATHER CONDITIONS: WIND SPEED: WATER SUPPLY CONTAM: SHEEN COLOR: SHEEN COLOR: SHEEN ODOR DESCRIPTION: CURRENT SPEED: WATER TEMPERATURE:		MEDIA PORT (N/A) TRIBU RELEA ST AG OTHE AIR TH WIND SHEEN DIR O WAVE	K DESC: A INTEREST: JTARY OF: ASE SECURED: ASE RATE: ENCY ON SCENE: R AGENCY NOTIFIED: EMPERATURE: DIRECTION: N SIZE: F SHEEN TRAVEL: C CONDITION: ENT DIRECTION:	MAIN TRACK NONE ADDTL MEDIUM INFO: U NONE
DESC OF REMEDIAL ACTION:	IN THE P	PASS I	RAILING THE CARS	
COMMUNITY IMPACT:		WIND	SPEED UNITS: - C	Continued on next page -

SEARCH ID: 10 DIST/DIR: NON GC ELEVATION: MAP ID: NAME: UNION PACIFIC RAILROAD BELOIT WI 53511 REV: 12/31/07 NDRESS: UNKNOWN BELOIT WI 53511 ID2: NRC-841323 NOTACT: STATUS: RAILROAD NON-RELEASE OUNCE: NRC PHONE: MPLOYEE INJURIES: PASSENGER INJURIES: NONE CCUPANT FATALITY: CURRENT SPEED UNITS: NONE MPLOYEE UNITS: TRACK CLOSURE UNITS: NONE HEEN SIZE UNITS: STATE AGENCY NOTIFIED: NONE HEEN SIZE LENGTH: SHEEN SIZE LENGTH UNITS: NONE HEEN SIZE LENGTH: SHEEN SIZE LENGTH UNITS: NONE HEEN SIZE WIDTH: SHEEN SIZE LENGTH UNITS: NONE HEEN SIZE WIDTH: SHEEN SIZE WIDTH UNITS: NONE HEEN SIZE WIDTH: SHEEN SIZE WIDTH UNITS: NONE HEEN SIZE WIDTH: NURATION UNIT: RELEASE RATE UNIT: RELEASE RATE RATE: MOUTIONAL INFO: THE TRACK AND TRAIN DAMAGES WILL EXCEED \$150,000, THE EXACT DAMAGE MOUNT IS UNKNOWN AT THIS TIME. THE TRACK AND TRAIN DAMAGES WILL EXCEED \$150,000, THE EXACT DAMAGE
JDRESS: UNKNOWN BELOIT WI 53511 ROCK IDI: STATUS: NRC-841323 RAILROAD NON-RELEASE OURCE: NRC STATUS: RAILROAD NON-RELEASE OURCE: NRC PHONE: PHONE: OURCE: NRC PASSENGER INJURIES: RAILROAD NON-RELEASE OURCE: NRC PHONE: PHONE: OURCE: NRC CURRENT SPEED UNITS: NONE ICOURDET FATALITY: CURRENT SPEED UNITS: NONE ICOURCE: NRC NONE NONE PEONTS: STATE AGENCY NOTIFIED: NONE IED AGENCY NOTIFIED: NONE NEEN SIZE LENGTH: NONE IELEN SIZE LENGTH: SHEEN SIZE LENGTH: NONE NEEN SIZE LENGTH: NONE IELEN SIZE LENGTH: SHEEN SIZE WIDTH UNITS: HEEN SIZE WIDTH: NONE NONE IFSHORE: N DURATION UNIT: RELEASE RATE UNIT: RELEASE RATE RATE: NOUNT IS UNKNOWN AT THIS TIME. IATERIAL INFORMATION THE TRACK AND TRAIN DAMAGES WILL EXCEED \$150,000, THE EXACT DAMAGE NOUNT IS UNKNOWN AT THIS TIME. NONE IATERIAL INFORMATION THE TRACK AND TRAIK SPEED: UNION PACIFIC RAILROAD
MPLOYEE INJURIES: PASSENGER INJURIES: OCCUPANT FATALITY: CURRENT SPEED UNITS: NOAD CLOSURE UNITS: TRACK CLOSURE UNITS: NOAD CLOSURE UNITS: STATE AGENCY NOTIFIED: NONE NEAREST RIVER MILE MARK: HEEN SIZE UNITS: SHEEN SIZE LENGTH ED AGENCY NOTIFIED: NONE NONE NEAREST RIVER MILE MARK: HEEN SIZE LENGTH: SHEEN SIZE UNITS: PFSHORE: N DURATION UNIT: SHEEN SIZE WIDTH UNITS: VERLEASE RATE UNIT: N BADDITIONAL INFO: THE TRACK AND TRAIN DAMAGES WILL EXCEED \$150,000, THE EXACT DAMAGE MOUNT IS UNKNOWN AT THIS TIME. THE TRACK AND TRAIN DAMAGES WILL EXCEED \$150,000, THE EXACT DAMAGE MOUNT IS UNKNOWN AT THIS TIME. THE TRACK AND TRAIN DAMAGES WILL EXCEED \$150,000, THE EXACT DAMAGE MOUNT IS UNKNOWN AT THIS TIME. THE TRACK SAND TRAIN DAMAGES WILL EXCEED \$150,000, THE EXACT DAMAGE MOBILE DETAILS INFORMATION THE TRACK SAND TRAIN DAMAGES WILL EXCEED \$150,000, THE EXACT DAMAGE MOUNT IS UNKNOWN AT THIS TIME. THE TRACK SPEED: RAIN INFORMATION TRAIN SIZE LENGTH TRACK SPEED: RAIN INFORMATION TRACK SPEED: TRAIN DIRECTION: <
MOUNT IS UNKNOWN AT THIS TIME. AATERIAL INFORMATION THER MATERIAL INFORMATION MOBILE DETAILS INFORMATION RAIN INFORMATION RAIN INFORMATION RAIN NAME/NUMBER: YJA71-07 RAILROAD NAME: UNION PACIFIC RAILROAD RAIN TYPE: FREIGHT TRACK SPEED: RAIN SPEED: TRAIN DIRECTION: UMBER OF LOCOMOTIVES: 1 NUMBER OF CARS: UMBER DERAILED: 7 NON COMPLIANCE WITH HAZMAT: N
MATERIAL INFORMATION DTHER MATERIAL INFORMATION MOBILE DETAILS INFORMATION RAIN INFORMATION RAIN INFORMATION RAIN NAME/NUMBER: YJA71-07 RAIN NAME/NUMBER: YJA71-07 RAIN TYPE: FREIGHT RAIN SPEED: TRAIN DIRECTION: WIMBER OF LOCOMOTIVES: 1 NUMBER OF CARS: NUMBER DERAILED: 7 NON COMPLIANCE WITH HAZMAT: N
NUMBER DERAILED: 7 NON COMPLIANCE WITH HAZMAT: N
'ESSEL INFORMATION

Target Property:GATEWAY BLVD BELOIT WI 53511)]	JOB: 367.18			
		ERNS				
SEARCH ID: 8 D	IST/DIR: NO	N GC ELEVATION:	MAP ID:			
NAME: I90 EXIT 183 AT THE CI ADDRESS: UNKNOWN BELOIT WI ROCK	TGO TRUCKSTOP	REV: ID1: ID2: STATUS:	12/31/04 NRC-717175 MOBILE			
CONTACT: RICHARD STILL SOURCE: NRC		PHONE:	5018405110			
SITE INFORMATION						
THIS INFORMATION WAS OBTAIN	ED FROM THE NA	ATIONAL RESPONSE CENTER				
DATE RECEIVED: 3/27/2004 12:16:51 PM	3/27/2004 12	2:13:15 PM	DATE COMPLETE:			
CALL TAKER:	JLC2872	CALL TYPE:	INC			
RESPONSIBLE PARTY: PHONE 1: PHONE 2: PHONE 3:	RICHARD S 5018405110					
RESPONSIBLE COMPANY: ORGANIZATION TYPE:		FED-EX FREIGHT PRIVATE ENTERPRISE				
ADDRESS:		1805 EAST 23RD ST LITTLE ROCK AR 72206				
SOURCE:	TELEPHON	E				
INCIDENT INFORMATION						
INCIDENT DESCRIPTION: THE MA	ATERIAL RELEASE	ED OUT OF THE SADDLE TANK OF A TR	RUCK			
INCIDENT TYPE: INCIDENT DATE: OCCURRED DISTANCE FROM CITY:	MOBILE 3/27/2004 7:0	INCIDENT CAUSE: 00:00 AM DISTANCE UNITS:	EQUIPMENT FAILURE INCIDENT DATE DESC:			
DIRECTION FROM CITY: LOCATION TOWNSHIP:		LOCATION SECTION: LOCATION RANGE:				
AIRCRAFT TYPE: AIRCRAFT ID: AIRCRAFT FUEL CAPACITY UNITS AIRCRAFT FUEL ON BOARD UNITS AIRCRAFT HANGER: ROAD MILE MARKER:		AIRCRAFT MODEL: AIRCRAFT FUEL CAPACITY: AIRCRAFT FUEL ON BOARD: AIRCRAFT SPOT NUMBER: AIRCRAFT RUNWAY NUM: BUILDING ID:				
TYPE OF FIXED OBJECT: GENERATING CAPACITY: NPDES:		POWER GEN FACILITY: TYPE OF FUEL: NPDES COMPLIANCE:	U U			
PIPELINE TYPE: PIPELINE ABOVE GROUND:	ABOVE	DOT REGULATED: EXPOSED UNDERWATER:	U N			
PIPELINE ABOVE GROUND: PIPELINE COVERED: LOCATION SUBDIVISION:	U ABOVE	EXPOSED UNDERWATER: GRADE CROSSING: RAILROAD MILEPOST:	N N			
TYPE VEHICLE INVOLVED: DEVICE OPERATIONAL:	Y	CROSSING DEVICE TYPE:				
DOT CROSSING NUMBER: TANK ABOVE GROUND:	ABOVE	BRAKE FAILURE: TRANSPORTABLE CONTAINE	N 8: U			

Target Property:	GATEWAY BLVD BELOIT WI 53511		JOB: 367.18
		ERNS	
SEARCH ID: 8	DIST/DIR: NON	GC ELEVATION :	MAP ID:
NAME: I90 EXIT 183 AT THI ADDRESS: UNKNOWN BELOIT WI ROCK CONTACT: RICHARD STILL SOURCE: NRC	E CITGO TRUCKSTOP	REV: ID1: ID2: STATUS: PHONE:	12/31/04 NRC-717175 MOBILE 5018405110
TANK REGULATED: TANK ID: CAPACITY OF TANK UNITS: ACTUAL AMOUNT UNITS: PLATFORM LETTER: LOCATION BLOCK ID:	U	TANK REGULATED BY: CAPACITY OF TANK: ACTUAL AMOUNT: PLATFORM RIG NAME: LOCATION AREA ID:	
DESCRIPTION OF TANK: OCSG NUMBER: STATE LEASE NUMBER: BERTH SLIP NUMBER: INITIAL CONT RELEASE NUM: ALLISION: STRUCTURE NAME: AIRBAG DEPLOYED: SERVICE DISRUPT TIME: TRANSIT BUS FLAG: CR END DATE:	Ν	OCSP NUMBER: PIER DOCK NUMBER: CONTIN RELEASE TYPE: CONT RELEASE PERMIT: TYPE OF STRUCTURE: STRUCT OPERATIONAL: DATE NORMAL SERVICE: SERVICE DISRUPT UNITS: CR BEGIN DATE: CR CHANGE DATE:	U
FIRE INVOLVED: ANY EVACUATIONS: WHO EVACUATED: ANY INJURIES: NUMBER HOSPITALIZED: NUMBER FATALITIES: DAMAGE AMOUNT: AIR CORRIDOR DESC: WATERWAY CLOSED: WATERWAY CLOSURE TIME: ROAD DESC: CLOSURE DIRECTION:	N N N	FIRE EXTINGUISHED: NUMBER EVACUATED: RADIUS OF EVACUATION: NUMBER INJURED: ANY FATALITIES: ANY DAMAGES: AIR CORRIDOR CLOSED: AIR CLOSURE TIME: WATERWAY DESC: ROAD CLOSED: ROAD CLOSURE TIME: MAJOR ARTERY:	U N N N
TRACK CLOSED: TRACK CLOSURE TIME: MEDIUM DESC:	N LAND	TRACK DESC: MEDIA INTEREST: ADDTL MEDIUM INFO:	NONE PAVEMENT AND SHOULDER OF THE
ROAD BODY OF WATER: NEAREST RIVER MILE MARK: EST DUR OF RELEASE: TRACK CLOSE DIR: ST AGENCY RPT NUM: WEATHER CONDITIONS: WIND SPEED: WATER SUPPLY CONTAM: SHEEN COLOR: SHEEN ODOR DESCRIPTION: CURRENT SPEED: WATER TEMPERATURE:	NO UNKNOWN U	TRIBUTARY OF: RELEASE SECURED: RELEASE RATE: ST AGENCY ON SCENE: OTHER AGENCY NOTIFIED: AIR TEMPERATURE: WIND DIRECTION: SHEEN SIZE: DIR OF SHEEN TRAVEL: WAVE CONDITION: CURRENT DIRECTION:	Y NO
DESC OF REMEDIAL ACTION:	RESPONSE T	EAM IS ON SITE, SORBENTS DEPLOY	YED SOIL IS BEING REMIDIATED
EMPL FATALITY:		PASS FATALITY:	Continued on next page -

Target Property:

GATEWAY BLVD BELOIT WI 53511

JOB: 367.18

			ERNS	
SEARCH ID: 8	DIST/DIR:	NON GC	ELEVATION:	MAP ID:
NAME: 190 EXIT 183 AT THE C ADDRESS: UNKNOWN BELOIT WI ROCK CONTACT: RICHARD STILL SOURCE: NRC	ITGO TRUCKS	ГОР	REV: ID1: ID2: STATUS: PHONE:	12/31/04 NRC-717175 MOBILE 5018405110
COMMUNITY IMPACT: EMPLOYEE INJURIES: OCCUPANT FATALITY: ROAD CLOSURE UNITS: SHEEN SIZE UNITS: FED AGENCY NOTIFIED: SHEEN SIZE LENGTH: SHEEN SIZE WIDTH: OFFSHORE: RELEASE RATE UNIT: ADDITIONAL INFO:	N NO N THE C	PASSEN CURRE TRACK STATE NEARE SHEEN SHEEN DURAT RELEA	SPEED UNITS: NGER INJURIES: NT SPEED UNITS: CLOSURE UNITS: AGENCY NOTIFIED: ST RIVER MILE MARK: SIZE LENGTH UNITS: SIZE WIDTH UNITS: ION UNIT: SE RATE RATE: DITIONAL INFORMATION	NO
	THEC	ALLER HAS NO AD	DITIONAL INFORMATION	
MATERIAL INFORMATION CHRIS CODE: UN NUMBER:	OTD		UMBER: ED WATER:	000000-00-0 NO
NAME OF MATERIAL: AMOUNT OF MATERIAL: AMOUNT IN WATER:		JEL: NO. 2-D LON(S)		
OTHER MATERIAL INFORMATIC	<u>N</u> 4810		ER NUMBER:	
VEHICLE FUEL CAPACITY: AMOUNT OF CARGO ON BOARD: CARRIER LICENSED: MOBILE TYPE: VEHICLE MAKE:	U TRACI	HAZMA NONCO OR TRAILER TRUC) CAPACITY: AT CARRIER: DMPLIANCE WITH HAZM CK LE MODEL:	U IAT: U VEHICLE YEAR:
MOBILE DETAILS INFORMATION TRAIN INFORMATION	I			
VESSEL INFORMATION				

Target Property:	GATEWAY B BELOIT WI 535			JOB: 367.1	8
]	ERNS		
SEARCH ID: 6	DIST/DIR:	NON GC	ELEVATION	1:	MAP ID:
NAME: ADDRESS: CP RAIL SYSTEM UNKNOWN BELOIT WI 53511 ROCK CONTACT: SOURCE: EPA			REV: ID1: ID2: STATU PHON		
<u>SPILL INFORMATION</u> DATE OF SPILL:	6/29/95	TIME OF SPILI	L: 1430		
PRODUCT RELEASED (1): QUANTITY (1): UNITS (1): PRODUCT RELEASED (2): QUANTITY (2): UNITS (2):	HYDRAULIC OIL 15 GAL				
PRODUCT RELEASED (3): QUANTITY (3): UNITS (3):					
MEDIUM/MEDIA AFFECTED AIR: LAND: WATER: WATERBODY AFFECTED BY F	NO YES NO RELEASE:	GROUNDWATI FIXED FACILI OTHER: BALLAST			
CAUSE OF RELEASE DUMPING: NATURAL PHENOMENON: OTHER CAUSE: UNKNOWN:	NO NO NO NO	EQUIPMENT F OPERATOR EF TRANSP. ACCI	ROR:	NO NO NO	
RELEASE DETECTION: HYDR	SECURED O-SPIKING MACHI NOTIFY: STATE	NE - LEAK FROM U	NKNOWN SOURCE	E ON MACHINE	
DISCHARGER INFORMATION DISCHARGER ID: TYPE OF DISCHARGER: NAME OF DISCHARGER: ADDRESS:	444153 PRIVATE ENTER CP RAIL SYSTEM 433 WEST ST PAU MILWAUKEE WI	I JL AVENUE	DUN and BRA	ADSTREET :	

Target Property:	GATEWAY E BELOIT WI 53			J	IOB: 367.18
			ERNS		
SEARCH ID: 5	DIST/DIR:	NON GC	ELEVA	ATION:	MAP ID:
NAME: ABC SUPPLIES ADDRESS: GRAND AVE BELOIT WI 53511 ROCK				REV: ID1: ID2: STATUS:	2/29/92 255541 FIXED FACILITY
CONTACT: SOURCE: EPA				PHONE:	
SPILL INFORMATION DATE OF SPILL:	2/29/92	TIME OF SI	PILL: 0400		
PRODUCT RELEASED (1): QUANTITY (1): UNITS (1):	WATER CUTOFI 0 UNK	7			
PRODUCT RELEASED (2): QUANTITY (2): UNITS (2):	LAP SEALANT(I 0 UNK	BLACK)			
PRODUCT RELEASED (3): QUANTITY (3): UNITS (3):	BLACK SPLICE 0 UNK	CEMENT			
MEDIUM/MEDIA AFFECTED AIR: LAND: WATER: WATERBODY AFFECTED BY I	NO NO NO RELEASE:	GROUNDW FIXED FAC OTHER: UNK			
CAUSE OF RELEASE					
DUMPING: NATURAL PHENOMENON: OTHER CAUSE: UNKNOWN:	NO NO NO NO	EQUIPMEN OPERATOR TRANSP. A		N	10 10 10
RELEASE DETECTION: WARE		TO UNKNOWN (CAUSE	ALATION, STO	DRM SEWER AT THE FACILITY MAY
DISCHARGER INFORMATION DISCHARGER ID: TYPE OF DISCHARGER: NAME OF DISCHARGER: ADDRESS:	255541 PRIVATE ENTEI ABC SUPPLIES GRAND AVE BELOIT WI	RPRISE	DUN a	and BRADSTI	REET :

		JOB: 367.18
	ERNS	
DIST/DIR: NON	GC ELEVATION:	MAP ID:
EST BOUND	REV: ID1: ID2: STATUS: PHONE:	12/31/05 NRC-771954 MOBILE
NED FROM THE NAT	IONAL RESPONSE CENTER	
9/9/2005 2:49:5 REC7955	55 PM CALL TYPE:	DATE COMPLETE: 9/9/2005 INC
N/A		
JOLIET IL		
TELEPHONE		
MMABLE RESIN MAT	ERIAL HAS SPILLED INSIDE OF A T	RAILER AND ONTO THE ASPHALT FROM A
MOBILE 9/9/2005 10:30	INCIDENT CAUSE: :00 AM	EQUIPMENT FAILURE INCIDENT DATE DESC:
	DISTANCE UNITS: LOCATION SECTION: LOCATION RANGE:	
	AIRCRAFT MODEL: AIRCRAFT FUEL CAPACITY: AIRCRAFT FUEL ON BOARD: AIRCRAFT SPOT NUMBER: AIRCRAFT RUNWAY NUM: BUILDING ID: POWER GEN FACILITY: TYPE OF FUEL: NPDES COMPLIANCE: DOT REGULATED: EXPOSED UNDERWATER: GRADE CROSSING: RAILROAD MILEPOST: CROSSING DEVICE TYPE:	
	BRAKE FAILURE:	Ν
	EST BOUND NED FROM THE NAT 9/9/2005 2:49:5 REC7955 N/A USF HOLLANI PRIVATE ENT JOLIET IL TELEPHONE MMMABLE RESIN MAT MOBILE 9/9/2005 10:30 FS: TS: ABOVE U	ELOIT WI 53511 EINITYDIR: NON GC ELEVATION: DIST/DIR: NON GC ELEVATION: DIST/DIR: NON GC ELEVATION: EST BOUND REV: IDI: DIST/DIR: NON GC ELEVATION: PHONE: DIST: STATUS: N/A REC7955 CALL TYPE: N/A VSF HOLLAND PRIVATE ENTERPRISE JOLIET IL TELEPHONE JOLIET IL TELEPHONE DISTANCE UNITS: LOCATION SECTION: MMABLE RESIN MATERIAL HAS SPILLED INSIDE OF A T MOBILE INCIDENT CAUSE: 9/9/2005 10:30:00 AM DISTANCE UNITS: LOCATION SECTION: STS: AIRCRAFT FUEL CAPACITY: AIRCRAFT FUEL CAPACITY: TY Y OF FUNDERWATER: POWER GEN FACILITY:

	BELOIT WI 53511	_	JOB: 367.18
		ERNS	
SEARCH ID: 9	DIST/DIR: NON	GC ELEVATION:	MAP ID:
AME: ROUTE 39 AND I-5 ADDRESS: 39/I-90 WEST BELOIT WI ROCK CONTACT: N/A OURCE: NRC	00 WEST BOUND	REV: ID1: ID2: STATUS: PHONE:	12/31/05 NRC-771954 MOBILE
ANK ABOVE GROUND: ANK REGULATED: ANK ID: ANK ID: CAPACITY OF TANK UNITS: CTUAL AMOUNT UNITS: LATFORM LETTER: OCATION BLOCK ID: DESCRIPTION OF TANK:	ABOVE U	TRANSPORTABLE CONTAINED TANK REGULATED BY: CAPACITY OF TANK: ACTUAL AMOUNT: PLATFORM RIG NAME: LOCATION AREA ID:	R: U
DCSG NUMBER: TATE LEASE NUMBER: ERTH SLIP NUMBER: NITIAL CONT RELEASE NUM LLISION: TRUCTURE NAME: IRBAG DEPLOYED: ERVICE DISRUPT TIME: 'RANSIT BUS FLAG: 'R END DATE:	1: N	OCSP NUMBER: PIER DOCK NUMBER: CONTIN RELEASE TYPE: CONT RELEASE PERMIT: TYPE OF STRUCTURE: STRUCT OPERATIONAL: DATE NORMAL SERVICE: SERVICE DISRUPT UNITS: CR BEGIN DATE: CR CHANGE DATE:	U
IRE INVOLVED: NY EVACUATIONS: WHO EVACUATED: NY INJURIES: IUMBER HOSPITALIZED: IUMBER FATALITIES: DAMAGE AMOUNT: IR CORRIDOR DESC: VATERWAY CLOSED: VATERWAY CLOSURE TIME GOAD DESC: CLOSURE DIRECTION:	N Y EVERYONE N	FIRE EXTINGUISHED: NUMBER EVACUATED: RADIUS OF EVACUATION: NUMBER INJURED: ANY FATALITIES: ANY DAMAGES: AIR CORRIDOR CLOSED: AIR CLOSURE TIME: WATERWAY DESC: ROAD CLOSED: ROAD CLOSURE TIME: MAJOR ARTERY:	U N N N
RACK CLOSED: RACK CLOSURE TIME: MEDIUM DESC: ODY OF WATER: EAREST RIVER MILE MARK ST DUR OF RELEASE: RACK CLOSE DIR: T AGENCY RPT NUM: VEATHER CONDITIONS: VIND SPEED: VATER SUPPLY CONTAM: HEEN COLOR: HEEN ODOR DESCRIPTION: CURRENT SPEED: VATER TEMPERATURE:	CLEAR U	TRACK DESC: MEDIA INTEREST: ADDTL MEDIUM INFO: TRIBUTARY OF: RELEASE SECURED: RELEASE RATE: ST AGENCY ON SCENE: OTHER AGENCY NOTIFIED: AIR TEMPERATURE: WIND DIRECTION: SHEEN SIZE: DIR OF SHEEN TRAVEL: WAVE CONDITION: CURRENT DIRECTION:	NONE INSIDE OF TRAILER>ASPHALT Y
DESC OF REMEDIAL ACTION	: ISOLATED THE	E AREA / CLEAN UP CREW ON-SITE	
CMPL FATALITY:		PASS FATALITY:	ontinued on next page -

		ERNS	
SEARCH ID: 9	DIST/DIR: NON	GC ELEVATION:	MAP ID:
NAME: ROUTE 39 AND I-9 ADDRESS: 39/I-90 WEST BELOIT WI ROCK CONTACT: N/A	0 WEST BOUND	REV: ID1: ID2: STATUS: PHONE:	12/31/05 NRC-771954 MOBILE
SOURCE: NRC COMMUNITY IMPACT: EMPLOYEE INJURIES: OCCUPANT FATALITY: ROAD CLOSURE UNITS: SHEEN SIZE UNITS: FED AGENCY NOTIFIED: SHEEN SIZE LENGTH: SHEEN SIZE WIDTH: DFFSHORE: RELEASE RATE UNIT:	N	WIND SPEED UNITS: PASSENGER INJURIES: CURRENT SPEED UNITS: TRACK CLOSURE UNITS: STATE AGENCY NOTIFIED: NEAREST RIVER MILE MARK: SHEEN SIZE LENGTH UNITS: SHEEN SIZE WIDTH UNITS: DURATION UNIT: RELEASE RATE RATE:	
ADDITIONAL INFO: THE RELEASE.	AN UNKNOW	'N AMOUNT OF PEOPLE FROM THE RE	ESTSTOP WERE EVACUATED DUE TO
MATERIAL INFORMATION CHRIS CODE: JN NUMBER: NAME OF MATERIAL: AMOUNT OF MATERIAL: AMOUNT IN WATER:	NCC FLAMMABLE 6 GALLON(S)	CASE NUMBER: REACHED WATER: RESIN MATERIAL (UN NUMBER 1866	000000-00-0 NO
DTHER MATERIAL INFORMA /EHICLE NUMBER: /EHICLE FUEL CAPACITY: AMOUNT OF CARGO ON BOAJ CARRIER LICENSED: MOBILE TYPE: /EHICLE MAKE:	N/A RD: Y	TRAILER NUMBER: CARGO CAPACITY: HAZMAT CARRIER: NONCOMPLIANCE WITH HAZM AILER TRUCK VEHICLE MODEL:	Y IAT: U VEHICLE YEAR:
MOBILE DETAILS INFORMAT	ION		
TRAIN INFORMATION			
VESSEL INFORMATION			

Target Property:	GATEWAY E BELOIT WI 53			J	OB: 367.1	8
		INS	STCONTROL			
SEARCH ID: 79	DIST/DIR:	NON GC	ELEVATI	ON:		MAP ID:
NAME: REGAL BELOIT-DU BUSS RD BELOIT WI 53525 ROCK CONTACT: SOURCE: WI DNR	RST FACILITY		ID ID ST		6/1/10 0254001678 02-54-001678 CLOSED	
SITE INFORMATION						
LAND USE CONTROL:	LAND USE CON	TROLS REQUIRE	ED AT CLOSURE			
FID NUMBER: ACTIVITY NAME: START DATE: END DATE: LAST_ACTION:	15405511 REGAL B 3/8/1993 07/31/200 11/15/200	ELOIT-DURST FA	ACILITY			
JURISDICTION: ELIGBLE FOR PECFA FUNDS: DRY CLEANER: CO-CONTAMINATION: AST AT SITE: COMMERCE DATABASE TRAC	DNR-RR NO NO NO KED: NO					
ACTIVITY COMMENTS						
CONTACT INFO:						
ROLE: CONTACT NAME:	PROJECT MANA JIM KRALICK 3911 FISH HATC FITCHBURG WI	CHERY RD				
AGENCY ACTION						
DATE: ACTION: COMMENTS:	3/8/1993 NOTIFICATION					
DESCRIPTION:	Date the DNR is r	notified of the disco	overy of the contamir	nation.		
DATE: ACTION: COMMENTS:	5/28/1993 SITE INVESTIGA	ATION WORKPLA	AN RECEIVED (W/C	OUT FEE)		
DESCRIPTION: degree and extent of contamination.	Date the DNR rec	eives the Site Inves	stigation Workplan. S	States the o	bjectives of the in	vestigation to determine the
DATE: ACTION: COMMENTS:	6/4/1993 SITE INVESTIGA	ATION WORKPLA	AN APPROVED			
				- Ce	ontinued on no	ext page -

Target Property:	GATEWAY E BELOIT WI 53			IOB: 367.1	8
		IN	STCONTROL		
SEARCH ID: 79	DIST/DIR:	NON GC	ELEVATION:		MAP ID:
NAME: REGAL BELOIT-DU ADDRESS: BUSS RD BELOIT WI 53525 ROCK CONTACT: SOURCE: WI DNR	JRST FACILITY		REV: ID1: ID2: STATUS: PHONE:	6/1/10 0254001678 02-54-001678 CLOSED	
DESCRIPTION: the RR Supervisor has designated to			n is approved verbally or in writ	ing by DNR staff.	For state-lead sites and sites
DATE: ACTION: COMMENTS:	10/1/1993 SITE INVESTIGA	TION WORKPLA	AN RECEIVED (W/OUT FEE)/	2	
DESCRIPTION: degree and extent of contamination.	Date the DNR rec	eives the Site Inves	stigation Workplan. States the o	bjectives of the in	vestigation to determine the
DATE: ACTION: COMMENTS:	12/1/1993 SITE INVESTIGA	ATION WORKPLA	AN APPROVED/2		
DESCRIPTION: the RR Supervisor has designated to			n is approved verbally or in writ	ing by DNR staff.	For state-lead sites and sites
DATE: ACTION: COMMENTS:	3/11/1994 STATUS REPOR	Γ RECEIVED			
DESCRIPTION:	Date updates on p	rogress are receive	ed. Can be 30, 60, 90 days or ot	her interval.	
DATE: ACTION: COMMENTS:	6/1/1994 SITE INVESTIGA	TION WORKPLA	AN RECEIVED (W/OUT FEE)/	3	
DESCRIPTION: degree and extent of contamination.	Date the DNR rec	eives the Site Inves	stigation Workplan. States the o	bjectives of the in	vestigation to determine the
DATE: ACTION: COMMENTS:	6/15/1994 SITE INVESTIGA	ATION WORKPLA	AN APPROVED/3		
DESCRIPTION: the RR Supervisor has designated to		•	n is approved verbally or in writ	ing by DNR staff.	For state-lead sites and sites
DATE: ACTION: COMMENTS:	12/1/1994 SI REPORT REC	EIVED (W/OUT F	ΈΕ)		
DESCRIPTION: determine degree and extent of conta			stigation Report. Provides info sing the appropriate remedial a		activities performed to
DATE:	6/1/1995				
			- C	ontinued on n	ext page -

Target Property:GATEWAY BLVDBELOIT WI 53511		JOB: 367.18				
		INS	STCONTROL			
SEARCH ID: 79	DIST/DIR: N	ION GC	ELEVATION:	MAP ID:		
NAME: REGAL BELOIT-D ADDRESS: BUSS RD BELOIT WI 53525 ROCK CONTACT: SOURCE: WI DNR	URST FACILITY		REV: ID1: ID2: STATUS PHONE			
ACTION: COMMENTS:	STATUS REPORT F	RECEIVED/2				
DESCRIPTION:	Date updates on prog	gress are received	d. Can be 30, 60, 90 days	or other interval.		
DATE: ACTION: COMMENTS:	10/16/1995 REMEDIAL ACTIO	N OPTIONS RE	PORT RECEIVED (W/OU	UT FEE)		
DESCRIPTION: stabilize, eliminate threat of dischar				orkplan). Includes actions to prevent, minimize, acticable. Identify and evaluate options		
DATE: ACTION: COMMENTS:	10/18/1995 REMEDIAL ACTIO	N OPTIONS RE	PORT NOT APPROVED			
DESCRIPTION:	Date the RP is told to	Date the RP is told to take some other action or a modified action from the one being proposed.				
DATE: ACTION: COMMENTS:	12/1/1995 REMEDIAL ACTION OPTIONS REPORT RECEIVED (W/OUT FEE)/2					
DESCRIPTION: stabilize, eliminate threat of dischar				orkplan). Includes actions to prevent, minimize, acticable. Identify and evaluate options		
DATE: ACTION: COMMENTS:	12/6/1995 REMEDIAL ACTIO	N OPTIONS RE	PORT APPROVED			
DESCRIPTION:	Date the Remedial A	ction Options R	eport is approved by DNR.			
DATE: ACTION: COMMENTS:	4/4/1996 CONSTRUCTION E	OOC REPORT R	ECEIVED (W/OUT FEE)			
DESCRIPTION:	Date the DNR receiv	Date the DNR receives the report documenting the remedial system construction.				
DATE: ACTION: COMMENTS:	8/5/1999 LONG TERM MONITORING PLAN RECEIVED (W/OUT FEE)					
DESCRIPTION: DNR.	Site investigation is c	complete, the rer	nedy is selected, and a plan	n for evaluation of the remedy has been sent to		
DATE: ACTION:	9/21/1999 LONG TERM MON	ITORING PLAN				
				- Continued on next page -		

Target Property:	GATEWAY BLVD BELOIT WI 53511	J	JOB: 367.18				
	INS	STCONTROL					
SEARCH ID: 79	DIST/DIR: NON GC	ELEVATION:	MAP ID:				
NAME: REGAL BELOIT-D ADDRESS: BUSS RD BELOIT WI 53525 ROCK CONTACT: SOURCE: WI DNR	URST FACILITY	REV: ID1: ID2: STATUS: PHONE:	6/1/10 0254001678 02-54-001678 CLOSED				
COMMENTS:							
DESCRIPTION: DNR. DNR has reviewed the plan		nedy is selected, and a plan for	evaluation of the remedy has been sent to				
DATE: ACTION: COMMENTS:	5/2/2000 STATUS REPORT RECEIVED						
DESCRIPTION:	Date updates on progress are received	. Can be 30, 60, 90 days or ot	her interval.				
DATE: ACTION: COMMENTS:	8/9/2000 STATUS REPORT RECEIVED/2						
DESCRIPTION:	Date updates on progress are received	Date updates on progress are received. Can be 30, 60, 90 days or other interval.					
DATE: ACTION: COMMENTS:	5/29/2001 STATUS REPORT RECEIVED/5						
DESCRIPTION:	Date updates on progress are received	. Can be 30, 60, 90 days or ot	her interval.				
DATE: ACTION: COMMENTS:	9/17/2002 STATUS REPORT RECEIVED/6						
DESCRIPTION:	Date updates on progress are received	. Can be 30, 60, 90 days or ot	her interval.				
DATE: ACTION: COMMENTS:	9/29/2003 STATUS REPORT RECEIVED/7						
DESCRIPTION:	Date updates on progress are received	. Can be 30, 60, 90 days or ot	her interval.				
DATE: ACTION: COMMENTS:	8/3/2004 PUSH ACTION TAKEN						
DESCRIPTION:	Any action, either written or verbal, ta	Any action, either written or verbal, taken by DNR to get an inactive site moving again.					
DATE: ACTION: COMMENTS:	2/24/2005 SITE INVESTIGATION WORKPLA	N RECEIVED (W/OUT FEE)/	4				
DESCRIPTION:	Date the DNR receives the Site Invest		bjectives of the investigation to determine the continued on next page -				

Target Property:	GATEWAY BI BELOIT WI 535		J	OB: 367.18	3
		INS	TCONTROL		
SEARCH ID: 79	DIST/DIR:	NON GC	ELEVATION:		MAP ID:
NAME: REGAL BELOIT-D ADDRESS: BUSS RD BELOIT WI 53525 ROCK CONTACT: SOURCE: WI DNR	URST FACILITY		REV: ID1: ID2: STATUS: PHONE:	6/1/10 0254001678 02-54-001678 CLOSED	
degree and extent of contamination					
DATE: ACTION: COMMENTS:	3/10/2005 SITE INVESTIGA	TION WORKPLAN	N APPROVED/4		
DESCRIPTION: the RR Supervisor has designated to			s approved verbally or in writ	ing by DNR staff.	For state-lead sites and sites
DATE: ACTION: COMMENTS:	7/5/2005 STATUS REPORT	RECEIVED/8			
DESCRIPTION:	Date updates on pro	ogress are received.	Can be 30, 60, 90 days or ot	her interval.	
DATE: ACTION: COMMENTS:	7/27/2005 CLOSURE REVIE	W REQUEST REC	EIVED WITH FEE		
DESCRIPTION:	Date the closure rev	view request is rece	ived and a fee paid for DNR r	eview.	
DATE: ACTION: COMMENTS:	9/30/2005 GIS REGISTRY SI AUTOPOPULATE		ACTION ENTRY ON 20-OC	T-05	
DESCRIPTION:	Site conditions mer	it placement on GI	S registry.		
DATE: ACTION: COMMENTS:	9/30/2005 DATE GROUNDW	ATER REGISTRY	FEE RECEIVED		
DESCRIPTION:	Date Fee received f	or Closed Remedia	tion Groundwater Site Registr	y.	
DATE: ACTION: COMMENTS:	9/30/2005 DATE SOIL REGI	STRY FEE PAID			
DESCRIPTION:	Date Fee received f	or Closed Remedia	tion Soil Site Registry.		
DATE: ACTION: COMMENTS:	7/31/2006 ACTIVITY CLOSE	ED			
DESCRIPTION: activity.	Date the Closure Lo	etter or No Further .	Action letter is sent. NOTE: 7	This is the ONLY a	ction code that will close an
			- C	ontinued on ne	xt page -

Target l	Property:	GATEWAY E BELOIT WI 53		J	OB: 367.18	3				
INSTCONTROL										
SEARCH ID:	79	DIST/DIR:	NON GC	ELEVATION:		MAP ID:				
ADDRESS: BU BE RO CONTACT:	JSS RD LOIT WI 53525	URST FACILITY		REV: ID1: ID2: STATUS: PHONE:	6/1/10 0254001678 02-54-001678 CLOSED					
DATE: ACTION: COMMENTS:		7/31/2006 LAND USE CON	TROLS REQUIRE	ED AT CLOSURE						
DESCRIPTION: public or environn	nent. Property is l			poses conditions to ensure resid Remediation Sites. Prior to June						
DATE: ACTION: COMMENTS:		7/31/2006 LAND USE CON	TROL (LUC) FOR	A CAP OVER CONTAMINA	TED AREA					
DESCRIPTION: soil (direct contact) or to reduce the			rement to maintain a cap or cov soil or groundwater.	er to protect agains	st exposure to contaminated				
DATE: ACTION: COMMENTS:		7/31/2006 RESIDUAL SOII	. CONTAMINATIO	DN AT OR ABOVE RCL OR S	SRCL					
DESCRIPTION: Specific Residual	Contaminant Lev		oved with residual s	soil contamination at or above t	he Residual Contar	nination Level (RCL) or Site				
DATE: ACTION: COMMENTS:		7/31/2006 GROUNDWATE	R AT OR ABOVE	CH. NR 140 ENFORCEMENT	STANDARD					
DESCRIPTION: contamination in e	excess of ch. NR			on to record this site in the DNI or a groundwater use restriction		to groundwater				
DATE: ACTION: COMMENTS:		11/15/2006 GIS REGISTRY (QAQC COMPLET	ED						
DESCRIPTION:		Date and status th	at this site had QA	QC completed for GIS registry.						

		RCRAGN		
SEARCH ID: 4	DIST/DIR: NON	I GC ELEVA	ATION:	MAP ID:
NAME: EMPIRE LIMESTONE I ADDRESS: NEWARK RD BELOIT WI 53511 CONTACT: SOURCE: EPA	NC		REV: ID1: ID2: STATUS: PHONE:	1/10/12 WID980616775 TRANSPORTER
<u>SITE INFORMATION</u>				
CONTACT INFORMATION:	GREGORY BER	G		
LUNIACI INFORMATION:	RT 4 BOX 414 N BELOIT WI 5351	EWARK RD		
PHONE:	6083654583			
OWNER NAME: OWNER TYPE: OPERATOR: OPERATOR_TYPE: MAILING ADDRESS:	NAME NOT REF P-PRIVATE NAME NOT REF P-PRIVATE RT 4 BOX 414 N BELOIT, WI	PORTED		
UNIVERSE INFORMATION:				
RECEIVED DATE:		03/09/1982		
SUBJECT TO CORRECTIVE ACTION	N (SUBJCA)			
SUBJCA: SUBJCA TSD 3004: SUBJCA NON TSD: SIGNIFICANT NON-COMPLIANCE	C(SNC):	N - NO N - NO N - NO N - NO		
BEGINNING OF THE YEAR SNC: PERMIT WORKLOAD: CLOSURE WORKLOAD: POST CLOSURE WORKLOAD: PERMITTING /CLOSURE/POST-CI CORRECTIVE ACTION WORKLO/ GENERATOR STATUS:		 N - NO N		
BEGINNING OF THE YEAR SNC: PERMIT WORKLOAD: CLOSURE WORKLOAD: POST CLOSURE WORKLOAD: PERMITTING /CLOSURE/POST-CI CORRECTIVE ACTION WORKLOA GENERATOR STATUS: INSTITUTIONAL CONTROL:	AD: N-NO	N - NO N ENGINEERI	NG CONTROL	
BEGINNING OF THE YEAR SNC: PERMIT WORKLOAD: CLOSURE WORKLOAD: POST CLOSURE WORKLOAD: PERMITTING /CLOSURE/POST-CI CORRECTIVE ACTION WORKLO GENERATOR STATUS: NSTITUTIONAL CONTROL: HUMAN EXPOSURE:	AD:	N - NO N ENGINEERI GW CONTRO	OLS:	N- NO
BEGINNING OF THE YEAR SNC: PERMIT WORKLOAD: CLOSURE WORKLOAD: POST CLOSURE WORKLOAD: PERMITTING /CLOSURE/POST-CI CORRECTIVE ACTION WORKLO GENERATOR STATUS: INSTITUTIONAL CONTROL: HUMAN EXPOSURE: LAND TYPE:	AD: N-NO	N - NO N ENGINEERI GW CONTRO SHORT TER	OLS:	N- NO N
BEGINNING OF THE YEAR SNC: PERMIT WORKLOAD: CLOSURE WORKLOAD: POST CLOSURE WORKLOAD: PERMITTING /CLOSURE/POST-CI CORRECTIVE ACTION WORKLOA GENERATOR STATUS: INSTITUTIONAL CONTROL: HUMAN EXPOSURE: LAND TYPE: FRANS FACILITY:	AD: N-NO N-NO N	N - NO N GW CONTRO SHORT TER REC WASTE	OLS: M GEN: FROM OFF SI	N- NO N ITE: N
BEGINNING OF THE YEAR SNC: PERMIT WORKLOAD: CLOSURE WORKLOAD: POST CLOSURE WORKLOAD: PERMITTING /CLOSURE/POST-CI CORRECTIVE ACTION WORKLO GENERATOR STATUS: NSTITUTIONAL CONTROL: HUMAN EXPOSURE: AND TYPE: FRANS FACILITY: MPORTER ACTIVITY:	AD: N-NO N-NO	N - NO N ENGINEERI GW CONTRO SHORT TER	OLS: M GEN: FROM OFF SI TE GEN:	N- NO N
BEGINNING OF THE YEAR SNC: PERMIT WORKLOAD: CLOSURE WORKLOAD: POST CLOSURE WORKLOAD: PERMITTING /CLOSURE/POST-CI CORRECTIVE ACTION WORKLO GENERATOR STATUS: INSTITUTIONAL CONTROL: HUMAN EXPOSURE: LAND TYPE: IRANS FACILITY: IMPORTER ACTIVITY: FRANS ACTIVITY:	AD: N-NO N-NO N N - NO	N - NO N ENGINEERI GW CONTRO SHORT TER REC WASTE MIXED WAS TSD ACTIVI	OLS: M GEN: FROM OFF SI TE GEN:	N- NO N ITE: N N - NO N - NO
BEGINNING OF THE YEAR SNC: PERMIT WORKLOAD: CLOSURE WORKLOAD: POST CLOSURE WORKLOAD: PERMITTING /CLOSURE/POST-CI CORRECTIVE ACTION WORKLOA GENERATOR STATUS: NSTITUTIONAL CONTROL: HUMAN EXPOSURE: AND TYPE: FRANS FACILITY: MPORTER ACTIVITY: FRANS ACTIVITY: RECYCLER ACTIVITY:	AD: N-NO N-NO N N - NO Y - YES	N - NO N ENGINEERI GW CONTR SHORT TER REC WASTE MIXED WAS TSD ACTIVI ONSITE BUH UNDER INJE	DLS: M GEN: FROM OFF SI TE GEN: TY: RNER EXEMPT CCT ACTIVITY	N- NO N ITE: N N - NO N - NO C: N - NO
BEGINNING OF THE YEAR SNC: PERMIT WORKLOAD: CLOSURE WORKLOAD: POST CLOSURE WORKLOAD: PERMITTING /CLOSURE/POST-CI CORRECTIVE ACTION WORKLO GENERATOR STATUS: INSTITUTIONAL CONTROL: HUMAN EXPOSURE: LAND TYPE: IRANS FACILITY: IMPORTER ACTIVITY: IRANS ACTIVITY: RECYCLER ACTIVITY: FURNACE EXEMPTION: REC WASTE FROM OFF SITE:	AD: N-NO N-NO N N - NO Y - YES N - NO N - NO N - NO N - NO N - NO	N - NO N ENGINEERI GW CONTRO SHORT TER REC WASTE MIXED WAST TSD ACTIVI ONSITE BUH UNDER INJH UNIV WAST	DLS: M GEN: FROM OFF SI TE GEN: TY: RNER EXEMPT CT ACTIVITY E DEST FAC:	N- NO N ITE: N N - NO N - NO C: N - NO Y: N - NO N
BEGINNING OF THE YEAR SNC: PERMIT WORKLOAD: CLOSURE WORKLOAD: POST CLOSURE WORKLOAD: PERMITTING /CLOSURE/POST-CI CORRECTIVE ACTION WORKLO GENERATOR STATUS: INSTITUTIONAL CONTROL: HUMAN EXPOSURE: LAND TYPE: IRANS FACILITY: IRANS FACILITY: RECYCLER ACTIVITY: FURNACE EXEMPTION: REC WASTE FROM OFF SITE: USED OIL TRANS:	AD: N-NO N N - NO Y - YES N - NO N - NO N - NO N - NO N - NO N - NO	N - NO N ENGINEERI GW CONTR SHORT TER REC WASTE MIXED WAST TSD ACTIVI ONSITE BUH UNDER INJH UNIV WAST USED OIL PH	DLS: M GEN: FROM OFF SI TE GEN: TY: RNER EXEMPT CT ACTIVITY E DEST FAC: ROCESSOR:	N- NO N ITE: N N - NO N - NO I: N - NO I: N - NO N N - NO
BEGINNING OF THE YEAR SNC: PERMIT WORKLOAD: CLOSURE WORKLOAD: POST CLOSURE WORKLOAD: PERMITTING /CLOSURE/POST-CI CORRECTIVE ACTION WORKLO/ GENERATOR STATUS:	AD: N-NO N-NO N N - NO Y - YES N - NO N - NO	N - NO N ENGINEERI GW CONTR SHORT TER REC WASTE MIXED WAS TSD ACTIVI ONSITE BUH UNDER INJE UNIV WAST USED OIL PI USED OIL FU	DLS: M GEN: FROM OFF SI TE GEN: TY: RNER EXEMPT CT ACTIVITY E DEST FAC:	N- NO N ITE: N N - NO N - NO C: N - NO N N - NO N - NO N - NO N - NO

- Continued on next page -

Target Property:	GATEWAY BLVD JOB: 367.18 BELOIT WI 53511								
RCRAGN									
SEARCH ID: 4	DIST/DIR: NON GC	ELEVATION:	MAP ID:						
NAME: EMPIRE LIMESTO ADDRESS: NEWARK RD BELOIT WI 53511 CONTACT: SOURCE: EPA	DNE INC	REV: ID1: ID2: STATUS: PHONE:	1/10/12 WID980616775 TRANSPORTER						
ENFORCEMENT INFORMATI	<u>ON:</u>								
VIOLATION INFORMATION:									

	ATEWAY BLVD ELOIT WI 53511		J	OB: 367.18	
		RCRAC	ĴΝ		
SEARCH ID: 3	DIST/DIR: NO	NGC ELI	EVATION:	MAP ID:	
NAME: BELOIT RIVERWALK ADDRESS: OLD RR CORRIDOR BELOIT WI 53511 ROCK CONTACT: EPA	BIKE and PEDESTRIA	N TRAIL	REV: ID1: ID2: STATUS: PHONE:	1/10/12 WIR000119073 VGN	
SITE INFORMATION					
CONTACT INFORMATION:	JASON DUPUI 225 SHIRLAND BELOIT WI 535	AVE			
PHONE:	6083646735				
OWNER NAME: OWNER TYPE: OPERATOR: OPERATOR_TYPE: MAILING ADDRESS: UNIVERSE INFORMATION:	CITY OF BELOI M-MUNICIPAL CITY OF BELOI M-MUNICIPAL 225 SHIRLAND BELOIT, WI 53	T AVE			
RECEIVED DATE:		08/24/2004			
SUBJECT TO CORRECTIVE ACTION	N (SUBJCA)				
SUBJCA: SUBJCA TSD 3004: SUBJCA NON TSD: SIGNIFICANT NON-COMPLIANCE BEGINNING OF THE YEAR SNC: PERMIT WORKLOAD: CLOSURE WORKLOAD: POST CLOSURE WORKLOAD: PERMITTING /CLOSURE/POST-CI CORRECTIVE ACTION WORKLOA GENERATOR STATUS: GENERATES LESS THAN 100 KG/M	OSURE PROGRESS AD:	N - NO CEG - CONDITIO	ONALLY EXEMPT	SMALL QUANTITY GENERATORS:	
INSTITUTIONAL CONTROL: HUMAN EXPOSURE: LAND TYPE: TRANS FACILITY:	N-NO N-NO M-MUNICI N	GW COM PAL SHORT	ERING CONTROI NTROLS: TERM GEN: .STE FROM OFF S	N- NO N	
IMPORTER ACTIVITY: TRANS ACTIVITY: RECYCLER ACTIVITY: FURNACE EXEMPTION: REC WASTE FROM OFF SITE: USED OIL TRANS: USED OIL REFINER: UO FUEL MARKETER TO BURNE!	N - NO N - NO N - NO N - NO N - NO N - NO R: N	TSD ACT ONSITE UNDER UNIV W USED OI USED OI	WASTE GEN: FIVITY: BURNER EXEMP INJECT ACTIVIT ASTE DEST FAC: IL PROCESSOR: IL FUEL BURNER IL SPEC MARKET	Y: N - NO N N - NO : N - NO	
NAIC INFORMATION					
			- Co	ntinued on next page -	

Target Property: G

GATEWAY BLVD BELOIT WI 53511 **JOB:** 367.18

					RCRAGN			
SEARCH	ID:	3	DIST/DIR:	NON GC	ELEV	ATION:		MAP ID:
NAME: ADDRESS: CONTACT: SOURCE:	OLD R	Γ RIVERWA R CORRIDO Γ WI 53511	LK BIKE and PEDE R	STRIAN TRAIL		REV: ID1: ID2: STATUS: PHONE:	1/10/12 WIR000119073 VGN	
ENFORCEM	IENT IN	FORMATIO	DN:					
<u>VIOLATION</u>			A TION.					
HAZARDOU D008 - Lead	5 WA5	<u>LE INFORM</u>	<u>AIION:</u>					

Target Property:	GATEWAY BLVD JOB: 367.18 BELOIT WI 53511					
		SPILLS				
SEARCH ID: 23	DIST/DIR: NON GC	ELEVATION:	MAP ID:			
NAME: CRANSTON RD ADDRESS: CRANSTON RD BELOIT WI		REV: ID1: ID2: STATUS:	3/21/12 0454050637 04-54-050637 CLOSED			
CONTACT: SOURCE: WI DNR		PHONE:				
SITE INFORMATION						
FID NUMBER: ACTIVITY NAME: START DATE: END DATE:	NONE CRANSTON RD 1995-05-04					
LAST_ACTION: JURISDICTION:						
ELIGBLE FOR PECFA FUNDS: DRY CLEANER: CO-CONTAMINATION: AST AT SITE: COMMERCE DATABASE TRAC	DNR RR NO NO NO NO (KED: NO					
ACTIVITY COMMENTS						
CONTACT INFO:						
ROLE: CONTACT NAME:	PROJECT MANAGER TED AMMAN 3911 FISH HATCHERY RD FITCHBURG					
ROLE: CONTACT NAME:	RESPONSIBLE PARTY REYNOLDS WHEELS INT 1 REYNOLDS DRIVE. BELOIT WI 53511					
AGENCY ACTION						
DATE: ACTION: COMMENTS: DESCRIPTION:	5/2/1995 SPILL INCIDENT OCCURRED Auto populated via migration process Date the Spill occurred or the date re		known.			
DATE: ACTION: COMMENTS: DESCRIPTION:	5/2/1995 SPILL REPORTED TO DNR Date the DNR was notified of the Sp	ill incident.				
DATE: ACTION:	5/4/1995 SPILL CLOSED					
		- Co	ontinued on next page -			

AME: CRANSTON RD DDRESS: CRANSTON RD BELOIT WI CONTACT: OURCE: WI DNR COMMENTS: DESCRIPTION: No rill close an activity.	DIST/DIR:												
AME: CRANSTON RD DDRESS: CRANSTON RD BELOIT WI CONTACT: OURCE: WI DNR COMMENTS: DESCRIPTION: No rill close an activity. PILLER ACTION DESC: No	DIST/DIR:	NON GC		SPILLS									
ADDRESS: CRANSTON RD BELOIT WI CONTACT: OURCE: OURCE: WI DNR COMMENTS: DESCRIPTION: DESCRIPTION: Notes an activity. PILLER ACTION DESC: Notes an activity.				ATION:	MAP ID:								
COMMENTS: DESCRIPTION: No ill close an activity. PILLER ACTION DESC: No				REV: ID1: ID2: STATUS: PHONE:	3/21/12 0454050637 04-54-050637 CLOSED								
PILLER ACTION DESC: No	No further action;	; RP is not required to	conduct NR7	16 investigation	. NOTE: This is the ONLY action cod	le that							
PILLER ACTION COMMENT:	No Action Taken												

Target Propert	y: GATEWAY BLVD BELOIT WI 53511	J	IOB: 367.18						
	SPILLS								
SEARCH ID: 34	DIST/DIR: NON GC	ELEVATION:	MAP ID:						
NAME: MARTIN DUC ADDRESS: 7245 STATE I BELOIT WI 53 ROCK CONTACT: SOURCE: WI DA	INE RD	REV: ID1: ID2: STATUS: PHONE:	2/15/12 AG-96403073001 CLOSED SPILL CASES						
<u>THE SOURCE FOR THIS S</u> STATUS:	SPILL IS THE WISCONSIN DEPARTME CLOSED SPILL CASES	NT OF AGRICULTURE, TR	ADE AND CONSUMER PROTECTIION						

Target Property:	GATEWAY BL BELOIT WI 5351			JOB: 367.18
			SPILLS	
SEARCH ID: 33	DIST/DIR: 1	NON GC	ELEVATION:	MAP ID:
NAME: MARTIN DUGGA ADDRESS: 7245 STATE LINE BELOIT WI ROCK CONTACT: SOURCE: WI DNR			REV: ID1: ID2: STATUS: PHONE:	3/21/12 0454546435 04-54-546435 CLOSED
<u>SITE INFORMATION</u>				
FID NUMBER: ACTIVITY NAME: START DATE: END DATE: LAST_ACTION:	NONE MARTIN DI 1996-09-17	JGGAN		
JURISDICTION: ELIGBLE FOR PECFA FUNDS DRY CLEANER: CO-CONTAMINATION: AST AT SITE: COMMERCE DATABASE TRA	NO NO NO			
				CTIVITY AUTO CREATED. DATCP CASE ID: 224-4518 FOR INFORMATION. ***
ROLE: CONTACT NAME:	PROJECT MANAG WI DEPT OF AG (S MATT LAAK (608) MADISON WI 5370	PILLS) (DATC 224-4518	P)	
AGENCY ACTION				
DATE: ACTION: COMMENTS: DESCRIPTION:	7/30/1996 SPILL INCIDENT C Date the Spill occurr		eported to DNR if actual date	unknown.
DATE: ACTION: COMMENTS: DESCRIPTION:	7/30/1996 SPILL REPORTED Date the DNR was n		pill incident.	
DATE: ACTION: COMMENTS: DESCRIPTION: will close an activity.	9/17/1996 SPILL CLOSED No further action; R	P is not required	to conduct NR716 investigat	ion. NOTE: This is the ONLY action code that
			-	Continued on next page -

Targo	et Property:	GATEWAY E BELOIT WI 53		J	OB: 367.18	
				SPILLS		
SEARCH	ID: 33	DIST/DIR:	NON GC	ELEVATION:	MAP ID:	
NAME: ADDRESS: CONTACT:	MARTIN DUGGA 7245 STATE LINI BELOIT WI ROCK	NN E RD		REV: ID1: ID2: STATUS: PHONE:	3/21/12 0454546435 04-54-546435 CLOSED	
SOURCE: DATE: ACTION: COMMENTS DESCRIPT Protection.		*** DATCP LOA	SFERRED TO DA D AUTO CREATE nanagement of the	D. DATCP CASE ID: 9640307	73001 DATCP SPILL ID: 96-71 *** partment of Agriculture, Trade and	** Consumer

Target Property:	GATEWAY BLVD BELOIT WI 53511	J	IOB: 367.18	
		SPILLS		
SEARCH ID: 32	DIST/DIR: NON GC	ELEVATION:	MAP ID:	
NAME: KEN OLSON SPIL ADDRESS: MADISON ROAD BELOIT WI 53511 ROCK CONTACT: SOURCE: WI DNR		REV: ID1: ID2: STATUS: PHONE:	3/21/12 0454556473 04-54-556473 CLOSED	
<u>SITE INFORMATION</u>				
FID NUMBER: ACTIVITY NAME: START DATE: END DATE: LAST_ACTION:	NONE KEN OLSON SPILL 2010-12-09			
JURISDICTION: ELIGBLE FOR PECFA FUNDS DRY CLEANER: CO-CONTAMINATION: AST AT SITE: COMMERCE DATABASE TRA	NO NO NO			
<u>CONTACT INFO:</u> ROLE: CONTACT NAME:	SPILL SERTS SYSTEM. SPILL ID: 2010 PROJECT MANAGER MICHAEL SCHMOLLER 3911 FISH HATCHERY RD FITCHBURG			
ROLE: CONTACT NAME:	PROJECT MANAGER TED AMMAN 3911 FISH HATCHERY RD FITCHBURG			
ROLE: CONTACT NAME:	RESPONSIBLE PARTY PERSONAL INFORMATION WITH 6322 S LUTHER VALLEY BELOIT WI 53511	HELD		
AGENCY ACTION				
DATE: ACTION: COMMENTS: DESCRIPTION:	SPILLS QA/QC COMPLETED Date the QA/QC Review of this Spill	Activity was completed.		
DATE: ACTION:	12/3/2010 SPILL INCIDENT OCCURRED			
		- C	ontinued on next page -	

Target Property:	GATEWAY BLVD BELOIT WI 53511	JOB:	367.18	
SPILLS				
SEARCH ID: 32	DIST/DIR: NON GC	ELEVATION:	MAP ID:	
NAME: KEN OLSON SPILL ADDRESS: MADISON ROAD/A BELOIT WI 53511 ROCK CONTACT: SOURCE: WI DNR		ID2: 04-5	/12 4556473 64-556473 DSED	
COMMENTS: DESCRIPTION:	Date the Spill occurred or the date r	eported to DNR if actual date unknown		
DATE: ACTION: COMMENTS: DESCRIPTION:	12/3/2010 SPILL REPORTED TO DNR Date the DNR was notified of the S	pill incident.		
DATE: ACTION: COMMENTS: DESCRIPTION: will close an activity.	12/9/2010 SPILL CLOSED No further action; RP is not required	d to conduct NR716 investigation. NO	TE: This is the ONLY action code that	
SPILLER ACTION DESC:	Cleanup Method - Absorbent			

Target Property:	GATEWAY BLVD BELOIT WI 53511	J	OB: 367.18	
		SPILLS		
SEARCH ID: 31	DIST/DIR: NON GC	ELEVATION:	MAP II):
NAME: I43 SPILL ADDRESS: 140 RAMP WB BELOIT WI 53511 ROCK CONTACT: SOURCE: WI DNR		REV: ID1: ID2: STATUS: PHONE:	3/21/12 0454555502 04-54-555502 CLOSED	
<u>SITE INFORMATION</u>				
FID NUMBER: ACTIVITY NAME: START DATE: END DATE: LAST_ACTION:	NONE 143 SPILL 2010-06-25			
JURISDICTION: ELIGBLE FOR PECFA FUNDS: DRY CLEANER: CO-CONTAMINATION: AST AT SITE: COMMERCE DATABASE TRAC	NO NO NO			
ACTIVITY COMMENTS *** AUTO-POPULATED FROM S	PILL SERTS SYSTEM. SPILL ID: 2010	0615SC54-1 ***		
CONTACT INFO:				
ROLE: CONTACT NAME:	PROJECT MANAGER MICHAEL SCHMOLLER 3911 FISH HATCHERY RD FITCHBURG			
ROLE: CONTACT NAME:	PROJECT MANAGER TED AMMAN 3911 FISH HATCHERY RD FITCHBURG			
ROLE: CONTACT NAME:	RESPONSIBLE PARTY UNKNOWN UNKNOWN UNKNOWN			
AGENCY ACTION				
DATE: ACTION: COMMENTS: DESCRIPTION:	SPILLS QA/QC COMPLETED Date the QA/QC Review of this Spill	Activity was completed.		
DATE: ACTION:	6/15/2010 SPILL INCIDENT OCCURRED			
		- Co	ontinued on next page -	

Target Property:	GATEWAY BLVD BELOIT WI 53511	J	IOB: 367.18
		SPILLS	
SEARCH ID: 31	DIST/DIR: NON GC	ELEVATION:	MAP ID:
NAME: I43 SPILL ADDRESS: 140 RAMP WB BELOIT WI 53511 ROCK CONTACT: SOURCE: WI DNR		REV: ID1: ID2: STATUS: PHONE:	3/21/12 0454555502 04-54-555502 CLOSED
COMMENTS: DESCRIPTION:	EXACT DATE UNKNOWN Date the Spill occurred or the date re	ported to DNR if actual date un	ıknown.
DATE: ACTION: COMMENTS: DESCRIPTION:	6/15/2010 SPILL REPORTED TO DNR Date the DNR was notified of the Sp	ill incident.	
DATE: ACTION: COMMENTS: DESCRIPTION: will close an activity.	6/25/2010 SPILL CLOSED No further action; RP is not required	to conduct NR716 investigatio	n. NOTE: This is the ONLY action code that
SPILLER ACTION DESC:	Products/Waste Removed		

SEARCH ID: 40 E NAME: RAIL MP 31 2 ADDRESS: UNKNOWN BELOIT WI CONTACT: SOURCE: SOURCE: WI DNR SITE INFORMATION FID FID NUMBER: ACTIVITY NAME: START DATE: END DATE: LAST_ACTION: JURISDICTION: ELIGBLE FOR PECFA FUNDS: DRY CLEANER: CO-CONTAMINATION: AST AT SITE: COMMERCE DATABASE TRACKED ACTIVITY COMMENTS	DIST/DIR: NON GC NONE RAIL MP 31 2 1995-07-18 DNR RR	PILLS ELEVATION: REV: ID1: ID2: STATUS: PHONE:	3/21/12 0454050934 04-54-050934 CLOSED	
NAME: RAIL MP 31 2 ADDRESS: UNKNOWN BELOIT WI CONTACT: SOURCE: WI DNR SITE INFORMATION FID NUMBER: ACTIVITY NAME: START DATE: END DATE: LAST_ACTION: JURISDICTION: ELIGBLE FOR PECFA FUNDS: DRY CLEANER: CO-CONTAMINATION: AST AT SITE: COMMERCE DATABASE TRACKED ACTIVITY COMMENTS	NONE RAIL MP 31 2 1995-07-18 DNR RR	REV: ID1: ID2: STATUS:	3/21/12 0454050934 04-54-050934	
ADDRESS: UNKNOWN BELOIT WI CONTACT: SOURCE: WI DNR SITE INFORMATION FID NUMBER: ACTIVITY NAME: START DATE: END DATE: LAST_ACTION: JURISDICTION: ELIGBLE FOR PECFA FUNDS: DRY CLEANER: CO-CONTAMINATION: AST AT SITE: COMMERCE DATABASE TRACKED ACTIVITY COMMENTS	RAIL MP 31 2 1995-07-18 DNR RR	ID1: ID2: STATUS:	0454050934 04-54-050934	
FID NUMBER: ACTIVITY NAME: START DATE: END DATE: LAST_ACTION: JURISDICTION: ELIGBLE FOR PECFA FUNDS: DRY CLEANER: CO-CONTAMINATION: AST AT SITE: COMMERCE DATABASE TRACKEI ACTIVITY COMMENTS	RAIL MP 31 2 1995-07-18 DNR RR			
ACTIVITY NAME: START DATE: END DATE: LAST_ACTION: JURISDICTION: ELIGBLE FOR PECFA FUNDS: DRY CLEANER: CO-CONTAMINATION: AST AT SITE: COMMERCE DATABASE TRACKEI ACTIVITY COMMENTS	RAIL MP 31 2 1995-07-18 DNR RR			
ELIGBLE FOR PECFA FUNDS: DRY CLEANER: CO-CONTAMINATION: AST AT SITE: COMMERCE DATABASE TRACKEI ACTIVITY COMMENTS				
	NO NO NO NO D: NO			
CONTACT INFO:				
<u> </u>				
CONTACT NAME: CP 43.	SPONSIBLE PARTY PRAIL SYSTEM 3 W. ST. PAUL AVE. LWAUKEE WI 53201			
CONTACT NAME: TE 39	OJECT MANAGER D AMMAN 11 FISH HATCHERY RD ICHBURG			
AGENCY ACTION				
ACTION: SP COMMENTS: Au	29/1995 ILL INCIDENT OCCURRED to populated via migration process te the Spill occurred or the date reporte	d to DNR if actual date unk	nown.	
ACTION: SP COMMENTS:	29/1995 ILL REPORTED TO DNR te the DNR was notified of the Spill inc	cident.		
DATE: 7/1 ACTION: SP				

Target Property:	BELOIT WI 53511		OB: 367.18
SPILLS			
EARCH ID: 40	DIST/DIR: NON GC	ELEVATION:	MAP ID:
ME: RAIL MP 31 2 DRESS: UNKNOWN BELOIT WI DNTACT:		REV: ID1: ID2: STATUS: PHONE:	3/21/12 0454050934 04-54-050934 CLOSED
DURCE: WI DNR DMMENTS: DESCRIPTION: l close an activity.	No further action; RP is not required	l to conduct NR716 investigatio	n. NOTE: This is the ONLY action code that
ILLER ACTION DESC:	Cleanup Method - Absorbent		
ILLER ACTION COMMENT:	SOIL		

Target Property	BELOIT WI 53511				
SPILLS					
SEARCH ID: 28	DIST/DIR: NON GC	ELEVATION:	MAP ID:		
ADDRESS: EXIT 185B INT BELOIT WI ROCK CONTACT:	FS-JANESVILLE ERSTATE 90	REV: ID1: ID2: STATUS: PHONE:	3/21/12 0454546433 04-54-546433 CLOSED		
OURCE: WI DNR					
<u>ITE INFORMATION</u>					
ID NUMBER: CTIVITY NAME: TART DATE: ND DATE: AST_ACTION:	NONE GREEN ROCK FS-JANESVI 1997-05-16	ILLE			
URISDICTION: LIGBLE FOR PECFA FUN DRY CLEANER:	NO				
ST AT SITE: COMMERCE DATABASE T CTIVITY COMMENTS ** TRANSFERRED TO DATO			FIVITY AUTO CREATED. DATCP CASE ID: 4-4518 FOR INFORMATION. ***		
	NO RACKED: NO CP - ACTIVITY NO LONGER UNDER DN IUMBER: 97-09 CONTACT DATCP PROJ PROJECT MANAGER WI DEPT OF AG (SPILLS) (DATCI	IECT MANAGER AT (608)22			
AST AT SITE: COMMERCE DATABASE T ACTIVITY COMMENTS *** TRANSFERRED TO DATO 7403032802 DATCP SPILL N CONTACT INFO: ROLE:	NO RACKED: NO CP - ACTIVITY NO LONGER UNDER DN IUMBER: 97-09 CONTACT DATCP PROJ PROJECT MANAGER	IECT MANAGER AT (608)22			
AST AT SITE: COMMERCE DATABASE TI ACTIVITY COMMENTS *** TRANSFERRED TO DATO 7403032802 DATCP SPILL N CONTACT INFO: ROLE: CONTACT NAME:	NO RACKED: NO CP - ACTIVITY NO LONGER UNDER DN IUMBER: 97-09 CONTACT DATCP PROJ PROJECT MANAGER WI DEPT OF AG (SPILLS) (DATCI MATT LAAK (608) 224-4518 MADISON WI 53708-8911	IECT MANAGER AT (608)22			
AST AT SITE: COMMERCE DATABASE TI ACTIVITY COMMENTS ** TRANSFERRED TO DATO 7403032802 DATCP SPILL N CONTACT INFO: CONTACT INFO: CONTACT NAME:	NO RACKED: NO CP - ACTIVITY NO LONGER UNDER DN IUMBER: 97-09 CONTACT DATCP PROJ PROJECT MANAGER WI DEPT OF AG (SPILLS) (DATCI MATT LAAK (608) 224-4518	IECT MANAGER AT (608)22			
AST AT SITE: COMMERCE DATABASE TI ACTIVITY COMMENTS ** TRANSFERRED TO DATO 7403032802 DATCP SPILL N CONTACT INFO: CONTACT INFO: CONTACT NAME:	NO RACKED: NO CP - ACTIVITY NO LONGER UNDER DN IUMBER: 97-09 CONTACT DATCP PROJ PROJECT MANAGER WI DEPT OF AG (SPILLS) (DATCI MATT LAAK (608) 224-4518 MADISON WI 53708-8911 3/28/1997	P)	4-4518 FOR INFORMATION. ***		
AST AT SITE: COMMERCE DATABASE TO ACTIVITY COMMENTS ** TRANSFERRED TO DATO 7403032802 DATCP SPILL N CONTACT INFO: ROLE: CONTACT NAME: AGENCY ACTION COMMENTS: DESCRIPTION: COMMENTS: DESCRIPTION:	NO RACKED: NO CP - ACTIVITY NO LONGER UNDER DN IUMBER: 97-09 CONTACT DATCP PROJ PROJECT MANAGER WI DEPT OF AG (SPILLS) (DATCI MATT LAAK (608) 224-4518 MADISON WI 53708-8911 3/28/1997 SPILL INCIDENT OCCURRED	P)	4-4518 FOR INFORMATION. ***		
AST AT SITE: COMMERCE DATABASE TO ACTIVITY COMMENTS *** TRANSFERRED TO DATO 7403032802 DATCP SPILL N CONTACT INFO: ROLE: CONTACT NAME: AGENCY ACTION DATE: ACTION: COMMENTS:	NO RACKED: NO CP - ACTIVITY NO LONGER UNDER DN IUMBER: 97-09 CONTACT DATCP PROJ PROJECT MANAGER WI DEPT OF AG (SPILLS) (DATCH MATT LAAK (608) 224-4518 MADISON WI 53708-8911 3/28/1997 SPILL INCIDENT OCCURRED Date the Spill occurred or the date rej 3/28/1997	P)	4-4518 FOR INFORMATION. ***		
AST AT SITE: COMMERCE DATABASE TO ACTIVITY COMMENTS *** TRANSFERRED TO DATO 7403032802 DATCP SPILL N CONTACT INFO: ROLE: CONTACT NAME: AGENCY ACTION CONTACT NAME: DATE: ACTION: COMMENTS: DESCRIPTION: DATE: ACTION: COMMENTS:	NO RACKED: NO CP - ACTIVITY NO LONGER UNDER DN UMBER: 97-09 CONTACT DATCP PROJ PROJECT MANAGER WI DEPT OF AG (SPILLS) (DATCH MATT LAAK (608) 224-4518 MADISON WI 53708-8911 3/28/1997 SPILL INCIDENT OCCURRED Date the Spill occurred or the date rep 3/28/1997 SPILL REPORTED TO DNR	P)	4-4518 FOR INFORMATION. ***		

- Continued on next page -

Target Property:	GATEWAY BLVD BELOIT WI 53511		JOB: 367.18	
		SPILLS		
SEARCH ID: 28	DIST/DIR: NON	GC ELEVATION:	MAP ID:	
NAME: GREEN ROCK FS-J ADDRESS: EXIT 185B INTER BELOIT WI ROCK CONTACT: SOURCE: WI DNR	ANESVILLE STATE 90	REV: ID1: ID2: STATU: PHONE	3/21/12 0454546433 04-54-546433 S: CLOSED	
DATE: ACTION: COMMENTS: DESCRIPTION: Protection.		O CREATED. DATCP CASE ID: 974	403032802 DATCP SPILL ID: 97-09 **** he Department of Agriculture, Trade and Co	

Target Property:	GATEWAY BLVD BELOIT WI 53511	JOB	367.18
		SPILLS	
SEARCH ID: 27	DIST/DIR: NON GC	ELEVATION:	MAP ID:
NAME: GRAND AVE ADDRESS: GRAND AVE BELOIT WI		ID1: 045 ID2: 04-	1/12 4046839 54-046839 OSED
CONTACT: SOURCE: WI DNR		PHONE:	
<u>SITE INFORMATION</u>			
FID NUMBER: ACTIVITY NAME: START DATE: END DATE: LAST_ACTION:	NONE GRAND AVE 1992-03-05		
JURISDICTION: ELIGBLE FOR PECFA FUNDS: DRY CLEANER: CO-CONTAMINATION: AST AT SITE: COMMERCE DATABASE TRAC	DNR RR NO NO NO C KED: NO		
ACTIVITY COMMENTS OLD SPILL ID: 920229-01 HISTOF IN SC REGION FOR FILE INFORM		IOT BE NECESSARY. PLEASE C	ONTACT DNR SPILL COORDINATOR
CONTACT INFO:			
ROLE: CONTACT NAME:	RESPONSIBLE PARTY ABC SUPPLY 822 BROAD ST BELOIT WI 53511		
ROLE: CONTACT NAME:	PROJECT MANAGER TED AMMAN 3911 FISH HATCHERY RD FITCHBURG		
AGENCY ACTION			
DATE: ACTION: COMMENTS: DESCRIPTION:	2/29/1992 SPILL INCIDENT OCCURRED Auto populated via migration process Date the Spill occurred or the date repo	orted to DNR if actual date unknown	1.
DATE: ACTION: COMMENTS: DESCRIPTION:	2/29/1992 SPILL REPORTED TO DNR Date the DNR was notified of the Spil	l incident.	
DATE:	3/5/1992	- Contin	ued on next page -
		- Comm	on new puse -

Target Property:	GATEWAY BLVD BELOIT WI 53511	J	OB: 367.18	
SPILLS				
SEARCH ID: 27	DIST/DIR: NON GC	ELEVATION:	MAP ID:	
AME: GRAND AVE ADDRESS: GRAND AVE BELOIT WI CONTACT:		REV: ID1: ID2: STATUS: PHONE:	3/21/12 0454046839 04-54-046839 CLOSED	
OURCE: WI DNR		THOUL.		
CTION: COMMENTS:	SPILL CLOSED			
DESCRIPTION: vill close an activity.	No further action; RP is not required	d to conduct NR716 investigation	n. NOTE: This is the ONLY action code that	
PILLER ACTION DESC:	No Action Taken			
PILLER ACTION COMMENT	:			

Target Property:	GATEWAY BLVD BELOIT WI 53511	JOB: 367.18	
		SPILLS	
SEARCH ID: 26	DIST/DIR: NON GC	ELEVATION:	MAP ID:
NAME: FREI GERALD B ADDRESS: 5807 S COUNTY BELOIT WI 5351 ROCK CONTACT: SOURCE: WI DA	ROAD D	REV: ID1: ID2: STATUS: PHONE:	2/15/12 AG-09402042001 CLOSED SPILL CASES
<u>THE SOURCE FOR THIS SPI</u> STATUS:	LL IS THE WISCONSIN DEPARTME CLOSED SPILL CASES	NT OF AGRICULTURE, TR	ADE AND CONSUMER PROTECTIION

Target Property:	GATEWAY BLVD BELOIT WI 53511	J	OB: 367.18		
SPILLS					
SEARCH ID: 35	DIST/DIR: NON GC	ELEVATION:	MAP ID:		
NAME: OSI ADDRESS: QUONSET HUT BELOIT WI ROCK CONTACT: SOURCE: WI DNR		REV: ID1: ID2: STATUS: PHONE:	3/21/12 0454461596 04-54-461596 CLOSED		
SITE INFORMATION					
FID NUMBER: ACTIVITY NAME: START DATE: END DATE: LAST_ACTION:	NONE OSI 2003-06-11				
JURISDICTION: ELIGBLE FOR PECFA FUNDS: DRY CLEANER: CO-CONTAMINATION: AST AT SITE: COMMERCE DATABASE TRAC ACTIVITY COMMENTS	DNR RR NO NO NO NO CKED: NO				
CONTACT INFO:					
ROLE: CONTACT NAME:	PROJECT MANAGER TED AMMAN 3911 FISH HATCHERY RD FITCHBURG				
ROLE: CONTACT NAME:	RP CONTACT/AGENT TOM KONOPKA 701 WHITE AVE BELOIT WI 53511				
ROLE: CONTACT NAME:	RESPONSIBLE PARTY BF GOODRICH FAIRBANKS MORS 701 WHITE AVE BELOIT WI 53511	SE ENGINE DIVISION			
AGENCY ACTION					
DATE: ACTION: COMMENTS: DESCRIPTION:	4/28/2003 SPILL INCIDENT OCCURRED Date the Spill occurred or the date rep	orted to DNR if actual date un	known.		
DATE: ACTION:	4/28/2003 SPILL REPORTED TO DNR				
		- Ca	ontinued on next page -		

Target Property:	GATEWAY BLVD BELOIT WI 53511	J	IOB: 367.18	
SPILLS				
SEARCH ID: 35	DIST/DIR: NON GC	ELEVATION:	MAP ID:	
NAME: OSI ADDRESS: QUONSET HUT BELOIT WI ROCK CONTACT: SOURCE: WI DNR		REV: ID1: ID2: STATUS: PHONE:	3/21/12 0454461596 04-54-461596 CLOSED	
COMMENTS: DESCRIPTION:	Date the DNR was notified of the S	pill incident.		
DATE: ACTION: COMMENTS: DESCRIPTION: will close an activity.	6/11/2003 SPILL CLOSED No further action; RP is not require	d to conduct NR716 investigatio	n. NOTE: This is the ONLY action code that	
SPILLER ACTION DESC:	Waste Destination			
SPILLER ACTION COMMENT:	landfill			
SPILLER ACTION DESC:	Cleanup Method - Absorbent			
SPILLER ACTION COMMENT:	absorb and excavate			

Target Property:	GATEWAY BLVD BELOIT WI 53511	JOB:	367.18
		SPILLS	
SEARCH ID: 24	DIST/DIR: NON GC	ELEVATION:	MAP ID:
NAME: FAST TRANSPO ADDRESS: EXIT 185B INTI BELOIT WI ROCK CONTACT: SOURCE: WI DNR		REV: 3/21/1 ID1: 04545 ID2: 04-54- STATUS: CLOS PHONE: CLOS	46432 546432
SITE INFORMATION			
FID NUMBER: ACTIVITY NAME: START DATE: END DATE: LAST_ACTION:	NONE FAST TRANSPORT BELO 2005-01-31	OIT	
JURISDICTION: ELIGBLE FOR PECFA FUNI DRY CLEANER: CO-CONTAMINATION: AST AT SITE: COMMERCE DATABASE TI	NO NO NO		
ACTIVITY COMMENTS *** TRANSFERRED TO DATC CONTACT INFO: ROLE:	CP - ACTIVITY NO LONGER UNDER E PROJECT MANAGER	ONR JURISDICTION ***	
CONTACT NAME:	WI DEPT OF AG (SPILLS) (DAT MATT LAAK (608) 224-4518 MADISON WI 53708-8911	CP)	
AGENCY ACTION			
	1/31/2005		
ACTION: COMMENTS:	SPILL INCIDENT OCCURRED		
ACTION:	SPILL INCIDENT OCCURRED	reported to DNR if actual date unknown.	
ACTION: COMMENTS: DESCRIPTION: DATE: ACTION:	SPILL INCIDENT OCCURRED	reported to DNR if actual date unknown.	
ACTION: COMMENTS: DESCRIPTION: DATE: ACTION:	SPILL INCIDENT OCCURRED Date the Spill occurred or the date		
DATE: ACTION: COMMENTS: DESCRIPTION: DATE: ACTION:	SPILL INCIDENT OCCURRED Date the Spill occurred or the date 1/31/2005 SPILL REPORTED TO DNR		
ACTION: COMMENTS: DESCRIPTION: DATE: ACTION: COMMENTS: DESCRIPTION: DATE: ACTION: COMMENTS: DESCRIPTION:	SPILL INCIDENT OCCURRED Date the Spill occurred or the date 1/31/2005 SPILL REPORTED TO DNR Date the DNR was notified of the S 1/31/2005 SPILL CLOSED		: This is the ONLY action code that
ACTION: COMMENTS: DESCRIPTION: DATE: ACTION: COMMENTS: DESCRIPTION: DATE: ACTION: COMMENTS:	SPILL INCIDENT OCCURRED Date the Spill occurred or the date 1/31/2005 SPILL REPORTED TO DNR Date the DNR was notified of the S 1/31/2005 SPILL CLOSED	Spill incident.	: This is the ONLY action code that

Target Property:	GATEWAY E BELOIT WI 53		J	OB: 367.18	
			SPILLS		
SEARCH ID: 24	DIST/DIR:	NON GC	ELEVATION:	MAP ID:	
NAME: FAST TRANSPORT ADDRESS: EXIT 185B INTER BELOIT WI ROCK CONTACT: SOURCE: WI DNR	Г BELOIT STATE 90		REV: ID1: ID2: STATUS: PHONE:	3/21/12 0454546432 04-54-546432 CLOSED	
ACTION: COMMENTS: DESCRIPTION: Protection.	*** DATCP LOA		ED. DATCP CASE ID: 5556013	3101 DATCP SPILL ID: 05-01 **** partment of Agriculture, Trade and Const	ımer

Target Property	GATEWAY BLVD BELOIT WI 53511	J	OB: 367.18	
		SPILLS		
SEARCH ID: 22	DIST/DIR: NON GC	ELEVATION:	MAP ID:	
	D SOUTH TIMM ROAD SPILL OLL AND TIMM ROAD	REV: ID1: ID2: STATUS: PHONE:	3/21/12 0454558479 04-54-558479 CLOSED	
<u>SITE INFORMATION</u>				
FID NUMBER: ACTIVITY NAME: START DATE: END DATE: LAST_ACTION:	NONE CARROLL AND SOUTH T 2012-03-16	'IMM ROAD SPILL		
JURISDICTION: ELIGBLE FOR PECFA FUN DRY CLEANER: CO-CONTAMINATION: AST AT SITE: COMMERCE DATABASE T	NO NO NO			
ACTIVITY COMMENTS *** AUTO-POPULATED FRO	M SPILL SERTS SYSTEM. SPILL ID: 201	120316SC54-1 ***		
CONTACT INFO:				
ROLE: CONTACT NAME:	PROJECT MANAGER MICHAEL SCHMOLLER 3911 FISH HATCHERY RD FITCHBURG			
ROLE: CONTACT NAME:	PROJECT MANAGER TED AMMAN 3911 FISH HATCHERY RD FITCHBURG			
AGENCY ACTION				
DATE: ACTION: COMMENTS: DESCRIPTION:	3/16/2012 SPILL INCIDENT OCCURRED Date the Spill occurred or the date re	eported to DNR if actual date ur	ıknown.	
DATE: ACTION: COMMENTS: DESCRIPTION:	3/16/2012 SPILL REPORTED TO DNR Date the DNR was notified of the Sp	pill incident.		
DATE: ACTION:	3/16/2012 SPILL CLOSED			
		- C	ontinued on next page -	

Target Property:	GATEWAY BLVD BELOIT WI 53511	J	OB: 367.18
		SPILLS	
SEARCH ID: 22	DIST/DIR: NON GC	ELEVATION:	MAP ID:
NAME: CARROLL AND SO ADDRESS: SOUTH CARROLL BELOIT WI ROCK CONTACT: SOURCE: WI DNR	OUTH TIMM ROAD SPILL L AND TIMM ROAD	REV: ID1: ID2: STATUS: PHONE:	3/21/12 0454558479 04-54-558479 CLOSED
COMMENTS: DESCRIPTION: will close an activity.	No further action; RP is not required	l to conduct NR716 investigatio	n. NOTE: This is the ONLY action code that
SPILLER ACTION DESC:	Other		
SPILLER ACTION COMMENT	: THE DRUM WAS OVERPACKED	AND SHIPPED FOR DISPOSA	AL
SPILLER ACTION DESC:	Contractor Hired		
SPILLER ACTION COMMENT	:		

Target Property:	GATEWAY BLVD BELOIT WI 53511	d	JOB: 367.18
		SPILLS	
SEARCH ID: 21	DIST/DIR: NON GC	ELEVATION:	MAP ID:
NAME: BROAD ST [HISTO ADDRESS: BROAD ST BELOIT WI ROCK CONTACT:	RIC SPILL]	REV: ID1: ID2: STATUS: PHONE:	3/21/12 0454043336 04-54-043336 HISTORIC SPILL
SOURCE: WI DNR SITE INFORMATION			
FID NUMBER: ACTIVITY NAME: START DATE: END DATE: LAST_ACTION:	NONE BROAD ST [HISTORIC 1989-01-10	SPILL]	
JURISDICTION: ELIGBLE FOR PECFA FUNDS: DRY CLEANER: CO-CONTAMINATION: AST AT SITE: COMMERCE DATABASE TRAC	DNR RR NO NO NO XKED: NO		
ACTIVITY COMMENTS OLD SPILL ID: 881223-04 HISTOR IN SC REGION FOR FILE INFORM		AY NOT BE NECESSARY. PLE.	ASE CONTACT DNR SPILL COORDINATOR
CONTACT INFO:			
ROLE: CONTACT NAME:	RESPONSIBLE PARTY WISCONSIN POWER and LIGH EDGEWATER STATION 3739 SHEBOYGAN WI 53082		
ROLE: CONTACT NAME:	PROJECT MANAGER TED AMMAN 3911 FISH HATCHERY RD FITCHBURG		
AGENCY ACTION			
DATE: ACTION: COMMENTS: DESCRIPTION:	12/23/1988 SPILL INCIDENT OCCURRED Auto populated via migration pro Date the Spill occurred or the dat	cess e reported to DNR if actual date ur	ıknown.
DATE: ACTION: COMMENTS: DESCRIPTION:	12/23/1988 SPILL REPORTED TO DNR Date the DNR was notified of the	e Spill incident.	
DATE:	12/23/1988	-	
		- C	ontinued on next page -

Target Property:	GATEWAY BLVD BELOIT WI 53511	J	OB: 367.18
		SPILLS	
SEARCH ID: 21	DIST/DIR: NON GC	ELEVATION:	MAP ID:
NAME: BROAD ST [HISTO] ADDRESS: BROAD ST BELOIT WI ROCK CONTACT:	RIC SPILL]	REV: ID1: ID2: STATUS: PHONE:	3/21/12 0454043336 04-54-043336 HISTORIC SPILL
SOURCE: WI DNR ACTION:	HISTORIC SPILL		
COMMENTS: DESCRIPTION:			41-14
DESCRIPTION:	This is a historic Spill Activity. Plea	ase contact DINK for the informa	uton.
DATE:	1/10/1989		
ACTION: COMMENTS:	SPILL CLOSED		
DESCRIPTION: vill close an activity.	No further action; RP is not required	l to conduct NR716 investigatio	n. NOTE: This is the ONLY action code that
SPILLER ACTION DESC:	Cleanup Method - Absorbent		
PILLER ACTION COMMENT:	SOIL		

Target Property:	GATEWAY BLVD BELOIT WI 53511	J	OB: 367.18	
		SPILLS		
SEARCH ID: 20	DIST/DIR: NON GC	ELEVATION:	MAP ID:	
NAME: BRIAN TACKETT S ADDRESS: STRAUSBURG and BELOIT WI ROCK		REV: ID1: ID2: STATUS:	3/21/12 0454556842 04-54-556842 CLOSED	
CONTACT: SOURCE: WI DNR		PHONE:		
<u>SITE INFORMATION</u>				
FID NUMBER: ACTIVITY NAME: START DATE:	NONE BRIAN TACKETT SPILL			
END DATE: LAST_ACTION:	2011-03-10			
JURISDICTION: ELIGBLE FOR PECFA FUNDS: DRY CLEANER:	DNR RR NO NO			
CO-CONTAMINATION: AST AT SITE: COMMERCE DATABASE TRAC	NO NO			
ACTIVITY COMMENTS *** AUTO-POPULATED FROM S	PILL SERTS SYSTEM. SPILL ID: 2011	0308SC54-1 ***		
CONTACT INFO:				
ROLE: CONTACT NAME:	RESPONSIBLE PARTY PERSONAL INFORMATION WITH 774 SALEM ST ROCKTON IL 61072	HELD		
ROLE: CONTACT NAME:	PROJECT MANAGER TED AMMAN 3911 FISH HATCHERY RD FITCHBURG			
ROLE: CONTACT NAME:	PROJECT MANAGER MICHAEL SCHMOLLER 3911 FISH HATCHERY RD FITCHBURG			
AGENCY ACTION				
DATE: ACTION: COMMENTS:	SPILLS QA/QC COMPLETED			
DESCRIPTION:	Date the QA/QC Review of this Spill	Activity was completed.		
DATE: ACTION:	3/8/2011 SPILL INCIDENT OCCURRED			
		- C	ontinued on next page -	

Target Property:	GATEWAY BLVD BELOIT WI 53511	\mathbf{J}_{i}	OB: 367.18
		SPILLS	
SEARCH ID: 20	DIST/DIR: NON GC	ELEVATION:	MAP ID:
NAME: BRIAN TACKETT SI ADDRESS: STRAUSBURG and BELOIT WI ROCK CONTACT: SOURCE: WI DNR	PILL	REV: ID1: ID2: STATUS: PHONE:	3/21/12 0454556842 04-54-556842 CLOSED
COMMENTS: DESCRIPTION:	Date the Spill occurred or the date re	ported to DNR if actual date unl	known.
DATE: ACTION: COMMENTS: DESCRIPTION:	3/8/2011 SPILL REPORTED TO DNR Date the DNR was notified of the Sp	ill incident.	
DATE: ACTION: COMMENTS: DESCRIPTION: will close an activity.	3/10/2011 SPILL CLOSED No further action; RP is not required	to conduct NR716 investigatior	n. NOTE: This is the ONLY action code that
SPILLER ACTION DESC:	Cleanup Method - Excavation		
SPILLER ACTION COMMENT:			
SPILLER ACTION DESC:	Flushed		
SPILLER ACTION COMMENT:	BY FD		

Target Property:	GATEWAY BL BELOIT WI 535			JOB: 367.1	8
			SPILLS		
SEARCH ID: 19	DIST/DIR:	NON GC	ELEVATION:		MAP ID:
NAME: BF GOODRICH FAI ADDRESS: BF GOODRICH FAI BELOIT WI CONTACT: SOURCE: WI DNR		IGINE DIV	REV: ID1: ID2: STATUS: PHONE:	3/21/12 0454253711 04-54-253711 CLOSED	
SITE INFORMATION					
FID NUMBER: ACTIVITY NAME: START DATE: END DATE: LAST_ACTION:	NONE BF GOODR 2000-05-30	ICH FAIRBANK	S MORSE ENGINE DIV		
JURISDICTION: ELIGBLE FOR PECFA FUNDS: DRY CLEANER: CO-CONTAMINATION: AST AT SITE: COMMERCE DATABASE TRAC	DNR RR NO NO NO KED: NO				
ACTIVITY COMMENTS					
CONTACT INFO:					
ROLE: CONTACT NAME:	RESPONSIBLE PA BF GOODRICH FA 701 WHITE AVE BELOIT WI 53511		SE ENGINE DIVISION		
ROLE: CONTACT NAME:	PROJECT MANAC TED AMMAN 3911 FISH HATCH FITCHBURG				
ROLE: CONTACT NAME:	RP CONTACT/AG JULIE GILSON 701 WHITE AVE BELOIT WI 53511	ENT			
AGENCY ACTION					
DATE: ACTION: COMMENTS: DESCRIPTION:	5/16/2000 SPILL INCIDENT (Date the Spill occur		ported to DNR if actual date u	nknown.	
DATE: ACTION:	5/16/2000 SPILL REPORTED	TO DNR			
			- (Continued on n	ext page -

Target Property:	GATEWAY BLVD BELOIT WI 53511	J	IOB: 367.18
		SPILLS	
SEARCH ID: 19	DIST/DIR: NON GC	ELEVATION:	MAP ID:
NAME: BF GOODRICH FAI ADDRESS: BF GOODRICH FAI BELOIT WI CONTACT: SOURCE: WI DNR	RBANKS MORSE ENGINE DIV IRBANKS MORSE	REV: ID1: ID2: STATUS: PHONE:	3/21/12 0454253711 04-54-253711 CLOSED
COMMENTS: DESCRIPTION:	Date the DNR was notified of the Spil	l incident.	
DATE: ACTION: COMMENTS: DESCRIPTION: will close an activity.	5/30/2000 SPILL CLOSED No further action; RP is not required to	o conduct NR716 investigatio	n. NOTE: This is the ONLY action code that
SPILLER ACTION DESC:	Containment		
SPILLER ACTION COMMENT:			
SPILLER ACTION DESC:	Contractor Hired		

Target Property:	GATEWAY BLVD BELOIT WI 53511	J	OB: 367.18	
		SPILLS		
SEARCH ID: 15	DIST/DIR: NON GC	ELEVATION:	MAP ID:	
NAME: ALLIANT ENERGY ADDRESS: 8301 S CR G BELOIT WI ROCK CONTACT: SOURCE: WI DNR		REV: ID1: ID2: STATUS: PHONE:	3/21/12 0454544152 04-54-544152 CLOSED	
<u>SITE INFORMATION</u>				
FID NUMBER: ACTIVITY NAME: START DATE: END DATE: LAST_ACTION:	NONE ALLIANT ENERGY 2005-04-28			
JURISDICTION: ELIGBLE FOR PECFA FUNDS: DRY CLEANER: CO-CONTAMINATION: AST AT SITE: COMMERCE DATABASE TRAC	DNR RR NO NO NO NO CKED: NO			
ACTIVITY COMMENTS				
CONTACT INFO:				
ROLE: CONTACT NAME:	RESPONSIBLE PARTY ALLIANT ENERGY 827 W BELOIT ROCK TOWNLINE 1 BELOIT WI 53511	RD		
ROLE: CONTACT NAME:	RP CONTACT/AGENT PAT HARTLEY 827 WBR TOWNLINE RD BELOIT WI 53511			
ROLE: CONTACT NAME:	PROJECT MANAGER TED AMMAN 3911 FISH HATCHERY RD FITCHBURG			
AGENCY ACTION				
DATE: ACTION: COMMENTS: DESCRIPTION:	4/4/2005 SPILL INCIDENT OCCURRED Date the Spill occurred or the date rep	orted to DNR if actual date un	known.	
DATE: ACTION:	4/4/2005 SPILL REPORTED TO DNR	_		
		- Ce	ontinued on next page -	

Target Property:	GATEWAY E BELOIT WI 53		J	OB: 367.18
			SPILLS	
SEARCH ID: 15	DIST/DIR:	NON GC	ELEVATION:	MAP ID:
NAME: ALLIANT ENERGY ADDRESS: 8301 S CR G BELOIT WI ROCK CONTACT: SOURCE: WI DNR			REV: ID1: ID2: STATUS: PHONE:	3/21/12 0454544152 04-54-544152 CLOSED
COMMENTS: DESCRIPTION:	Date the DNR wa	s notified of the Spil	l incident.	
DATE: ACTION: COMMENTS: DESCRIPTION: will close an activity.	4/28/2005 SPILL CLOSED No further action:	RP is not required t	o conduct NR716 investigation	n. NOTE: This is the ONLY action code that
SPILLER ACTION DESC:	Contractor Hired			
SPILLER ACTION COMMENT:	SUPERIOR ENV	L SVCS		
SPILLER ACTION DESC:	Cleanup Method	- Excavation		
SPILLER ACTION COMMENT:				
SPILLER ACTION DESC:	Cleanup Method	- Absorbent		
SPILLER ACTION COMMENT:				

Target Property:GATEWAY BLVDBELOIT WI 53511		JOB: 367.18		
	ç	SPILLS		
SEARCH ID: 14	DIST/DIR: NON GC	ELEVATION:	MAP ID:	
NAME: ALLIANT ENERGY ADDRESS: BLACKHAWK GEN BELOIT WI ROCK CONTACT: SOURCE: WI DNR	IERATING STATION	REV: ID1: ID2: STATUS: PHONE:	3/21/12 0454544149 04-54-544149 CLOSED	
<u>SITE INFORMATION</u>				
FID NUMBER: ACTIVITY NAME: START DATE: END DATE: LAST_ACTION:	NONE ALLIANT ENERGY 2005-04-28			
JURISDICTION: ELIGBLE FOR PECFA FUNDS: DRY CLEANER: CO-CONTAMINATION: AST AT SITE: COMMERCE DATABASE TRAC	DNR RR NO NO NO KED: NO			
ACTIVITY COMMENTS				
CONTACT INFO:				
ROLE: CONTACT NAME:	RP CONTACT/AGENT PAT HARTLEY 827 WBR TOWNLINE RD BELOIT WI 53511			
ROLE: CONTACT NAME:	RESPONSIBLE PARTY ALLIANT ENERGY 827 W BELOIT ROCK TOWNLINE RI BELOIT WI 53511	D		
ROLE: CONTACT NAME:	PROJECT MANAGER TED AMMAN 3911 FISH HATCHERY RD FITCHBURG			
AGENCY ACTION				
DATE: ACTION: COMMENTS: DESCRIPTION:	4/18/2005 SPILL INCIDENT OCCURRED Date the Spill occurred or the date repor	rted to DNR if actual date unl	cnown.	
DATE: ACTION:	4/18/2005 SPILL REPORTED TO DNR			
		- Ca	ntinued on next page -	

Target Property:	GATEWAY BLVD BELOIT WI 53511	J	OB: 367.18
		SPILLS	
SEARCH ID: 14	DIST/DIR: NON GC	ELEVATION:	MAP ID:
BELOIT WI ROCK CONTACT:	T NERATING STATION	REV: ID1: ID2: STATUS: PHONE:	3/21/12 0454544149 04-54-544149 CLOSED
OURCE: WI DNR COMMENTS: DESCRIPTION:	Date the DNR was notified of the	e Spill incident.	
DATE: .CTION: :OMMENTS:	4/28/2005 SPILL CLOSED		
DESCRIPTION: <i>i</i> ll close an activity.	No further action; RP is not requ	uired to conduct NR716 investigation	NOTE: This is the ONLY action code that
PILLER ACTION DESC:	Monitor		

Target Property:	GATEWAY BLVD BELOIT WI 53511	J	JOB: 367.18	
		SPILLS		
SEARCH ID: 13	DIST/DIR: NON GC	ELEVATION:	MAP ID:	
NAME: 4403 CTH S SPILL ADDRESS: 4403 COUNTY RO TURTLE WI ROCK CONTACT: SOURCE: WI DNR		REV: ID1: ID2: STATUS: PHONE:	3/21/12 04545554359 04-54-554359 CLOSED	
SITE INFORMATION				
FID NUMBER: ACTIVITY NAME: START DATE: END DATE: LAST_ACTION:	NONE 4403 CTH S SPILL 2009-10-27			
JURISDICTION: ELIGBLE FOR PECFA FUNDS DRY CLEANER: CO-CONTAMINATION: AST AT SITE: COMMERCE DATABASE TRA	NO NO NO			
ACTIVITY COMMENTS *** AUTO-POPULATED FROM a	SPILL SERTS SYSTEM. SPILL ID: 200	90921SC54-1 ***		
CONTACT INFO:				
ROLE: CONTACT NAME:	PROJECT MANAGER TED AMMAN 3911 FISH HATCHERY RD FITCHBURG			
ROLE: CONTACT NAME:	PROJECT MANAGER MICHAEL SCHMOLLER 3911 FISH HATCHERY RD FITCHBURG			
ROLE: CONTACT NAME:	RESPONSIBLE PARTY PERSONAL INFORMATION WITH UNKNOWN UNKNOWN WI	IHELD		
ROLE: CONTACT NAME:	FORMER PROJECT MANAGER CONSTANTINE TSORIS 3911 FISH HATCHERY RD FITCHBURG WI 53711			
AGENCY ACTION				

Target Property:	GATEWAY BLVD BELOIT WI 53511	J	OB: 367.18
		SPILLS	
SEARCH ID: 13	DIST/DIR: NON GC	ELEVATION:	MAP ID:
NAME: 4403 CTH S SPILL ADDRESS: 4403 COUNTY ROA TURTLE WI ROCK CONTACT: SOURCE: WI DNR	D S RD S	REV: ID1: ID2: STATUS: PHONE:	3/21/12 0454554359 04-54-554359 CLOSED
COMMENTS: DESCRIPTION:	Date the QA/QC Review of this Spill	Activity was completed.	
DATE: ACTION: COMMENTS: DESCRIPTION:	9/21/2009 SPILL INCIDENT OCCURRED Date the Spill occurred or the date re	ported to DNR if actual date un	known.
DATE: ACTION: COMMENTS: DESCRIPTION:	9/21/2009 SPILL REPORTED TO DNR Date the DNR was notified of the Sp	ill incident.	
DATE: ACTION: COMMENTS: DESCRIPTION: will close an activity.	10/27/2009 SPILL CLOSED No further action; RP is not required	to conduct NR716 investigation	n. NOTE: This is the ONLY action code that
SPILLER ACTION DESC:	No Action Taken		
SPILLER ACTION COMMENT:	SPILLED LIQUIDS HAD ALREAD	Y MOVED DOWN STREAM	
SPILLER ACTION DESC:	Other		
SPILLER ACTION COMMENT:	VEHICLE REMOVED FROM STRE	EAM	

Target Property:	GATEWAY BLVD BELOIT WI 53511	J	OB: 367.18
		SPILLS	
SEARCH ID: 12	DIST/DIR: NON GC	ELEVATION:	MAP ID:
NAME: 4 MI W OF TN [HIS ADDRESS: 4 MILES WEST OF BELOIT WI ROCK CONTACT: SOURCE: WI DNR		REV: ID1: ID2: STATUS: PHONE:	3/21/12 0454037211 04-54-037211 HISTORIC SPILL
SITE INFORMATION			
FID NUMBER: ACTIVITY NAME: START DATE: END DATE: LAST_ACTION:	NONE 4 MI W OF TN [HISTORIC S	SPILL]	
JURISDICTION: ELIGBLE FOR PECFA FUNDS: DRY CLEANER: CO-CONTAMINATION: AST AT SITE: COMMERCE DATABASE TRAC	NO NO NO		
ACTIVITY COMMENTS OLD SPILL ID: 780128-01 HISTOI IN SC REGION FOR FILE INFORM		NOT BE NECESSARY. PLEA	ASE CONTACT DNR SPILL COORDINATOR
CONTACT INFO:			
ROLE: CONTACT NAME:	RESPONSIBLE PARTY MOBIL DISTRIBUTIONS		
	CLINTON WI		
ROLE: CONTACT NAME:	PROJECT MANAGER TED AMMAN 3911 FISH HATCHERY RD FITCHBURG		
AGENCY ACTION			
DATE: ACTION: COMMENTS: DESCRIPTION:	1/28/1978 SPILL INCIDENT OCCURRED Auto populated via migration process Date the Spill occurred or the date rep		known.
DATE: ACTION: COMMENTS:	1/28/1978 SPILL REPORTED TO DNR		
DESCRIPTION:	Date the DNR was notified of the Spi	ll incident.	
DATE:	1/28/1978	- C	ontinued on next page -
			······································

MAP ID: 3/21/12 0454037211 04-54-037211 HISTORIC SPILL mation.
3/21/12 0454037211 04-54-037211 HISTORIC SPILL
0454037211 04-54-037211 HISTORIC SPILL
mation.

Target Property:	GATEWAY BLVD BELOIT WI 53511	J	IOB: 367.18
		SPILLS	
SEARCH ID: 25	DIST/DIR: NON GC	ELEVATION:	MAP ID:
NAME: FAST TRANSPOR ADDRESS: I-90 EXIT 185 B BELOIT WI 53511 ROCK CONTACT: SOURCE: WI DA THE SOURCE FOR THIS SPIL STATUS:		REV: ID1: ID2: STATUS: PHONE: IENT OF AGRICULTURE, TR	2/15/12 AG-05556013101 CLOSED SPILL CASES ADE AND CONSUMER PROTECTIION

Target Property:	GATEWAY BLVD BELOIT WI 53511	JOB: 367.18		
		SPILLS		
SEARCH ID: 51	DIST/DIR: NON GC	ELEVATION:	MAP ID:	
NAME: WE ENERGIES SP ADDRESS: HWY 140 and DEI BELOIT WI ROCK CONTACT: SOURCE: WI DNR		REV: ID1: ID2: STATUS: PHONE:	3/21/12 0454552938 04-54-552938 CLOSED	
SITE INFORMATION				
FID NUMBER: ACTIVITY NAME: START DATE: END DATE: LAST_ACTION: JURISDICTION: ELIGBLE FOR PECFA FUNDS DRY CLEANER: CO-CONTAMINATION: AST AT SITE: COMMERCE DATABASE TRA	NO NO NO			
<u>CONTACT INFO:</u> ROLE: CONTACT NAME:	PROJECT MANAGER TED AMMAN 3911 FISH HATCHERY RD			
ROLE: CONTACT NAME:	FITCHBURG RESPONSIBLE PARTY WE ENERGIES 231 W MICHIGAN ST MILWAUKEE WI 53203			
ROLE: CONTACT NAME:	FORMER PROJECT MANAGER CONSTANTINE TSORIS 3911 FISH HATCHERY RD FITCHBURG WI 53711			
ROLE: CONTACT NAME:	PROJECT MANAGER MICHAEL SCHMOLLER 3911 FISH HATCHERY RD FITCHBURG			
AGENCY ACTION				
AGENCIACIION				

Target Property:	GATEWAY BL BELOIT WI 5351		J	OB: 367.18
		S	PILLS	
SEARCH ID: 51	DIST/DIR: N	ION GC	ELEVATION:	MAP ID:
NAME: WE ENERGIES SPII ADDRESS: HWY 140 and DELC BELOIT WI ROCK CONTACT: SOURCE: WI DNR			REV: ID1: ID2: STATUS: PHONE:	3/21/12 0454552938 04-54-552938 CLOSED
COMMENTS: DESCRIPTION:	Date the QA/QC Rev	view of this Spill Act	ivity was completed.	
DATE: ACTION: COMMENTS: DESCRIPTION:	5/12/2008 SPILL INCIDENT O Date the Spill occurr		d to DNR if actual date un	known.
DATE: ACTION: COMMENTS: DESCRIPTION:	5/13/2008 SPILL REPORTED 7 Date the DNR was no		cident.	
DATE: ACTION: COMMENTS: DESCRIPTION: will close an activity.	11/24/2008 SPILL CLOSED No further action; RI	? is not required to co	onduct NR716 investigation	n. NOTE: This is the ONLY action code that
SPILLER ACTION DESC:	Repairs Made			
SPILLER ACTION COMMENT:				
SPILLER ACTION DESC: SPILLER ACTION COMMENT:	Flow Stopped			
SFILLER ACTION COMMENT:				

Target Property	GATEWAY BLVD BELOIT WI 53511	J	IOB: 367.18
		SPILLS	
SEARCH ID: 49	DIST/DIR: NON GC	ELEVATION:	MAP ID:
	K CONST SITE SPILL REEK CONSTRUCTION	REV: ID1: ID2: STATUS: PHONE:	3/21/12 0454550126 04-54-550126 CLOSED
SITE INFORMATION			
FID NUMBER: ACTIVITY NAME: START DATE: END DATE: LAST_ACTION:	NONE TURTLE CREEK CONS 2007-09-05	ST SITE SPILL	
JURISDICTION: ELIGBLE FOR PECFA FUN DRY CLEANER: CO-CONTAMINATION: AST AT SITE: COMMERCE DATABASE T	NO NO NO		
ACTIVITY COMMENTS *** AUTO-POPULATED FRO CONTACT INFO:	M SPILL SERTS SYSTEM. SPILL ID:	20070709SC54-1 ***	
ROLE: CONTACT NAME:	PROJECT MANAGER TED AMMAN 3911 FISH HATCHERY RD FITCHBURG		
AGENCY ACTION			
DATE: ACTION: COMMENTS: DESCRIPTION:	SPILLS QA/QC COMPLETED Date the QA/QC Review of this	Spill Activity was completed.	
DATE: ACTION: COMMENTS: DESCRIPTION:	7/9/2007 SPILL INCIDENT OCCURRED EXACT DATE UNK Date the Spill occurred or the da	te reported to DNR if actual date ur	ıknown.
DATE: ACTION: COMMENTS: DESCRIPTION:	7/9/2007 SPILL REPORTED TO DNR Date the DNR was notified of th	e Spill incident.	
DATE: ACTION:	9/5/2007 SPILL CLOSED		
		- C	ontinued on next page -

Target Property:	GATEWAY BLVD BELOIT WI 53511	JOI	B: 367.18
		SPILLS	
SEARCH ID: 49	DIST/DIR: NON GC	ELEVATION:	MAP ID:
AME: TURTLE CREEK C ADDRESS: BY TURTLE CREE BELOIT WI ROCK CONTACT: OURCE: WI DNR	CONST SITE SPILL EK CONSTRUCTION	ID1: 04 ID2: 04	/21/12 454550126 4-54-550126 LOSED
COMMENTS: DESCRIPTION: vill close an activity.	No further action; RP is not required	to conduct NR716 investigation. N	OTE: This is the ONLY action code that
PILLER ACTION DESC:	No Action Needed		
PILLER ACTION COMMENT			

Target Property:	GATEWAY BLVD BELOIT WI 53511	J	OB: 367.18	
		SPILLS		
SEARCH ID: 48	DIST/DIR: NON GC	ELEVATION:	MAP ID:	
NAME: TURTLE CREEK BI ADDRESS: CRANSTON RD BELOIT WI ROCK CONTACT: SOURCE: WI DNR	RIDGE	REV: ID1: ID2: STATUS: PHONE:	3/21/12 0454384735 04-54-384735 CLOSED	
SITE INFORMATION				
FID NUMBER: ACTIVITY NAME: START DATE: END DATE: LAST_ACTION:	NONE TURTLE CREEK BRIDGE 2002-09-17			
JURISDICTION: ELIGBLE FOR PECFA FUNDS: DRY CLEANER: CO-CONTAMINATION: AST AT SITE: COMMERCE DATABASE TRAC	NO NO NO			
ACTIVITY COMMENTS				
CONTACT INFO:				
ROLE: CONTACT NAME:	RESPONSIBLE PARTY ZENITH TECH INC PO BOX 1632 WAUKESHA WI 53187			
ROLE: CONTACT NAME:	PROJECT MANAGER TED AMMAN 3911 FISH HATCHERY RD FITCHBURG			
AGENCY ACTION				
DATE: ACTION: COMMENTS: DESCRIPTION:	9/1/2002 SPILL INCIDENT OCCURRED Date the Spill occurred or the date repo	rted to DNR if actual data un	known	
			KIIOWII.	
DATE: ACTION: COMMENTS: DESCRIPTION:	9/1/2002 SPILL REPORTED TO DNR Date the DNR was notified of the Spill	incident.		
DATE: ACTION:	9/17/2002 SPILL CLOSED			
		- Ca	ontinued on next page -	

Target Property:	GATEWAY BLVD BELOIT WI 53511	J	OB: 367.18
		SPILLS	
SEARCH ID: 48	DIST/DIR: NON GC	ELEVATION:	MAP ID:
NAME: TURTLE CREEK E ADDRESS: CRANSTON RD BELOIT WI ROCK CONTACT: SOURCE: WI DNR	BRIDGE	REV: ID1: ID2: STATUS: PHONE:	3/21/12 0454384735 04-54-384735 CLOSED
COMMENTS: DESCRIPTION: will close an activity.	No further action; RP is not required	d to conduct NR716 investigation	n. NOTE: This is the ONLY action code that
SPILLER ACTION DESC:	No Action Needed		
SPILLER ACTION COMMENT	`:		

Target Property:	GATEWAY BLVD BELOIT WI 53511	JOI	3: 367.18
	S	SPILLS	
SEARCH ID: 47	DIST/DIR: NON GC	ELEVATION:	MAP ID:
NAME: TOWN LINE RD ADDRESS: TOWNLINE AVE BELOIT WI		ID1: 04 ID2: 04	21/12 454044560 4-54-044560 LOSED
CONTACT: SOURCE: WI DNR		PHONE:	
SITE INFORMATION			
FID NUMBER: ACTIVITY NAME: START DATE: END DATE: LAST_ACTION:	NONE TOWN LINE RD 1990-04-30		
JURISDICTION: ELIGBLE FOR PECFA FUNDS: DRY CLEANER: CO-CONTAMINATION: AST AT SITE: COMMERCE DATABASE TRAC	DNR RR NO NO NO C KED: NO		
ACTIVITY COMMENTS OLD SPILL ID: 900410-03 HISTOF IN SC REGION FOR FILE INFORM		T BE NECESSARY. PLEASE	CONTACT DNR SPILL COORDINATOR
CONTACT INFO:			
ROLE: CONTACT NAME:	RESPONSIBLE PARTY WISCONSIN POWER and LIGHT		
	BARABOO WI		
ROLE: CONTACT NAME:	PROJECT MANAGER TED AMMAN 3911 FISH HATCHERY RD FITCHBURG		
AGENCY ACTION			
DATE: ACTION: COMMENTS: DESCRIPTION:	4/10/1990 SPILL INCIDENT OCCURRED Auto populated via migration process Date the Spill occurred or the date repor	ted to DNR if actual date unknow	vn.
DATE: ACTION: COMMENTS:	4/10/1990 SPILL REPORTED TO DNR		
DESCRIPTION:	Date the DNR was notified of the Spill i	ncident.	
DATE:	4/30/1990		
		- Conti	nued on next page -

Target Property:	GATEWAY E BELOIT WI 53		J	OB: 367.18	
		S	SPILLS		
SEARCH ID: 47	DIST/DIR:	NON GC	ELEVATION:	MAP ID:	
NAME: TOWN LINE RD ADDRESS: TOWNLINE AVE BELOIT WI CONTACT: SOURCE: WI DNR			REV: ID1: ID2: STATUS: PHONE:	3/21/12 0454044560 04-54-044560 CLOSED	
ACTION:	SPILL CLOSED				
COMMENTS: DESCRIPTION: will close an activity.	No further action;	RP is not required to	conduct NR716 investigation	a. NOTE: This is the ONLY action	on code that
SPILLER ACTION DESC:	Repairs Made				
SPILLER ACTION COMMENT:					
SPILLER ACTION DESC:	Flow Stopped				
SPILLER ACTION COMMENT:					
SPILLER ACTION DESC:	Cleanup Method	- Excavation			
SPILLER ACTION COMMENT:	12 CUBIC YARE	DS			

Target Property:	rget Property: GATEWAY BLVD BELOIT WI 53511		JOB: 367.18		
		SPILLS			
SEARCH ID: 46	DIST/DIR: NON GC	ELEVATION:	MAP ID:		
NAME: SHIRLAND AVE PU ADDRESS: SHIRLAND AVE BELOIT WI CONTACT: SOURCE:	UMP STATION [HISTORIC]	REV: ID1: ID2: STATUS: PHONE:	5/1/05 0454046776 04-54-046776 OPEN		
<u>SITE INFORMATION</u>					
CONTACT INFORMATION					
	AMMAN, TED PROJECT MANAGER				
	,				
	CITY OF BELOIT RESPONSIBLE PARTY				
	,				
FID NUMBER: ACTIVITY NAME: PRIORITY: RISK: INCIDENT TIME: REPORTED TIME:	SHIRLAND AVE PUMP ST 02/06/1992 06:30:00 pm	ATION [HISTORIC]			
NOTIFIED DNR IMMED: DNR INVESTIGATOR: RESOURCE DAMAGE: DAMAGE COMMENT:					
SPILL CAUSE:					
SPILL COMMENT:					
SPILL SOURCE SUBSTANCE INFORMATION					
NAME: AMOUNT RELEASED: RECOVERED: ERP DI SPILL ACTION INFORMATION	ERP		DESCRIPTION: OTHER 27905 G		
IMPACT INFORMATION					
DESCRIPTION:	CONTAINED/RECOVEREI)			
COMMENT:	CONTAINED/RECOVEREI)			
ACTION:	CLEANUP METHOD				
COMMENT:	CONTAINED/RECOVEREI)			
		-	Continued on next page -		

Target Property:	GATEWAY BLVD BELOIT WI 53511	J	OB: 367.18
		SPILLS	
SEARCH ID: 46	DIST/DIR: NON G	C ELEVATION:	MAP ID:
ADDRESS: SHIRLAND AVE BELOIT WI CONTACT:	UMP STATION [HISTORIC]	REV: ID1: ID2: STATUS: PHONE:	5/1/05 0454046776 04-54-046776 OPEN
SOURCE: ACTION INFORMATION			
NAME:	HISTORIC SPILL	DATE OCCURRED: 02/	06/1992
DESCRIPTION:		l Activity. Please contact DNR for file	
COMMENT:	This is a historic opri-	Theory, Thease condict Divicitor inc	
NAME:	NOTIFICATION	DATE OCCURRED: 02/	06/1992
DESCRIPTION:	Date the DNR is notif	fied of the discovery of the contamination	on.

	GATEWAY BLVD BELOIT WI 53511	J	IOB: 367.18	3
		SPILLS		
SEARCH ID: 45	DIST/DIR: NON GC	ELEVATION:		MAP ID:
NAME: ROSEDALE TRAN ADDRESS: I-39, EXIT 183 BELOIT WI ROCK CONTACT: SOURCE: WI DNR	SPORT INC SPILL	REV: ID1: ID2: STATUS: PHONE:	3/21/12 0454556295 04-54-556295 CLOSED	
<u>SITE INFORMATION</u>				
FID NUMBER: ACTIVITY NAME: START DATE: END DATE: LAST_ACTION:	NONE ROSEDALE TRANSPORT 2010-11-04	INC SPILL		
JURISDICTION: ELIGBLE FOR PECFA FUNDS: DRY CLEANER: CO-CONTAMINATION: AST AT SITE: COMMERCE DATABASE TRA	NO NO NO			
ACTIVITY COMMENTS *** AUTO-POPULATED FROM S CONTACT INFO:	SPILL SERTS SYSTEM. SPILL ID: 20	101024SC54-1 ***		
<u>CONTACT INFO:</u>				
ROLE: CONTACT NAME:	PROJECT MANAGER MICHAEL SCHMOLLER 3911 FISH HATCHERY RD FITCHBURG			
	RESPONSIBLE PARTY ROSEDALE TRANSPORT INC PO BOX 3427 ATTN: KEVIN CUI DALTON GA 30719	RRIE		
CONTACT NAME: ROLE:	RESPONSIBLE PARTY ROSEDALE TRANSPORT INC PO BOX 3427 ATTN: KEVIN CUI	RRIE		
CONTACT NAME: ROLE: CONTACT NAME:	RESPONSIBLE PARTY ROSEDALE TRANSPORT INC PO BOX 3427 ATTN: KEVIN CUH DALTON GA 30719 PROJECT MANAGER TED AMMAN 3911 FISH HATCHERY RD	RIE		
ROLE: CONTACT NAME: ROLE: CONTACT NAME: AGENCY ACTION DATE: ACTION: COMMENTS: DESCRIPTION:	RESPONSIBLE PARTY ROSEDALE TRANSPORT INC PO BOX 3427 ATTN: KEVIN CUH DALTON GA 30719 PROJECT MANAGER TED AMMAN 3911 FISH HATCHERY RD			
CONTACT NAME: ROLE: CONTACT NAME: <u>AGENCY ACTION</u> DATE: ACTION: COMMENTS:	RESPONSIBLE PARTY ROSEDALE TRANSPORT INC PO BOX 3427 ATTN: KEVIN CUR DALTON GA 30719 PROJECT MANAGER TED AMMAN 3911 FISH HATCHERY RD FITCHBURG SPILLS QA/QC COMPLETED			

Target Property:	GATEWAY BLVD BELOIT WI 53511	J	JOB: 367.18			
SPILLS						
SEARCH ID: 45	DIST/DIR: NON GC	ELEVATION:	MAP ID:			
NAME: ROSEDALE TRANSI ADDRESS: I-39, EXIT 183 BELOIT WI ROCK CONTACT: SOURCE: WI DNR	PORT INC SPILL	REV: ID1: ID2: STATUS: PHONE:	3/21/12 0454556295 04-54-556295 CLOSED			
COMMENTS: DESCRIPTION:	Date the Spill occurred or the date repo	orted to DNR if actual date ur	ıknown.			
DATE: ACTION: COMMENTS: DESCRIPTION:	10/24/2010 SPILL REPORTED TO DNR Date the DNR was notified of the Spil	l incident.				
DATE: ACTION: COMMENTS: DESCRIPTION: will close an activity.	11/4/2010 SPILL CLOSED No further action; RP is not required to	o conduct NR716 investigatio	on. NOTE: This is the ONLY action code that			
SPILLER ACTION DESC:	Vacuum					
SPILLER ACTION COMMENT:						
SPILLER ACTION DESC:	Cleanup Method - Absorbent					
SPILLER ACTION COMMENT:	ALL ACTIONS TAKEN BY TRANS	ENVIRONMENTAL				
SPILLER ACTION DESC:	Boom					
SPILLER ACTION COMMENT:						
SPILLER ACTION DESC:	Waste Destination					
SPILLER ACTION COMMENT:	WATER/FUEL MIX TO IPC/CHEMW	VORKS - ROCKFORD, IL				

Target Property:GATEWAY BLVDBELOIT WI 53511		D	JOB: 367.18		
		SPILL	S		
SEARCH ID: 50	DIST/DIR: NC	ON GC ELI	EVATION:		MAP ID:
NAME: WASTE MANAGEM ADDRESS: INTER OF HWY 81 BELOIT WI ROCK CONTACT: SOURCE: WI DNR			REV: ID1: ID2: STATUS: PHONE:	3/21/12 0454550219 04-54-550219 CLOSED	
<u>SITE INFORMATION</u>					
FID NUMBER: ACTIVITY NAME: START DATE: END DATE: LAST_ACTION:	NONE WASTE MANA 2007-09-27	AGEMENT SPILL			
JURISDICTION: ELIGBLE FOR PECFA FUNDS: DRY CLEANER: CO-CONTAMINATION: AST AT SITE: COMMERCE DATABASE TRAC	DNR RR NO NO NO C KED: NO				
ACTIVITY COMMENTS *** AUTO-POPULATED FROM S CONTACT INFO:	PILL SERTS SYSTEM. S	SPILL ID: 20070918SC54	-1 ***		
ROLE: CONTACT NAME:	RP CONTACT/AGEN GREG KAMINSKI W124 N8925 BOUND MENOMONEE FALLS	OARY RD			
ROLE: CONTACT NAME:	PROJECT MANAGER TED AMMAN 3911 FISH HATCHER FITCHBURG				
ROLE: CONTACT NAME:	RESPONSIBLE PART WASTE MANAGEME W124 N8925 BOUND MENOMONEE FALLS	ENT INC DARY RD			
AGENCY ACTION					
DATE: ACTION: COMMENTS: DESCRIPTION:	SPILLS QA/QC COMF Date the QA/QC Revie	PLETED w of this Spill Activity w	as completed.		
DATE: ACTION:	9/18/2007 SPILL INCIDENT OCC	CURRED			
			- C	ontinued on n	ext page -

Target Property:	GATEWAY BLVD BELOIT WI 53511	J	OB: 367.18				
SPILLS							
EARCH ID: 50	DIST/DIR: NON GC	ELEVATION:	MAP ID:				
AME: WASTE MANAGEM DDRESS: INTER OF HWY 81 BELOIT WI ROCK ONTACT: OURCE: WI DNR		REV: ID1: ID2: STATUS: PHONE:	3/21/12 0454550219 04-54-550219 CLOSED				
OMMENTS: DESCRIPTION:	Date the Spill occurred or the date rej	ported to DNR if actual date un	known.				
ATE: CTION: OMMENTS: DESCRIPTION:	9/18/2007 SPILL REPORTED TO DNR Date the DNR was notified of the Spi	ll incident.					
ATE: CTION: OMMENTS: DESCRIPTION: ill close an activity.	9/27/2007 SPILL CLOSED No further action; RP is not required	to conduct NR716 investigatio	n. NOTE: This is the ONLY action code that				
PILLER ACTION DESC:	Cleanup Method - Absorbent						
PILLER ACTION COMMENT:	OIL DRY						
PILLER ACTION DESC:	Contractor Hired						
PILLER ACTION COMMENT:							

Target Property:GATEWAY BLVDBELOIT WI 53511		JOB: 367.18		
		SPILLS		
SEARCH ID: 43	DIST/DIR: NON GC	ELEVATION:	MAP ID:	
NAME: ROCK CNTY HWY I ADDRESS: EAST SIDE OF RIV BELOIT WI ROCK CONTACT: SOURCE: WI DNR		REV: ID1: ID2: STATUS: PHONE:	3/21/12 0454281109 04-54-281109 CLOSED	
SITE INFORMATION				
FID NUMBER: ACTIVITY NAME: START DATE: END DATE: LAST_ACTION:	NONE ROCK CNTY HWY DEPT 2001-08-27			
JURISDICTION: ELIGBLE FOR PECFA FUNDS: DRY CLEANER: CO-CONTAMINATION: AST AT SITE: COMMERCE DATABASE TRAC	DNR RR NO NO NO KED: NO			
ACTIVITY COMMENTS HYDRAULIC FLUID SPILL				
CONTACT INFO:				
ROLE: CONTACT NAME:	PROJECT MANAGER TED AMMAN 3911 FISH HATCHERY RD FITCHBURG			
ROLE: CONTACT NAME:	RESPONSIBLE PARTY ROCK CO HWY DEPT 3715 NEWVILLE RD JANESVILLE WI 53545			
ROLE: CONTACT NAME:	RP CONTACT/AGENT MICHAEL TURK 3715 NEWVILLE RD JANESVILLE WI 53545			
AGENCY ACTION				
DATE: ACTION: COMMENTS: DESCRIPTION:	7/24/2001 SPILL INCIDENT OCCURRED Date the Spill occurred or the date repo	rted to DNR if actual date un	known.	
DATE: ACTION:	7/24/2001 SPILL REPORTED TO DNR			
		- Ca	ontinued on next page -	

Target Property:	GATEWAY BLVD BELOIT WI 53511	J	OB: 367.18					
SPILLS								
SEARCH ID: 43	DIST/DIR: NON GC	ELEVATION:	MAP ID:					
NAME: ROCK CNTY HWY ADDRESS: EAST SIDE OF RIV BELOIT WI ROCK CONTACT: SOURCE: WI DNR		REV: ID1: ID2: STATUS: PHONE:	3/21/12 0454281109 04-54-281109 CLOSED					
COMMENTS: DESCRIPTION:	Date the DNR was notified of the Spill	incident.						
DATE: ACTION: COMMENTS: DESCRIPTION: will close an activity.	8/27/2001 SPILL CLOSED No further action; RP is not required to	o conduct NR716 investigation	n. NOTE: This is the ONLY action code that					
SPILLER ACTION DESC:	Contractor Hired							
SPILLER ACTION COMMENT:	County Hwy Dept							
SPILLER ACTION DESC:	Cleanup Method - Absorbent							
SPILLER ACTION COMMENT:	excavate soil							

Target Property:	GATEWAY BI BELOIT WI 535		J	JOB: 367.18			
SPILLS							
SEARCH ID: 42	DIST/DIR:	NON GC	ELEVATION:	MAP ID:			
ADDRESS: ROCK 150 TOWNI BELOIT WI ROCK CONTACT:	INE RD RR 3 [HISTC JINE RD	RIC]	REV: ID1: ID2: STATUS: PHONE:	3/21/12 0454043297 04-54-043297 HISTORIC SPILL			
SOURCE: WI DNR							
FID NUMBER: ACTIVITY NAME: START DATE: END DATE: LAST_ACTION:	NONE ROCK 150 1988-12-05		RR 3 [HISTORIC]				
JURISDICTION: ELIGBLE FOR PECFA FUNDS: DRY CLEANER: CO-CONTAMINATION: AST AT SITE: COMMERCE DATABASE TRAC	NO NO NO						
ACTIVITY COMMENTS OLD SPILL ID: 881202-03 HISTOI IN SC REGION FOR FILE INFORM		R ACTION MAY	NOT BE NECESSARY. PLE.	ASE CONTACT DNR SPILL COORDINATOR			
CONTACT INFO:							
ROLE: CONTACT NAME:	PROJECT MANAG TED AMMAN 3911 FISH HATCH FITCHBURG						
ROLE: CONTACT NAME:	RESPONSIBLE PA WISCONSIN POW		0				
AGENCY ACTION							
DATE: ACTION: COMMENTS: DESCRIPTION:	12/2/1988 SPILL INCIDENT Auto populated via Date the Spill occu	migration process	s ported to DNR if actual date u	nknown.			
DATE: ACTION: COMMENTS: DESCRIPTION:	12/2/1988 SPILL REPORTED Date the DNR was		ill incident.				
DATE:	12/2/1988		- C	ontinued on next page -			

Target Property:	GATEWAY BLVD JOB: 367.18 BELOIT WI 53511				
		SPILLS			
SEARCH ID: 42	DIST/DIR: NON GC	ELEVATION:	MAP ID:		
NAME: ROCK 150 TOWNL ADDRESS: ROCK 150 TOWNI BELOIT WI ROCK CONTACT: SOURCE: WI DNR	LINE RD RR 3 [HISTORIC] LINE RD	REV: ID1: ID2: STATUS: PHONE:	3/21/12 0454043297 04-54-043297 HISTORIC SPILL		
ACTION:	HISTORIC SPILL				
COMMENTS: DESCRIPTION:	This is a historic Spill Activity. Pleas	se contact DNR for file information	ation.		
DATE: 12/5/1988 ACTION: SPILL CLOSED COMMENTS: DESCRIPTION: No further action; RP is not required to conduct NR716 investigation. NOTE: This is the ONLY action					
will close an activity.					
SPILLER ACTION DESC: SPILLER ACTION COMMENT:	Cleanup Method - Absorbent				

Target Property:	GATEWAY BLVD BELOIT WI 53511	JO	B: 367.18
		SPILLS	
SEARCH ID: 38	DIST/DIR: NON GC	ELEVATION:	MAP ID:
NAME: PRAIRIE AVE CON ADDRESS: TOWN LINE RD BELOIT WI ROCK CONTACT: SOURCE: WI DNR	CRETE	ID1: (ID2: (3/21/12)454461558)4-54-461558 CLOSED
<u>SITE INFORMATION</u>			
FID NUMBER: ACTIVITY NAME: START DATE: END DATE: LAST_ACTION:	NONE PRAIRIE AVE CONCRETE 2003-05-30		
JURISDICTION: ELIGBLE FOR PECFA FUNDS: DRY CLEANER: CO-CONTAMINATION: AST AT SITE: COMMERCE DATABASE TRAC ACTIVITY COMMENTS	DNR RR NO NO NO CKED: NO		
<u>CONTACT INFO:</u>			
ROLE: CONTACT NAME:	RP CONTACT/AGENT EBEN (BUTCH) HANSON 3527 S PRAIRIE AVE BELOIT WI 53511		
ROLE: CONTACT NAME:	RESPONSIBLE PARTY PRAIRIE AVE CONCRETE (PAC) 3527 S PRAIRIE AVE BELOIT WI 53511		
ROLE: CONTACT NAME:	PROJECT MANAGER TED AMMAN 3911 FISH HATCHERY RD FITCHBURG		
AGENCY ACTION			
DATE: ACTION: COMMENTS: DESCRIPTION:	5/21/2003 SPILL INCIDENT OCCURRED Date the Spill occurred or the date repo	rted to DNR if actual date unkno	own.
DATE: ACTION:	5/21/2003 SPILL REPORTED TO DNR		
		- Cont	tinued on next page -

Target Property:	GATEWAY BLVD JOB: 367.18 BELOIT WI 53511				
		SPILLS			
SEARCH ID: 38	DIST/DIR: NON GC	ELEVATION:	MAP ID:		
NAME: PRAIRIE AVE CON ADDRESS: TOWN LINE RD BELOIT WI ROCK CONTACT: SOURCE: WI DNR	CRETE	REV: ID1: ID2: STATUS: PHONE:	3/21/12 0454461558 04-54-461558 CLOSED		
COMMENTS: DESCRIPTION:	Date the DNR was notified of the Spi	ll incident.			
DATE: ACTION: COMMENTS: DESCRIPTION: will close an activity.	5/30/2003 SPILL CLOSED No further action; RP is not required	to conduct NR716 investigatio	n. NOTE: This is the ONLY action code that		
SPILLER ACTION DESC:	Contractor Hired				
SPILLER ACTION COMMENT:	McMann Construction				
SPILLER ACTION DESC:	Cleanup Method - Absorbent				
SPILLER ACTION COMMENT:	sand and dirt				

Target Property:	GATEWAY BLVD JOB: 367.18 BELOIT WI 53511				
	S	SPILLS			
SEARCH ID: 30	DIST/DIR: NON GC	ELEVATION:	MAP ID:		
NAME: HWY 81 11 M W OF ADDRESS: WEST HWY 81 11 BELOIT WI CONTACT: SOURCE: WI DNR		REV: ID1: ID2: STATUS: PHONE:	3/21/12 0454251591 04-54-251591 CLOSED		
SITE INFORMATION					
FID NUMBER: ACTIVITY NAME: START DATE: END DATE: LAST_ACTION:	NONE HWY 81 11 M W OF BELOIT 2000-04-18				
JURISDICTION: ELIGBLE FOR PECFA FUNDS: DRY CLEANER: CO-CONTAMINATION: AST AT SITE: COMMERCE DATABASE TRAC	NO NO NO				
ACTIVITY COMMENTS					
CONTACT INFO:					
ROLE: CONTACT NAME:	RP CONTACT/AGENT JILL GUENTHER 7701 LEGACY DR PLANO TX 75024				
ROLE: CONTACT NAME:	RESPONSIBLE PARTY FRITO LAY INC 7701 LEGACY DR PLANO TX 75024-4099				
ROLE: CONTACT NAME:	PROJECT MANAGER TED AMMAN 3911 FISH HATCHERY RD FITCHBURG				
AGENCY ACTION					
DATE: ACTION: COMMENTS: DESCRIPTION:	3/19/2000 SPILL INCIDENT OCCURRED Date the Spill occurred or the date repor	ted to DNR if actual date un	known.		
DATE: ACTION:	3/19/2000 SPILL REPORTED TO DNR				
		- C	ontinued on next page -		

Target Property:	GATEWAY BLVD BELOIT WI 53511	JOB: 367.18			
		SPILLS			
SEARCH ID: 30	DIST/DIR: NON GC	ELEVATION:	MAP ID:		
NAME: HWY 81 11 M W OF ADDRESS: WEST HWY 81 11 M BELOIT WI CONTACT: SOURCE: WI DNR		REV: ID1: ID2: STATUS: PHONE:	3/21/12 0454251591 04-54-251591 CLOSED		
COMMENTS: DESCRIPTION:	Date the DNR was notified of the Spill	incident.			
DATE: ACTION: COMMENTS: DESCRIPTION: will close an activity.	4/18/2000 SPILL CLOSED No further action; RP is not required to	conduct NR716 investigation	n. NOTE: This is the ONLY action code that		
SPILLER ACTION DESC:	Cleanup Method - Absorbent				
SPILLER ACTION COMMENT:	env contractor / excavation				
SPILLER ACTION DESC:	Contractor Hired				
SPILLER ACTION COMMENT:					
SPILLER ACTION DESC:	Waste Destination				
SPILLER ACTION COMMENT:	mallard ridge - delavan				

Target Property:	GATEWAY E BELOIT WI 53		J	OB: 367.18	3
			SPILLS		
SEARCH ID: 44	DIST/DIR:	NON GC	ELEVATION:		MAP ID:
NAME: ROCK RIVER - OUT ADDRESS: WEST AVE BELOIT WI	IFLOW N OF W AV	E BRIDGE	REV: ID1: ID2: STATUS:	3/21/12 0454046500 04-54-046500 CLOSED	
CONTACT: SOURCE: WI DNR			PHONE:		
<u>SITE INFORMATION</u>					
FID NUMBER: ACTIVITY NAME: START DATE: END DATE: LAST_ACTION:	NONE ROCK RI 1991-11-1		N OF W AVE BRIDGE		
JURISDICTION: ELIGBLE FOR PECFA FUNDS: DRY CLEANER: CO-CONTAMINATION: AST AT SITE: COMMERCE DATABASE TRAC	DNR RR NO NO NO NO C KED: NO				
ACTIVITY COMMENTS OLD SPILL ID: 911114-02 HISTOF IN SC REGION FOR FILE INFORM		ER ACTION MAY 1	NOT BE NECESSARY. PLEA	ASE CONTACT D	NR SPILL COORDINATOR
CONTACT INFO:					
ROLE: CONTACT NAME:	PROJECT MANA TED AMMAN 3911 FISH HATC FITCHBURG				
AGENCY ACTION					
DATE: ACTION: COMMENTS: DESCRIPTION:		a migration process	orted to DNR if actual date un	known.	
DATE: ACTION: COMMENTS:	11/14/1991 SPILL REPORTE	D TO DNR			
DESCRIPTION:	Date the DNR wa	s notified of the Spil	l incident.		
DATE: ACTION:	11/16/1991 SPILL CLOSED				
COMMENTS: DESCRIPTION: will close an activity.	No further action;	RP is not required t	o conduct NR716 investigatio	n. NOTE: This is t	he ONLY action code that
SPILLER ACTION DESC:	Cleanup Method -	Absorbent		ontinued on ne	rt nage -
			- 0	minueu on he	ni puge -

Target Property:	GATEWAY BLVD BELOIT WI 53511	J	OB: 367.18
		SPILLS	
SEARCH ID: 44	DIST/DIR: NON GC	ELEVATION:	MAP ID:
NAME: ROCK RIVER - OU ADDRESS: WEST AVE BELOIT WI CONTACT: SOURCE: WI DNR	TFLOW N OF W AVE BRIDGE	REV: ID1: ID2: STATUS: PHONE:	3/21/12 0454046500 04-54-046500 CLOSED
SPILLER ACTION COMMENT:	BOOMS PUT ON RIVER		
SPILLER ACTION DESC:	Samples Collected		
SPILLER ACTION COMMENT:	:		

Target Property:	GATEWAY BLVD JOB: 367.18 BELOIT WI 53511			
		SWL		
SEARCH ID: 53	DIST/DIR: NON GC	ELEVATION:	MAP ID:	
NAME: CTY BELOIT ADDRESS: UNKNOWN BELOIT WI ROCK CONTACT: SOURCE:			2-01-98 W003025	
REGION: LICENSE : FACILITY : STATUS / DATA SOURCE: FOLLOW UP: DATE: COMMENTS: LOCATION: LOT:	SOUTH CENTRAL AREA FILES LOW 1 JWB			
		SWL		
SEARCH ID: 54	DIST/DIR NON GC	FI EVATION:	MAP ID:	

SEARCH ID: 54	DIST/DIR: NON GC	ELEVATION:	MAP ID:
NAME: EARL CROUCH ADDRESS: UNKNOWN BELOIT WI ROCK CONTACT: SOURCE:		REV: ID1: ID2: STATUS: PHONE:	02-01-98 SW003029 POST-REG
REGION:	SOUTH CENTRAL		
LICENSE :	POST-REG		
FACILITY :			
STATUS / DATA SOURCE:	AREA FILES		
FOLLOW UP:	LOW 2 JWB		
DATE:			
COMMENTS:			
LOCATION: LOT:			
201.			

	ATEWAY BLVD ELOIT WI 53511	J	OB: 367.18
		SWL	
SEARCH ID: 56	DIST/DIR: NON GC	ELEVATION:	MAP ID:
NAME: THOMAS KOWALSKI ADDRESS: LIBERTY RD, HWY 81 BELOIT WI 53511 ROCK CONTACT: THOMAS KOWALSKI, SOURCE:		REV: ID1: ID2: STATUS: PHONE:	02/21/07 154123090 ACTIVE (847) 692-2118
SITE INFORMATION			
EPA ID: LICENCE NUMBERS: EXPIRED DATE: ACTIVITY DESCRIPTION: REGION: CONTACT PERSON:	4036 09/30/2007 SW YARD WASTE CO SOUTH CENTRAL THOMAS KOWALSKI, 1440 W HIGGINS RD PARK RIDGE WI 6006)
PHONE:	(847) 692-2118		

Target Property:	GATEWAY BLVD BELOIT WI 53511	J	JOB: 367.18		
		SWL			
SEARCH ID: 55	DIST/DIR: NON GC	ELEVATION:	MAP ID:		
NAME: ROCK DISPOSAL ADDRESS: WBR TOWNLINE BELOIT WI 53511 ROCK CONTACT: SOURCE: WI DNR		REV: ID1: ID2: STATUS: PHONE:	10/1/09 154150370 OPERATING		
<u>SITE INFORMATION</u> STATUS: ACTIVITY TYPE:	OPERATING SW TRANSFER FAC	CILITY			

Targe	t Property:	GATEWAY B BELOIT WI 53			J	OB: 367.3	18
			TR	IBALLAND			
SEARCH I	D: 77	DIST/DIR:	NON GC	ELEVATI	ION:		MAP ID:
ADDRESS: CONTACT:	UNKNOWN WI 53525 ROCK	AN AFFAIRS CONT.	ACT INFORMATIO	ID ID ST	EV: D1: D2: FATUS: HONE:	01/15/08 BIA-53525	
	BIA						
BUREAU OF	NDIAN AFFAIR	S CONTACT INFOR	MATION_				
OFFICE: CONTACT:			dwest Regional Off RRENCE VIRDEN		ECTOR		
ADDRESS:			e Federal Drive Ro RT SNELLING MI				
PHONE: FAX:			one: 612-713-4400 x: 612-713-4401				
corporations, an	d Native Hawaiian cess by identifying	n Database (NACD) is organizations. The da tribal leaders and NA	tabase is not a com	prehensive source o	of informatio	n, but it does pro	ovide a starting point for the
			TR	IBALLAND			
SEARCH I	D: 76	DIST/DIR:	NON GC	ELEVATI	ION:		MAP ID:
ADDRESS: CONTACT:	BUREAU OF INDI UNKNOWN WI 53511 ROCK BIA	AN AFFAIRS CONT.	ACT INFORMATIO	ID ID ST	EV: D1: D2: FATUS: HONE:	01/15/08 BIA-53511	
BUREAU OF	NDIAN AFFAIR	S CONTACT INFOR	MATION				
OFFICE: CONTACT:			dwest Regional Off RRENCE VIRDEN		ECTOR		
ADDRESS: PHONE: FAX:		FC Ph	e Federal Drive Ro RT SNELLING M one: 612-713-4400 x: 612-713-4401				
	erican Consultation	n Database (NACD) is	a tool for identifyir	g consultation cont	tacts for Indi	an tribes, Alask	a Native villages and

corporations, and Native Hawaiian organizations. The database is not a comprehensive source of information, but it does provide a starting point for the consultation process by identifying tribal leaders and NAGPRA contacts. This database can be accessed online at the following web address http://home.nps.gov/nacd/

Target Property:	GATEWAY BLVD BELOIT WI 53511		JOB: 367.18	
UST				
SEARCH ID: 74	DIST/DIR: NON (GC ELEVATION:	MAP ID:	
NAME: WIDMAR INC ADDRESS: UNKNOWN BELOIT WI 53511		REV: ID1: ID2: STATUS	2/10/12 59917	
CONTACT: SOURCE: WIDC		PHONE		
<u>SITE INFORMATION</u>				
TOTAL NUMBER OF TANKS:	5			
TANK INFORMATION:				
REG OBJECT ID:	334974	WANG OBJECT ID:	530300003	
FIRE ID:	5303	CUST ID:	601235	
OBJECT TYPE: STATUS DATE:	UST	TANK STATUS: CONTENT:	IN USE	
GALLONS:	500	OCCUPANCY:	FUEL OIL UTILITY	
MARKETER:	N	FED REGULATED:	N	
MUNI NAME:	BELOIT	MUNI TYPE:	CITY	
OWNER TYPE:	PRIVATE			
OWNER:	WIDMAR INC PO BOX 75 BELOIT WI 53511			
REG OBJECT ID:	334976	WANG OBJECT ID:	530300005	
FIRE ID:	5303	CUST ID:	337879 DI USE	
OBJECT TYPE: STATUS DATE:	UST	TANK STATUS: CONTENT:	IN USE FUEL OIL	
GALLONS:	500	OCCUPANCY:	UTILITY	
MARKETER:	N	FED REGULATED:	N	
MUNI NAME:	BELOIT	MUNI TYPE:	CITY	
OWNER TYPE:	PRIVATE			
OWNER:	LINDA WIDMAR P.O. BOX 75 BELOIT WI 53511			
REG OBJECT ID:	334975	WANG OBJECT ID:	530300004	
FIRE ID: OBJECT TYPE:	5303 UST	CUST ID: TANK STATUS:	337879 IN USE	
STATUS DATE:	0.51	CONTENT:	FUEL OIL	
GALLONS:	500	OCCUPANCY:	UTILITY	
MARKETER:	Ν	FED REGULATED:	Ν	
MUNI NAME: OWNER TYPE:	BELOIT PRIVATE	MUNI TYPE:	CITY	
OWNER:	LINDA WIDMAR P.O. BOX 75 BELOIT WI 53511			
REG OBJECT ID:	334978	WANG OBJECT ID:	530300007	
FIRE ID: OBJECT TYPE:	5303 UST	CUST ID: TANK STATUS:	337879 IN USE	
-				
			- Continued on next page -	

Target Property:	GATEWAY BLVD BELOIT WI 53511		JOB: 367	.18
		UST		
SEARCH ID: 74	DIST/DIR: NON C	GC ELEVATIO	DN:	MAP ID:
NAME: WIDMAR INC ADDRESS: UNKNOWN BELOIT WI 53511 CONTACT: SOURCE: WI DC			: 59917	
STATUS DATE: GALLONS: MARKETER: MUNI NAME: OWNER TYPE: OWNER:	1000 N BELOIT PRIVATE LINDA WIDMAR P.O. BOX 75 BELOIT WI 53511	CONTENT: OCCUPANCY: FED REGULATED: MUNI TYPE:	FUEL OIL UTILITY N CITY	
REG OBJECT ID: FIRE ID: OBJECT TYPE: STATUS DATE: GALLONS: MARKETER: MUNI NAME: OWNER TYPE:	334977 5303 UST 500 N BELOIT PRIVATE	WANG OBJECT ID: CUST ID: TANK STATUS: CONTENT: OCCUPANCY: FED REGULATED: MUNI TYPE:	530300006 337879 IN USE FUEL OIL UTILITY N CITY	
OWNER:	LINDA WIDMAR P.O. BOX 75 BELOIT WI 53511			

Target Property:	GATEWAY BLVD BELOIT WI 53511		JOB: 367.18
		UST	
SEARCH ID: 73	DIST/DIR: NON G	C ELEVATION:	MAP ID:
NAME: WAYNE SMITH ADDRESS: CREEDY ROAD BELOIT WI 53511		REV: ID1: ID2: STATUS: PHONE:	2/10/12 143510 IN USE
SOURCE: WIDC			
<u>SITE INFORMATION</u> FOTAL NUMBER OF TANKS:	1		
TANK INFORMATION:			
REG OBJECT ID: FIRE ID: OBJECT TYPE: STATUS DATE: GALLONS: MARKETER: MUNI NAME: OWNER TYPE: OWNER:	335009 5303 UST 500 N BELOIT PRIVATE WAYNE SMITH	WANG OBJECT ID: CUST ID: TANK STATUS: CONTENT: OCCUPANCY: FED REGULATED: MUNI TYPE:	530300057 379600 IN USE DIESEL AGRICULTURAL N CITY
	BELOIT WI 53511		

SEARCH ID: 72 DIST/DIR: NON GC ELEVATION: MAP ID: NAME: VIRGINIA WESTERUR BELOIT WI 53511			UST	
ADDRESS: UNKNOWN BELOIT WI 53511 UNKNOWN BELOIT WI 53511 STATUS: ADMIN CLOSURE SURCE: WI DC STATE INFORMATION STATE INFORMATION TOTAL NUMBER OF TANKS: 2 TANK INFORMATION: TOTAL NUMBER OF TANKS: 2 TANK INFORMATION: REG OBJECT ID: 336075 WANG OBJECT ID: 531000044 FIRE DD: 5310 CUST ID: 531000044 S175 IS OBJECT TYPE: UST TANK STATUS: ADMIN CLOSURE STATUS DATE: 2008-02-27 00:00:00 OCNTENT: UNKNOWN GALLONS: 500 OCCUPANCY: MERCANTLE/COMMERCIAL MARKETER: N FED REGULATED: Y MUNI NAME: BELOIT MUNI TYPE: CITY OWNER TYPE: VIRGINIA WESTERUR RT 1 BOX T27 BELOIT WI 53511 REG OBJECT ID: 5310 CUST ID: 531000043 CUST ID: 377515 OBJECT TYPE: UST TANK STATUS: ADMIN CLOSURE STATUS DATE: 2008-02-27 00:00:00 OCUPANCY: MERCANTLE/COMMERCIAL MARKETER: N FED REGULATED: Y MUNI NAME: 0008-02-27 00:00:00 CONTENT: UNKNOWN GALLONS: 750 OCUPANCY: MERCANTLE/COMMERCIAL MARKETER: N FED REGULATED: Y MUNI NAME: BELOIT MUNI TYPE: CITY OWNER TYPE: VIRGINIA WESTERUR RT 1 BOX T27 BELOIT MUNI TYPE: CITY MUNI NAME: BELOIT MUNI TYPE: CITY MUNI NAME: PRIVATE OWNER TYPE: PRIVATE	SEARCH ID: 72	DIST/DIR: NON G		N: MAP ID:
SITE INFORMATION TOTAL NUMBER OF TANKS: 2 TANK INFORMATION: REG OBJECT ID: 336075 WANG OBJECT ID: 531000044 FIRE ID: 5310 CUST ID: 377515 OBJECT TIPE: UST TANK STATUS: ADMIN CLOSURE TANK INFORMATION: STATUS DATE: 2008-02-27 00:00:00. COULD TO COUPANCY: MERCANTILE/COMMERCIAL MERCANTLE/COMMERCIAL MARKETER: N FED REGULATED: Y MUNN NAME: BELOIT MUNI TYPE: CITY OWNER: VIRGINIA WESTERUR RT I BOX T27 BELOIT WISS511 REG OBJECT ID: 531000043 STATUS DATE: 2008-02-27 00:00:00. CUST ID: 531000043 STATUS DATE: 2008-02-27 00:00:00. COURT ID: 531000043 </td <td>ADDRESS: UNKNOWN BELOIT WI 53511 CONTACT:</td> <td>RUR</td> <td>ID1: ID2: STAT</td> <td>137100 US: ADMIN CLOSURE</td>	ADDRESS: UNKNOWN BELOIT WI 53511 CONTACT:	RUR	ID1: ID2: STAT	137100 US: ADMIN CLOSURE
TOTAL NUMBER OF TANKS:2TANK INFORMATION:336075WANG OBJECT ID:531000044REG OBJECT ID:5310CUST ID:3377515OBJECT TYPE:USTTANK STATUS:ADMIN CLOSUREGALLONS:500OCCUPANCY:MERCANTILE/COMMERCIALMARKETER:NFED REGULATED:YOWNER:VIRGINIA WESTERUR RTA DI STATUSADMIN CLOSURECOBJECT TD:S36074WANG OBJECT ID:S31000043REG OBJECT ID:S36074WANG OBJECT ID:S31000043FIRE ID:S310CUST ID:377515OBLECT TYPE:USTTANK STATUS:ADMIN CLOSURECONTERT:URGINIA WESTERUR RT 1 BOX T27 BELOIT W153511S31000043REG OBJECT ID:S36074WANG OBJECT ID:S31000043GALLONS:750CUST ID:S31000043MUNI NAME:DOS 0.2-27 00:00:0.0CONTENT:UNKNOWNGALLONS:750CUST ID:S110OWNER:USTTANK STATUS:ADMIN CLOSURE CUST ID:MUNI NAME:DOS 0.2-27 00:00:0.0CONTENT:UNKNOWNGALLONS:750FED REGULATED:YMUNI NAME:BELOITMUNI TYPE:CITYOWNER:YIRGINIA WESTERUR RT 1 BOX T27YIRGINIA WESTERUR RT 1 BOX T27				
REG OBJECT ID:336075WANG OBJECT ID:531000044FIRE ID:5310CUST ID:377515OBJECT TYPE:USTTANK STATUS:ADMIN CLOSURESTATUS DATE:2008-02-27 00:00:00.0CONTENT:UNKNOWNGALLONS:500OCCUPANCY:MERCANTILE/COMMERCIALMARKETER:NFED REGULATED:YMUNI NAME:BELOITMUNI TYPE:CITYOWNER:VIRGINIA WESTERUR RT 1 BOX T27 BELOIT WI 53511S31000043REG OBJECT ID:536074WANG OBJECT ID:531000043FIRE ID:5310CUST ID:377515OBJECT TYPE:USTTANK STATUS:ADMIN CLOSURESTATUS DATE:2008-02-27 00:00:00.0CONTENT:UNKNOWNGALLONS:750OCCUPANCY:MERCANTILE/COMMERCIALMARKETER:NFED REGULATED:YMUNI NAME:BELOITMUNI TYPE:CITYOWNER TYPE:VIRGINIA WESTERUR RT 1 BOX T27YMUNN TYPE:CUST ID:CITYOWNER TYPE:PRIVATEYOWNER TYPE:PRIVATEYOWNER TYPE:PRIVATEYOWNER TYPE:VIRGINIA WESTERUR RT 1 BOX T27Y		2		
REG OBJECT ID:336075WANG OBJECT ID:531000044FIRE ID:5310CUST ID:377515OBJECT TYPE:USTTANK STATUS:ADMIN CLOSURESTATUS DATE:2008-02-27 00:00:00.0CONTENT:UNKNOWNGALLONS:500OCCUPANCY:MERCANTILE/COMMERCIALMARKETER:NFED REGULATED:YMUNI NAME:BELOITMUNI TYPE:CITYOWNER:VIRGINIA WESTERUR RT 1 BOX T27 BELOIT WI 53511S31000043REG OBJECT ID:536074WANG OBJECT ID:531000043FIRE ID:5310CUST ID:377515OBJECT TYPE:USTTANK STATUS:ADMIN CLOSURESTATUS DATE:2008-02-27 00:00:00.0CONTENT:UNKNOWNGALLONS:750OCCUPANCY:MERCANTILE/COMMERCIALMARKETER:NFED REGULATED:YMUNI NAME:BELOITMUNI TYPE:CITYOWNER TYPE:VIRGINIA WESTERUR RT 1 BOX T27YMUNN TYPE:CUST ID:CITYOWNER TYPE:PRIVATEYOWNER TYPE:PRIVATEYOWNER TYPE:PRIVATEYOWNER TYPE:VIRGINIA WESTERUR RT 1 BOX T27Y	TANK INCODMATION.			
REG OBJECT ID:336074WANG OBJECT ID:531000043FIRE ID:5310CUST ID:377515OBJECT TYPE:USTTANK STATUS:ADMIN CLOSURESTATUS DATE:2008-02-27 00:00:00.0CONTENT:UNKNOWNGALLONS:750OCCUPANCY:MERCANTILE/COMMERCIALMARKETER:NFED REGULATED:YMUNI NAME:BELOITMUNI TYPE:CITYOWNER:VIRGINIA WESTERUR RT 1 BOX T27VIRGINIA WESTERUR RT 1 BOX T27VIRGINIA WESTERUR RT 1 BOX T27	REG OBJECT ID: FIRE ID: OBJECT TYPE: STATUS DATE: GALLONS: MARKETER: MUNI NAME:	5310 UST 2008-02-27 00:00:00.0 500 N BELOIT	CUST ID: TANK STATUS: CONTENT: OCCUPANCY: FED REGULATED:	377515 ADMIN CLOSURE UNKNOWN MERCANTILE/COMMERCIAL Y
FIRE ID:5310CUST ID:377515OBJECT TYPE:USTTANK STATUS:ADMIN CLOSURESTATUS DATE:2008-02-27 00:00:00.0CONTENT:UNKNOWNGALLONS:750OCCUPANCY:MERCANTILE/COMMERCIALMARKETER:NFED REGULATED:YMUNI NAME:BELOITMUNI TYPE:CITYOWNER TYPE:VIRGINIA WESTERUR RT 1 BOX T27VIRGINIA WESTERUR RT 1 BOX T27	OWNER:	RT 1 BOX T27		
RT 1 BOX T27	FIRE ID: OBJECT TYPE: STATUS DATE: GALLONS: MARKETER: MUNI NAME:	5310 UST 2008-02-27 00:00:00.0 750 N BELOIT	CUST ID: TANK STATUS: CONTENT: OCCUPANCY: FED REGULATED:	377515 ADMIN CLOSURE UNKNOWN MERCANTILE/COMMERCIAL Y
	OWNER:			

Target Property:	GATEWAY BLVD BELOIT WI 53511		JOB:	367.18
		UST		
SEARCH ID: 71	DIST/DIR: NON G	C ELEVA	TION:	MAP ID:
NAME: ROBERT C and GA ADDRESS: UNKNOWN BELOIT WI 53511 CONTACT: SOURCE: WI DC	AIL A HANSEN]	REV: 2/10/1 ID1: 56095 ID2: 57ATUS: STATUS: CLOS PHONE: 56095	
<u>SITE INFORMATION</u>				
TOTAL NUMBER OF TANKS:	4			
TANK INFORMATION:				
REG OBJECT ID: FIRE ID: OBJECT TYPE: STATUS DATE: GALLONS: MARKETER: MUNI NAME: OWNER TYPE:	336051 5310 UST 1993-12-22 00:00:00.0 1000 N BELOIT PRIVATE	WANG OBJECT ID: CUST ID: TANK STATUS: CONTENT: OCCUPANCY: FED REGULATED: MUNI TYPE:		9 REMOVED GASOLINE
OWNER:	JOHN M SAVOT PO BOX 911 DELAVAN WI 53115			
REG OBJECT ID: FIRE ID: OBJECT TYPE: STATUS DATE: GALLONS: MARKETER: MUNI NAME: OWNER TYPE:	336060 5310 UST 1993-12-22 00:00:00.0 12000 N BELOIT PRIVATE	WANG OBJECT ID: CUST ID: TANK STATUS: CONTENT: OCCUPANCY: FED REGULATED: MUNI TYPE:	53100002 359743 CLOSED/ AVIATIO OTHER Y CITY	REMOVED
OWNER:	ROBERT C and GAIL A 911 DELAVAN WI 53115	AHANSEN		
REG OBJECT ID: FIRE ID: OBJECT TYPE: STATUS DATE: GALLONS: MARKETER: MUNI NAME: OWNER TYPE:	336061 5310 UST 1993-12-20 00:00:00.0 12000 N BELOIT PRIVATE	WANG OBJECT ID: CUST ID: TANK STATUS: CONTENT: OCCUPANCY: FED REGULATED: MUNI TYPE:	53100002 359743 CLOSED/ AVIATIO OTHER Y CITY	REMOVED
OWNER:	ROBERT C and GAIL A 911 DELAVAN WI 53115	AHANSEN		
REG OBJECT ID: FIRE ID: OBJECT TYPE:	336052 5310 UST	WANG OBJECT ID: CUST ID: TANK STATUS:		0 /REMOVED ed on next page -

Target Property:	GATEWAY BLVD BELOIT WI 53511		JOB: 367.18	
		UST		
SEARCH ID: 71	DIST/DIR: NON G	C ELEVATION:	MAP ID:	
NAME: ADDRESS: CONTACT: SOURCE: WI DC	AIL A HANSEN	REV: ID1: ID2: STATUS: PHONE:	2/10/12 56095 CLOSED/REMOVED	
STATUS DATE: GALLONS: MARKETER: MUNI NAME: OWNER TYPE:	1993-12-20 00:00:00.0 12000 N BELOIT PRIVATE	CONTENT: OCCUPANCY: FED REGULATED: MUNI TYPE:	AVIATION FUEL OTHER Y CITY	
OWNER:	ROBERT C and GAIL A 911 DELAVAN WI 53115	A HANSEN		

	BELOIT WI 53511		JOB: 367.18
		UST	
SEARCH ID: 70	DIST/DIR: NON G	C ELEVATION:	MAP ID:
NAME: RAY MATTESON ADDRESS: CARROL RD BELOIT WI 53511 CONTACT:		REV: ID1: ID2: STATUS: PHONE:	2/10/12 120935 ABANDONED W/O PROD
SOURCE: WI DC			
<u>SITE INFORMATION</u> TOTAL NUMBER OF TANKS:	1		
TANK INFORMATION:			
REG OBJECT ID: FIRE ID: OBJECT TYPE: STATUS DATE: GALLONS: MARKETER: MUNI NAME: OWNER TYPE:	335045 5303 UST 1981-01-01 00:00:00.0 550 N BELOIT PRIVATE	WANG OBJECT ID: CUST ID: TANK STATUS: CONTENT: OCCUPANCY: FED REGULATED: MUNI TYPE:	530300104 355328 ABANDONED WITHOUT PRODUCT DIESEL AGRICULTURAL N CITY
	814 CLUB LN BELOIT WI 53511		

STATUS DATE:1996-01-15 00:00:00.0CONTENT:DIESELGALLONS:38000OCCUPANCY:UTILITYMARKETER:NFED REGULATED:MUNI NAME:BELOITMUNI TYPE:CITYOWNER TYPE:PRIVATECITYOWNER:ALLIANT ENERGY - WPandL4902 N BILTMORE LNMADISON WI 53718REG OBJECT ID:211163WANG OBJECT ID:530300018FIRE ID:5303CUST ID:531065OBJECT TYPE:ASTTANK STATUS:TEMPORARILY OUT OF SERVICSTATUS DATE:1996-01-15 00:00:00.0CONTENT:DIESEL			UST	
ADDRESS: CR-G BELOIT WI 53511 CONTACT: SOURCE: WI DC STATUS: TEMP OUT OF SERVICE PHONE: STATUS: TEMP OUT OF SERVICE PHONE: STATUS TEMP OUT OF SERVICE PHONE: STATUS STATUS STATUS SOURCE: WI DC STATUS DATE: STATUS	SEARCH ID: 59	DIST/DIR: NON G	C ELEVATION:	MAP ID:
ITE INFORMATION OTAL NUMBER OF TANKS: 2 ANK INFORMATION: EG OBJECT ID: 211162 WANG OBJECT ID: 530300017 IRE ID: 5303 CUST ID: 531065 BJECT TYPE: AST TANK STATUS: TEMPORARILY OUT OF SERVICE AST TANK STATUS: TEMPORARILY OUT OF SERVICE INTER TYPE: AST TANK STATUS: DIESEL ALLONS: 38000 OCCUPANCY: UTILITY IARKETER: N INTER REGULATED: UNI NAME: BELOIT MUNI TYPE: CITY WNER: ALLIANT ENERGY - WP and L ADV NET SO TO SERVICE MARG OBJECT ID: 530300018 SO TO SO TO SO TO SO TO SO TO SERVICE MARG OBJECT ID: 530300018 SO TO SO TO SO TO SERVICE ITTYPE: AST TANK STATUS: TEMPORARILY OUT OF SERVICE TATUS DATE: 1996-01-15 00:00:00.0	DDRESS: CR-G BELOIT WI 53511	Y - WPandL	ID1: ID2: STATUS	156319 : TEMP OUT OF SERVICE
OTAL NUMBER OF TANKS: 2 ANK INFORMATION: 211162 WANG OBJECT ID: 530300017 EG OBJECT ID: 211162 WANG OBJECT ID: 530300017 IRE ID: 5303 CUST ID: 531065 BJECT TYPE: AST TANK STATUS: TEMPORARILY OUT OF SERVIC CATUS DATE: 1996-01-15 00:00:00.0 CONTENT: DIESEL ALLONS: 38000 OCCUPANCY: UTILITY ARKETER: N FED REGULATED: UTILITY UNI NAME: BELOTT MUNI TYPE: CITY WNER: ALLIANT ENERGY - WPandL 4902 N BILTMORE LN MADISON WI 53718 WNER: 211163 WANG OBJECT ID: 530300018 RE ID: 5303 CUST ID: 531065 BJECT TYPE: AST TANK STATUS: TEMPORARILY OUT OF SERVIC CATUS DATE: 1996-01-15 00:00:00.0 CONTENT: DIESEL				
REG OBJECT ID:211162WANG OBJECT ID:530300017FIRE ID:5303CUST ID:531065OBJECT TYPE:ASTTANK STATUS:TEMPORARILY OUT OF SERVICSTATUS DATE:1996-01-15 00:00:00.00CONTENT:DIESELGALLONS:38000OCCUPANCY:UTILITYMARKETER:NFED REGULATED:MUNI NAME:BELOITMUNI TYPE:CITYOWNER TYPE:PRIVATEMadison WI 53718REG OBJECT ID:211163WANG OBJECT ID:530300018FIRE ID:5303CUST ID:530300018OBJECT TYPE:ASTTANK STATUS:TEMPORARILY OUT OF SERVICSTATUS DATE:1996-01-15 00:00:00.00CONTENT:DIESEL		2		
FIRE ID:5303CUST ID:531065OBJECT TYPE:ASTTANK STATUS:TEMPORARILY OUT OF SERVICSTATUS DATE:1996-01-15 00:00:00.0CONTENT:DIESELGALLONS:38000OCCUPANCY:UTILITYMARKETER:NFED REGULATED:UTILITYMUNI NAME:BELOITMUNI TYPE:CITYOWNER TYPE:PRIVATECITYOWNER:ALLIANT ENERGY - WPandL4902 N BILTMORE LN MADISON WI 53718S30300018FIRE ID:5303CUST ID:531065OBJECT TYPE:ASTTANK STATUS:TEMPORARILY OUT OF SERVICSTATUS DATE:1996-01-15 00:00:00.0CONTENT:DIESEL	ANK INFORMATION:			
4902 N BILTMORE LN MADISON WI 53718 REG OBJECT ID: 211163 WANG OBJECT ID: 530300018 FIRE ID: 5303 CUST ID: 531065 OBJECT TYPE: AST TANK STATUS: TEMPORARILY OUT OF SERVIC STATUS DATE: 1996-01-15 00:00:00.0 CONTENT: DIESEL	IRE ID: DBJECT TYPE: TATUS DATE: ALLONS: IARKETER: IUNI NAME:	5303 AST 1996-01-15 00:00:00.0 38000 N BELOIT	CUST ID: TANK STATUS: CONTENT: OCCUPANCY: FED REGULATED:	531065 TEMPORARILY OUT OF SERVICE DIESEL UTILITY
FIRE ID: 5303 CUST ID: 531065 OBJECT TYPE: AST TANK STATUS: TEMPORARILY OUT OF SERVIC STATUS DATE: 1996-01-15 00:00:00.0 CONTENT: DIESEL	WNER:	4902 N BILTMORE LN		
MARKETER: N FED REGULATED: MUNI NAME: BELOIT MUNI TYPE: OWNER TYPE: PRIVATE	IRE ID: DBJECT TYPE: TATUS DATE: ALLONS: IARKETER: IUNI NAME:	5303 AST 1996-01-15 00:00:00.0 38000 N BELOIT	CUST ID: TANK STATUS: CONTENT: OCCUPANCY: FED REGULATED:	531065 TEMPORARILY OUT OF SERVICE DIESEL UTILITY
OWNER: ALLIANT ENERGY - WPandL 4902 N BILTMORE LN MADISON WI 53718	WNER:	4902 N BILTMORE LN		

Target Property:	GATEWAY BL BELOIT WI 535			JOB: 367.18	
			UST		
SEARCH ID: 58	DIST/DIR:	NON GC	ELEVATION:	MAP ID:	
AME: ALLIANT ENERGY DDRESS: PRAIRIE AVE BELOIT WI 53511 CONTACT: OURCE: WI DC	7 - WPandL		REV: ID1: ID2: STATUS: PHONE:	2/10/12 144429 CLOSED/REMOVED	
<u>ITE INFORMATION</u> OTAL NUMBER OF TANKS:	1				
ANK INFORMATION: EG OBJECT ID: IRE ID: BJECT TYPE: TATUS DATE: ALLONS: IARKETER: IUNI NAME: WNER TYPE: WNER:	335052 5303 UST 695 N BELOIT PRIVATE ALLIANT ENH 4902 N BILTM MADISON WI	CUST II TANK S CONTE OCCUP FED RE MUNI 1 ERGY - WPandL IORE LN	STATUS: ENT: PANCY: EGULATED:	530300113 531065 CLOSED/REMOVED WASTE/USED MOTOR OIL UTILITY Y CITY	

Target Property:	GATEWAY BLVD BELOIT WI 53511		JOB: 367.1	8
		UST		
SEARCH ID: 57	DIST/DIR: NON G	C ELEVATION:		MAP ID:
NAME: ADDY POST ADDRESS: SHARON RD BELOIT WI 53511 CONTACT: SOURCE: WI DC		REV: ID1: ID2: STATUS PHONE:		
SITE INFORMATION				
TOTAL NUMBER OF TANKS:	1			
TANK INFORMATION:				
REG OBJECT ID: FIRE ID: OBJECT TYPE: STATUS DATE: GALLONS: MARKETER: MUNI NAME: OWNER TYPE: OWNER:	336082 5310 UST 1000 N BELOIT PRIVATE ADDY POST RR 1, SHARON ROAD TURTLE WI 53511	WANG OBJECT ID: CUST ID: TANK STATUS: CONTENT: OCCUPANCY: FED REGULATED: MUNI TYPE:	531000051 275495 IN USE FUEL OIL RESIDENTIAL N CITY	

Target Property:	GATEWAY BLVD BELOIT WI 53511		JOB: 367.18	
		UST		
SEARCH ID: 63	DIST/DIR: NON G	C ELEVATION:	MAP ID:	
NAME: CITY OF BELOIT ADDRESS: 2608 WEISER DR BELOIT WI 53511 ROCK CONTACT: SOURCE: WI DC		REV: ID1: ID2: STATUS: PHONE:	2/10/12 775339 IN USE	
<u>SITE INFORMATION</u> FOTAL NUMBER OF TANKS:	1			
TANK INFORMATION:				
REG OBJECT ID: FIRE ID: DBJECT TYPE: STATUS DATE: GALLONS: MARKETER: MUNI NAME: DWNER TYPE: DWNER:	1352148 5301 AST 850 N BELOIT PRIVATE CITY OF BELOIT 100 STATE ST BELOIT WI 53511	WANG OBJECT ID: CUST ID: TANK STATUS: CONTENT: OCCUPANCY: FED REGULATED: MUNI TYPE:	384842 IN USE DIESEL BACK-UP GENERATOR CITY	

ME: JOHN FRANZ DRESS: SHARON RD BELOIT WI 53511 TACT: JRCE: WI DC EINFORMATION TAL NUMBER OF TANKS: 1 SOBJECT ID: 336083 WANG OBJECT ID: 531000052 E ID: 5310 CUST ID: 327321 FECT TYPE: UST TANK STATUS: CLOSED FILLED WITH INERT MATERIAL CONTENT: FUEL OIL LIONS: 2000 OCCUPANCY: RESIDENTIAL RKETER: N N NINAME: BELOIT MUNI TYPE: CITY NET TYPE: CITY	Target Property:	GATEWAY BLVD BELOIT WI 53511		JOB: 367.18
ME: JOHN FRANZ DRESS: SHARON RD BELOIT WI 53511 NTACT: 95499 ID2: STATUS: CLOSED FILLED PHONE: IRCE: WIDC EINFORMATION EAL NUMBER OF TANKS: 1 NK INFORMATION: G OBJECT ID: 336083 WANG OBJECT ID: 531000052 E ID: 5310 CUST ID: 327321 IECT TYPE: UST TANK STATUS: CLOSED FILLED WITH INERT MATERIAL CONTENT: FUEL OIL LONS: 2000 OCCUPANCY: RESIDENTIAL ILLONS: 2000 OCCUPANCY: RESIDENTIAL RKETER: N FED REGULATED: N NI NAME: BELOIT NER: JOHN FRANZ RK 1 SHARON RD			UST	
DRESS: SHARON RD BELOIT WI 53511 BELOIT WI 53511 D2: STATUS: CLOSED FILLED PHONE: TAL NUMBER OF TANKS: 1 SAL NUMBER OF TANKS: 1 SOBJECT ID: 336083 SOBJECT ID: 336083 SOBJECT ID: 531000052 E ID: 5310 CUST ID: 327321 ECT TYPE: UST TANK STATUS: CLOSED FILLED WITH INERT MATERIAL TUS DATE: CONTENT: FUEL OIL LIONS: 2000 OCCUPANCY: RESIDENTIAL NER: N FED REGULATED: N NI NAME: BELOIT NUN TYPE: PRIVATE NER 1 SHARON RD	SEARCH ID: 66	DIST/DIR: NON (GC ELEVATION:	MAP ID:
E INFORMATION FAL NUMBER OF TANKS: 1 STAL NUMBER OF TANKS: 1 STAL NUMBER OF TANKS: 1 STAL NUMBER OF TANKS: 1 STAL NUMBER OF TANKS: 53100052 E ID: 5310 CUST ID: 53100052 E ID: 5310 CUST ID: 327321 IECT TYPE: UST TANK STATUS: CLOSED FILLED WITH INERT MATERIAL TUS DATE: CONTENT: FUEL OIL LLONS: 2000 OCCUPANCY: RESIDENTIAL RKETER: N FED REGULATED: N NI NAME: BELOIT MUNI TYPE: CITY NER TYPE: PRIVATE NER: JOHN FRANZ RR 1 SHARON RD	ADDRESS: SHARON RD BELOIT WI 53511		ID1: ID2: STATUS	95499 S: CLOSED FILLED
FAL NUMBER OF TANKS:1NK INFORMATION:336083GOBJECT ID:336083GOBJECT ID:531000052E ID:5310CUST ID:327321IECT TYPE:USTTANK STATUS:CLOSED FILLED WITH INERT MATERIAL CONTENT:TUS DATE:000CUST EID:2000OCCUPANCY:RESIDENTIALRKETER:NFED REGULATED:NNI NAME:BELOITNUNI TYPE:CITYNER TYPE:JOHN FRANZ RR 1 SHARON RD				
G OBJECT ID:336083WANG OBJECT ID:531000052E ID:5310CUST ID:327321IECT TYPE:USTTANK STATUS:CLOSED FILLED WITH INERT MATERIAL CONTENT:TUS DATE:CONTENT:FUEL OILLLONS:2000OCCUPANCY:RESIDENTIALRKETER:NFED REGULATED:NNI NAME:BELOITMUNI TYPE:CITYNER:JOHN FRANZ RR 1 SHARON RDJOHN FRANZ RR 1 SHARON RDJOHN SAUCH	OTAL NUMBER OF TANKS:	1		
G OBJECT ID:336083WANG OBJECT ID:531000052E ID:5310CUST ID:327321IECT TYPE:USTTANK STATUS:CLOSED FILLED WITH INERT MATERIAL CONTENT:TUS DATE:CONTENT:FUEL OILLLONS:2000OCCUPANCY:RESIDENTIALRKETER:NFED REGULATED:NNI NAME:BELOITMUNI TYPE:CITYNER:JOHN FRANZ RR 1 SHARON RDJOHN FRANZ RR 1 SHARON RDJOHN SAUCH				
	REG OBJECT ID: TRE ID: DBJECT TYPE: TATUS DATE: GALLONS: MARKETER: MUNI NAME: DWNER TYPE: DWNER:	5310 UST 2000 N BELOIT PRIVATE JOHN FRANZ RR 1 SHARON RD	CUST ID: TANK STATUS: CONTENT: OCCUPANCY: FED REGULATED:	327321 CLOSED FILLED WITH INERT MATERIAL FUEL OIL RESIDENTIAL N

UST SEARCH ID: 6.5 DIST/DIR: NON GC ELEVATION: MAP ID: NAME: HENRY PANN ADDRESS: FADDOCK RD PADDOCK RD BD2: BV: 2/10/12 BD2: CONTACT: STATUS: CLOSED REMOVED SOURCE: WIDC STE INFORMATION TOTAL NUMBER OF TANKS: 1 TAK STATUS: CONTACT: 530300101 STATUS: 1 TANK STATUS: CONTACT: STE INFORMATION: REG OBJECT ID: 335042 WANG OBJECT ID: 530300101 STATUS: CLOSED REMOVED PIRE ID: 53033 CONTRET: UNIEADDAREMOVED STATUS DATE: 1987-05-01 00:00:00:00 OBJECT TD: 530300101 STATUS: CLOSED REMOVED STATUS DATE: N OWNER: N PED REGULATED: Y MUNI NAME: PRIVATE OWNER: HENRY PANN 1236 BELOTT WI 53311	Target Property:	GATEWAY BLVD BELOIT WI 53511		JOB: 367.18
NAME: HENRY PANN PADDOCK RD BELOIT WI 53511 REV: 2/10/12 ID1: 87615 ID2: STATUS: CLOSED/REMOVED CONTACT: STATUS: CLOSED/REMOVED SOURCE: WIDC PHONE: SITE INFORMATION TOTAL NUMBER OF TANKS: 1 TANK INFORMATION: REG OBJECT ID: 335042 VANG OBJECT ID: 530300101 FIRE ID: 5303 CUST ID: 317677 OBJECT TPE: UST TANK STATUS: CLOSED/REMOVED STATUS DATE: 1987-05-01 00:00:00.0 CONTENT: UNLEADED GASOLINE GALLONS: 1000 OCCUPANCY: MERCANTILE/COMMERCIAL MANKEITER: N FED REGULATED: Y MUNI NAME: BELOIT MUNI NAME: PRIVATE OWNER TYPE: PRIVATE OWNER: HENRY PANN 1236			UST	
ADDRESS: PADDOCK RD BELOIT WI 53511 BELOIT WI 53511 CONTACT: SOURCE: WI DC SITE INFORMATION SITE INFORMATION TOTAL NUMBER OF TANKS: 1 TANK INFORMATION: REG OBJECT ID: 335042 FIRE ID: 3303 CUST ID: 530300101 FIRE ID: 5303 CUST ID: 530300101 FIRE ID: 5303 CUST ID: 530300101 STATUS DATE: 1987-05-01 00:00:00. CONTENT: UNLEADED GASOLINE STATUS DATE: 1987-05-01 00:00:00. CONTENT: UNLEADED GASOLINE GALLONS: 1000 OCCUPANCY: MERCANTILE/COMMERCIAL MARKETER: N MUNI NAME: BELOIT MUNI NAME: BELOIT MUNI NAME: BELOIT MUNI TYPE: VIXE CUST	SEARCH ID: 65	DIST/DIR: NON G	C ELEVATION:	MAP ID:
SOURCE: WIDC SITE INFORMATION TOTAL NUMBER OF TANKS: 1 TANK INFORMATION: REG OBJECT ID: 335042 WANG OBJECT ID: 530300101 FIRE ID: 5303 CUST ID: 317677 OBJECT TYPE: UST TANK STATUS: CLOSED/REMOVED STATUS DATE: 1987-05-01 00:00:00.0 CONTENT: UNLEADED GASOLINE GALLONS: 1000 OCCUPANCY: MERCANTILE/COMMERCIAL MARKETER: N FED REGULATED: Y MUNI NAME: 0BLOIT MUNI TYPE: CITY OWNER TYPE: PRIVATE OWNER: HENRY PANN 1236	ADDRESS: PADDOCK RD BELOIT WI 53511		ID1: ID2: STATUS:	87615
TOTAL NUMBER OF TANKS:1TANK INFORMATION:XREG OBJECT ID:335042WANG OBJECT ID:530300101FIRE ID:5303CUST ID:317677OBJECT TYPE:USTTANK STATUS:CLOSED/REMOVEDSTATUS DATE:1987-05-01 00:00:00.0CONTENT:UNLEADED GASOLINEGALLONS:1000OCCUPANCY:MERCANTILE/COMMERCIALMARKETER:NFED REGULATED:YMUNI NAME:BELOITMUNI TYPE:CITYOWNER TYPE:PRIVATEHENRY PANN 1236			PHONE:	
TANK INFORMATION:REG OBJECT ID:335042WANG OBJECT ID:530300101FIRE ID:5303CUST ID:317677OBJECT TYPE:USTTANK STATUS:CLOSED/REMOVEDSTATUS DATE:1987-05-01 00:00:00.0CONTENT:UNLEADED GASOLINEGALLONS:1000OCCUPANCY:MERCANTILE/COMMERCIALMARKETER:NFED REGULATED:YMUNI NAME:BELOITMUNI TYPE:CITYOWNER TYPE:PRIVATEHENRY PANN 12361236	SITE INFORMATION			
REG OBJECT ID:335042WANG OBJECT ID:530300101FIRE ID:5303CUST ID:317677OBJECT TYPE:USTTANK STATUS:CLOSED/REMOVEDSTATUS DATE:1987-05-01 00:00:00.0CONTENT:UNLEADED GASOLINEGALLONS:1000OCCUPANCY:MERCANTILE/COMMERCIALMARKETER:NFED REGULATED:YMUNI NAME:BELOITMUNI TYPE:CITYOWNER:HENRY PANN 12361236	FOTAL NUMBER OF TANKS:	1		
FIRE ID:5303CUST ID:317677OBJECT TYPE:USTTANK STATUS:CLOSED/REMOVEDSTATUS DATE:1987-05-01 00:00:00.0CONTENT:UNLEADED GASOLINEGALLONS:1000OCCUPANCY:MERCANTILE/COMMERCIALMARKETER:NFED REGULATED:YMUNI NAME:BELOITMUNI TYPE:CITYOWNER TYPE:PRIVATEHENRY PANN 1236L326	TANK INFORMATION:			
1236	FIRE ID: OBJECT TYPE: STATUS DATE: GALLONS: MARKETER: MUNI NAME:	5303 UST 1987-05-01 00:00:00.0 1000 N BELOIT	CUST ID: TANK STATUS: CONTENT: OCCUPANCY: FED REGULATED:	317677 CLOSED/REMOVED UNLEADED GASOLINE MERCANTILE/COMMERCIAL Y

Target Property:	GATEWAY BLVD BELOIT WI 53511		JOB: 367.18	
		UST		
SEARCH ID: 64	DIST/DIR: NON G	C ELEVATION	: MAP ID:	
NAME: EARL R KISER ADDRESS: UNKNOWN BELOIT WI 53511 CONTACT: SOURCE: WI DC		REV: ID1: ID2: STATU PHON		
SITE INFORMATION				
FOTAL NUMBER OF TANKS:	1			
TANK INFORMATION:				
REG OBJECT ID: FIRE ID: OBJECT TYPE: STATUS DATE: GALLONS: MARKETER: MUNI NAME: OWNER TYPE:	335992 5309 UST 1000 N BELOIT PRIVATE	WANG OBJECT ID: CUST ID: TANK STATUS: CONTENT: OCCUPANCY: FED REGULATED: MUNI TYPE:	530900043 301475 IN USE UNLEADED GASOLINE AGRICULTURAL N CITY	
OWNER:	EARL R KISER RR 2 BELOIT WI 53511			

Target Property:	GATEWAY BLVD BELOIT WI 53511		JOB: 367.18				
UST							
SEARCH ID: 61	DIST/DIR: NON G	C ELEVATION:	MAP ID:				
NAME: BETTY KEOUGH ADDRESS: UNKNOWN BELOIT WI 53511 CONTACT: SOURCE: WI DC		REV: ID1: ID2: STATUS: PHONE:	2/10/12 56907 ABANDONED W/O PROD				
SITE INFORMATION							
TOTAL NUMBER OF TANKS:	1						
TANK INFORMATION:							
REG OBJECT ID: FIRE ID: OBJECT TYPE: STATUS DATE: GALLONS: MARKETER: MUNI NAME: OWNER TYPE: OWNER:	334474 5302 UST 1111 N BELOIT PRIVATE BETTY KEOUGH 0 LA PRAIRIE WI 53511	WANG OBJECT ID: CUST ID: TANK STATUS: CONTENT: OCCUPANCY: FED REGULATED: MUNI TYPE:	530200559 282168 ABANDONED WITHOUT PRODUCT UNKNOWN Y CITY				

Target Property:	GATEWAY BLVD BELOIT WI 53511		JOB: 367.1	8
		UST		
SEARCH ID: 68	DIST/DIR: NON G	C ELEVATION:		MAP ID:
NAME: LOUIS HEINZE ADDRESS: DUGGAN RD BELOIT WI 53511 CONTACT: SOURCE: WI DC		REV: ID1: ID2: STATUS PHONE:		
ITE INFORMATION				
OTAL NUMBER OF TANKS:	1			
CANK INFORMATION:				
REG OBJECT ID: FIRE ID: OBJECT TYPE: STATUS DATE: GALLONS: MARKETER: MUNI NAME: OWNER TYPE: OWNER:	333586 5303 UST 1000 N BELOIT PRIVATE LOUIS HEINZE RR 3 DUGGAN RD BELOIT WI 53511	WANG OBJECT ID: CUST ID: TANK STATUS: CONTENT: OCCUPANCY: FED REGULATED: MUNI TYPE:	530100043 315149 IN USE FUEL OIL RESIDENTIAL N CITY	

Environmental FirstSearch Descriptions

NPL: EPA NATIONAL PRIORITY LIST - The National Priorities List is a list of the worst hazardous waste sites that have been identified by Superfund. Sites are only put on the list after they have been scored using the Hazard Ranking System (HRS), and have been subjected to public comment. Any site on the NPL is eligible for cleanup using Superfund Trust money.

A Superfund site is any land in the United States that has been contaminated by hazardous waste and identified by the Environmental Protection Agency (EPA) as a candidate for cleanup because it poses a risk to human health and/or the environment.

FINAL - Currently on the Final NPL

PROPOSED - Proposed for NPL

NPL DELISTED: EPA NATIONAL PRIORITY LIST Subset - Database of delisted NPL sites. The National Oil and Hazardous Substances Pollution Contingency Plan (NCP) establishes the criteria that the EPA uses to delete sites from the NPL. In accordance with 40 CFR 300.425.(e), sites may be deleted from the NPL where no further response is appropriate.

DELISTED - Deleted from the Final NPL

COMPREHENSIVE ENVIRONMENTAL RESPONSE COMPENSATION AND **CERCLIS:** EPA LIABILITY INFORMATION SYSTEM (CERCLIS)- CERCLIS is a database of potential and confirmed hazardous waste sites at which the EPA Superfund program has some involvement. It contains sites that are either proposed to be or are on the National Priorities List (NPL) as well as sites that are in the screening and assessment phase for possible inclusion on the NPL.

PART OF NPL- Site is part of NPL site

DELETED - Deleted from the Final NPL FINAL - Currently on the Final NPL NOT PROPOSED - Not on the NPL NOT VALID - Not Valid Site or Incident PROPOSED - Proposed for NPL **REMOVED - Removed from Proposed NPL** SCAN PLAN - Pre-proposal Site

WITHDRAWN - Withdrawn

NFRAP: **EPA** COMPREHENSIVE ENVIRONMENTAL RESPONSE COMPENSATION AND LIABILITY INFORMATION SYSTEM ARCHIVED SITES - database of Archive designated CERCLA sites that, to the best of EPA's knowledge, assessment has been completed and has determined no further steps will be taken to list this site on the National Priorities List (NPL). This decision does not necessarily mean that there is no hazard associated with a given site; it only means that, based upon available information, the location is not judged to be a potential NPL site.

NFRAP - No Further Remedial Action Plan

- P Site is part of NPL site
- D Deleted from the Final NPL
- F Currently on the Final NPL
- N Not on the NPL
- O Not Valid Site or Incident
- P Proposed for NPL
- R Removed from Proposed NPL
- S Pre-proposal Site
- W Withdrawn

RCRA COR ACT: EPA RESOURCE CONSERVATION AND RECOVERY INFORMATION SYSTEM SITES - Database of hazardous waste information contained in the Resource Conservation and Recovery Act Information (RCRAInfo), a national program management and inventory system about hazardous waste handlers. In general, all generators, transporters, treaters, storers, and disposers of hazardous waste are required to provide information about their activities to state environmental agencies. These agencies, in turn pass on the information to regional and national EPA offices. This regulation is governed by the Resource Conservation and Recovery Act (RCRA), as amended by the Hazardous and Solid Waste Amendments of 1984.

RCRAInfo facilities that have reported violations and subject to corrective actions.

RCRA TSD: *EPA* RESOURCE CONSERVATION AND RECOVERY INFORMATION SYSTEM TREATMENT, STORAGE, and DISPOSAL FACILITIES. - Database of hazardous waste information contained in the Resource Conservation and Recovery Act Information (RCRAInfo), a national program management and inventory system about hazardous waste handlers. In general, all generators, transporters, treaters, storers, and disposers of hazardous waste are required to provide information about their activities to state environmental agencies. These agencies, in turn pass on the information to regional and national EPA offices. This regulation is governed by the Resource Conservation and Recovery Act (RCRA), as amended by the Hazardous and Solid Waste Amendments of 1984.

Facilities that treat, store, dispose, or incinerate hazardous waste.

RCRA GEN: *EPA/MA DEP/CT DEP* RESOURCE CONSERVATION AND RECOVERY INFORMATION SYSTEM GENERATORS - Database of hazardous waste information contained in the Resource Conservation and Recovery Act Information (RCRAInfo), a national program management and inventory system about hazardous waste handlers. In general, all generators, transporters, treaters, storers, and disposers of hazardous waste are required to provide information about their activities to state environmental agencies. These agencies, in turn pass on the information to regional and national EPA offices. This regulation is governed by the Resource Conservation and Recovery Act (RCRA), as amended by the Hazardous and Solid Waste Amendments of 1984.

Facilities that generate or transport hazardous waste or meet other RCRA requirements.

LGN - Large Quantity Generators

SGN - Small Quantity Generators

VGN – Conditionally Exempt Generator.

Included are RAATS (RCRA Administrative Action Tracking System) and CMEL (Compliance Monitoring & Enforcement List) facilities.

CONNECTICUT HAZARDOUS WASTE MANIFEST – Database of all shipments of hazardous waste within, into or from Connecticut. The data includes date of shipment, transporter and TSD info, and material shipped and quantity. This data is appended to the details of existing generator records.

MASSACHUSETTES HAZARDOUS WASTE GENERATOR – database of generators that are regulated under the MA DEP.

VQN-MA = generates less than 220 pounds or 27 gallons per month of hazardous waste or waste oil.

SQN-MA = generates 220 to 2,200 pounds or 27 to 270 gallons per month of waste oil.

LQG-MA = generates greater than 2,200 lbs of hazardous waste or waste oil per month.

ERNS: *EPA/NRC* EMERGENCY RESPONSE NOTIFICATION SYSTEM (ERNS) - Database of incidents reported to the National Response Center. These incidents include chemical spills, accidents involving chemicals (such as fires or explosions), oil spills, transportation accidents that involve oil or chemicals, releases of radioactive materials, sightings of oil sheens on bodies of water, terrorist incidents involving chemicals, incidents where illegally dumped chemicals have been found, and drills intended to prepare responders to handle these kinds of incidents. Data since January 2001 has been received from the National Response System database as the EPA no longer maintains this data.

Tribal Lands: *DOI/BIA* INDIAN LANDS OF THE UNITED STATES - Database of areas with boundaries established by treaty, statute, and (or) executive or court order, recognized by the Federal Government as territory in which American Indian tribes have primary governmental authority. The Indian Lands of the United States map layer shows areas of 640 acres or more, administered by the Bureau of Indian Affairs. Included are Federally-administered lands within a reservation which may or may not be considered part of the reservation. BUREAU OF INDIAN AFFIARS CONTACT - Regional contact information for the Bureau of Indian Affairs offices.

Tribal Lands: *DOA* WISCONSIN NATIVE AMERICAN LANDS - database of all tribal lands in the state of Wisconsin derived from the U.S. Census Bureau 2000 TIGER line files.

State/Tribal Sites: *WI DNR* LIST OF HAZARD RANKING SITES - database of hazardous waste sites that was last revised 11/94. The data includes geology information, physical condition, site status and ranking

State Spills 90: *WI DNR* LISTING OF ALL SPILLS - database of spills reported to the Wisconsin Department of Natural resources. The data includes actions, impact and contact information.

State/Tribal SWL: WI DNR ACTIVE AND HISTORIC LICENSED SOLID WASTE LANDFILLS LIST -

database of active and closed permitted solid waste landfills. The data includes information regarding site location and type.

State/Tribal LUST: *WI DNR* LISTING OF ALL LEAKING UNDERGROUND STORAGE TANKS - database of all leaking underground storage tanks reported to the Wisconsin Department of Natural Resources.

State/Tribal UST/AST: *WI DC* STORAGE TANK DATABASE - database of all registered underground and above ground storage tanks

State/Tribal EC: *WI DNR* BUREAU FOR REMEDIATION AND REDEVELOMENT TRACKING SYSTEM (BRRTS) SUBSET – Database of all sites that have land use controls (LUC) for cap over contaminated areas. The data includes location, activity name and type, jurisdiction, start data, end date and comments.

State/Tribal IC: *WI DNR* BUREAU FOR REMEDIATION AND REDEVELOMENT TRACKING SYSTEM (BRRTS) SUBSET – Database of all sites that have deed restrictions at closeout or land use controls (LUC) required at closure. The data includes location, activity name and type, jurisdiction, start data, end date and comments.

State/Tribal VCP: *WI DNR* VOLUNTARY PARTY LIABILITY EXEMPTION - is an elective environmental cleanup program. Any individual, business or unit of government that conducts an environmental investigation and cleanup of a contaminated property – following state requirements with the oversight of Department of Natural Resources (DNR) staff – can receive an exemption from future environmental liability. This liability exemption applies to releases of hazardous substances that occurred before the exemption is granted. Properties cleaned up through the VPLE process must conduct the environmental investigation and response actions in accordance with the same cleanup standards as any environmental cleanup conducted in Wisconsin

State/Tribal Brownfields: *COM DCD/ WI DNR* MILWAUKEE BROWNFIELDS REDEVELOPMENT SITE INVENTORY - database of mothballed (sites contaminated based on present and/or historical land uses) and tax-delinquent (sites that have not paid their property taxes for one or more years) brownfields in the City of Milwaukee.

BUREAU FOR REMEDIATION AND REDEVELOMENT TRACKING SYSTEM (BRRTS) SUBSET – Database of Green Space and Public Facility Grants and Site Assessment Grant (SAG) Large and Small award. The data includes location, activity name and type, jurisdiction, start data, end date and comments.

RADON: *NTIS* NATIONAL RADON DATABASE - EPA radon data from 1990-1991 national radon project collected for a variety of zip codes across the United States.

Environmental FirstSearch Street Name Report for Streets within 1 Mile(s) of Target Property

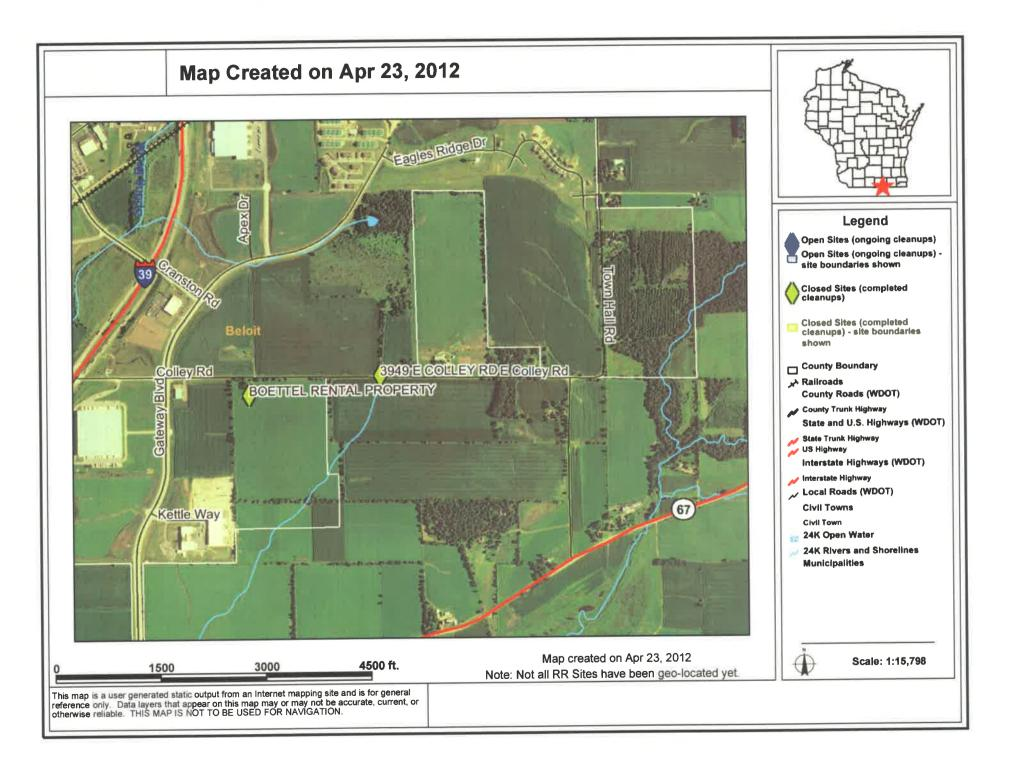
Target Property: GAT

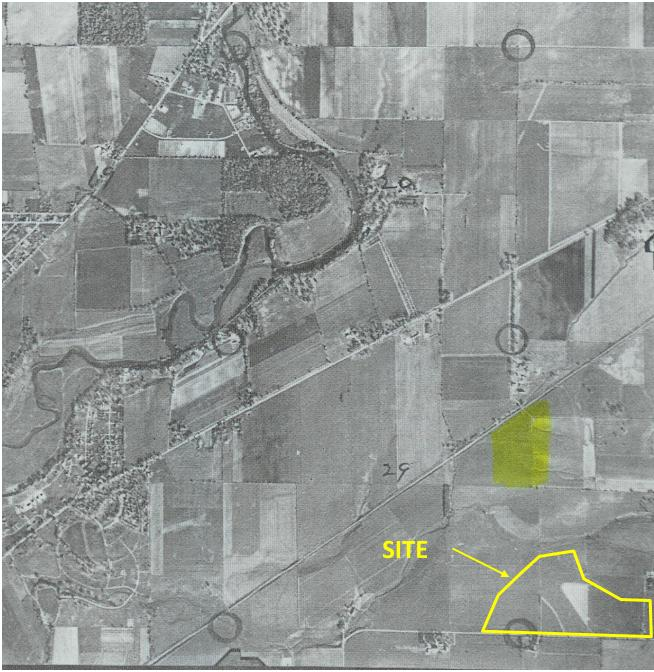
GATEWAY BLVD BELOIT WI 53511 **JOB:** 367.18

Street Name	Dist/Dir	Street Name	Dist/Dir
Beloit Rd	0.90 SE		
Branigan Rd	0.81 NW		
Cedar St	0.96 SW		
Cherry St	1.00 SW		
Colley Rd	0.19 SW		
County Highway P	0.90 SE		
Cranston Rd	0.19 NW		
E Colley Rd	0.19 SW		
E County Road P	0.90 SE		
Eagles Ridge Rd	0.50 NE		
Ford St	0.93 NW		
Freeman Pky	1.00 NW		
Gateway Blvd	0.15 NW		
Golden Eagle Ct	0.88 NE		
Golden Eagle Dr	0.80 NE		
Hawks Pass	0.75 NE		
I-39	0.34 NW		
Kennedy Dr	0.74 NW		
Lee Ln	0.89 NW		
Milwaukee Rd	1.00 NW		
Quail Run	0.86 NE		
Raven Dr	0.73 NE		
Reynolds Dr	0.86 NW		
Rock Ct	0.97 NW		
S Turtle Town Hall R	0.81 SE		
State Highway 81	1.00 NW		
Town Hall Rd	0.86 SE		
Turtle Town Hall Rd	0.86 SE		
Walnut St	0.96 SW		
Wyetta Dr	0.78 NW		

Attachment F:

Remediation & Redevelopment Map



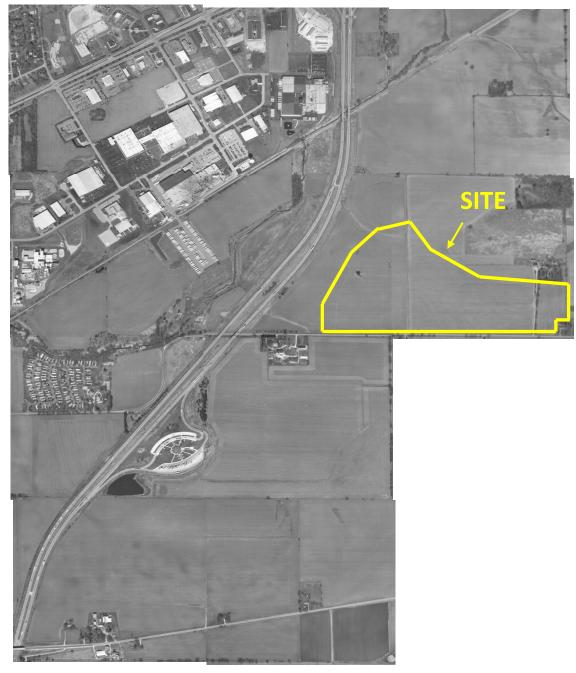


1950 Aerial Map

Attachment G: Aerial Photograph - 1950 Agricultural Property Area 2 of the Gateway Business Park Beloit, Wisconsin

Free Flow Technologies, Ltd.

Ň



2000 Aerial Map

Attachment G: Aerial Photograph - 2000

Agricultural Property Area 2 of the Gateway Business Park Beloit, Wisconsin








2008 Aerial Map

Ň

Attachment G: Aerial Photograph - 2008 Agricultural Property Area 2 of the Gateway Business Park Beloit, Wisconsin

Free Flow Technologies, Ltd. Attachment H:

Resumes



9918 North Alpine Road • Machesney Park, Illinois 61115 • Tel: 815-636-0166 • Fax: 815-636-0560

Angela conducts Phase I Environmental Site Assessments. Her responsibilities include report preparation, historical property use research, client communication, and site audits of residential, commercial, and industrial properties.

PROFESSIONAL EXPERIENCE

Staff Engineer, Superior Environmental Corp. Conducted Phase I environmental site assessments on residential, commercial, and industrial sites.

Staff Engineer, Fehr-Graham & Associates Performed compliance work with federal, state, and local environmental laws, regulations, and ordinances for several facilities in the local area. Obtained and maintained permits (i.e. air permit, NPDES, and waste stream profiles). Generated annual and biennial reports (i.e. Hazardous Waste, Non-Hazardous Waste, Tier II, Form R, Air Emissions, DOT Hazardous Materials and UST Financial Responsibility). Created written plans for compliance, such as Hazardous Waste Management, Storm Water, Spill Prevention Control and Countermeasure (SPCC), Slug Plans for Rock River Water Reclamation District and Waste Minimization Plans. Provided training in Hazardous Waste Management, Storm Water, and Spill Prevention Control and Countermeasure (SPCC). Performed MSDS maintenance with facilities.

Environmental Risk Coordinator, Woodward Governor Company Managed compliance with federal, state, and local environmental laws, regulations, and ordinances for three facilities located in Illinois (2) and New York. Obtained and maintained permits (i.e. air permit, NPDES, and waste stream profiles). Generated annual and biennial reports (i.e. Hazardous Waste, Non-Hazardous Waste, Tier II, Form R, Air Emissions, DOT Hazardous Materials and UST Financial Responsibility). Provided training in Hazardous Waste Management and Hazard Communication. Managed projects (i.e. internal auditing). Performed Safety Director duties for seven months while company searched for a new Safety Director.

Internship, Environmental Compliance Consulting, Ltd. Assisted with onsite environmental consulting.

EDUCATION/TRAINING

Bachelor of Science Civil Engineering with an emphasis on Environmental University of Wisconsin – Milwaukee, Milwaukee, WI; 1996

Bachelor of Science Applied Physics Beloit College, Beloit, WI; 1996

Engineer In Training Certification; 1998, Illinois

KEY PROJECTS

Holcomb State Bank, Rochelle, Illinois – Multiple Location Environmental Site Assessments. Conducted all aspects of Phase I environmental site assessments including record reviews, site inspections, report writing and documentation according to ASTM standards.

Stenstrom Real Estate Group, Rockford, Illinois – Multiple Location Environmental Site Assessments. Conducted all aspects of Phase I environmental site assessments including record reviews, site inspections, report writing and documentation according to ASTM standards.



9918 North Alpine Road • Machesney Park, Illinois 61115 • Tel: 815-636-0166 • Fax: 815-636-0560

Cris has twenty one years of experience in the environmental engineering field. His experience comes from both industry and consulting applications, with particular emphasis in air permitting and emission control systems. He has been involved with field investigations as well as design of soil and groundwater remediation systems including development of work plans, permit applications, bid documents, and investigation reports. He has also been involved with industrial ventilation and general plant engineering projects.

As Sr. Project Manager, Cris' responsibilities are; Conducting Leaking Underground Storage Tank (LUST), Hazardous Waste and site remediation investigations and corrective actions as well as preparing the documentation reports; Phase II site investigations, managing field activities, preparing environmental reports (Tier II, Hazardous Waste, Form R), providing remediation and contractor oversight and negotiating with state agencies; Preparing annual emission inventory reports, air construction and operating permit applications, storm water and waste water discharge permit applications, as well as Title V air permitting applications for clients in various industries (foundry, metal fabricating, ink manufacturing, paint manufacturing, paper board manufacturing, petroleum distributors, printing, and coating operations).

KEY PROJECTS

Brass Foundry – Regulatory Compliance Audit/Compliance Calendar (Dubuque, Iowa). Project Manager: Performed an extensive site visit and file review along with a review of current permit requirements and a regulatory review to determine current compliance status for the facility. Based on information obtained from reviews, prepared a detailed report documenting the current compliance status of the facility. In conjunction with the report a Compliance Calendar was prepared to facilitate compliance with future, requirements, reports and environmental compliance issues.

Investment Company – LUST Site Remediation (Rockford, Illinois). Project Manager: Performed an ex-situ bioremediation (land farming with nutrients) to clean up the site to the Illinois Environmental Protection Agency's (IEPA) Tiered Approach to Corrective Action (TACO) clean-up objectives. Prepared the Corrective Action Completion report for submittal to the IEPA. Report was reviewed and approved by the IEPA. The completed project resulted in a clean site and a No Further Remediation Letter from the IEPA.

Casting Cleaning Company – Industrial Ventilation Design/Layout (Fort Atkinson, Wisconsin). Project Manager: Performed engineering calculations and duct sizing for the proper collection and removal of particulate matter from casting cleaning operations at the facility in order to comply with OSHA regulations. Provided engineering calculations and drawings to client for bidding purposes.

Scrap Metal Shredding Operation – Construction/Operating Permit (Southern United States). Project Manager Prepared the construction/operating permit application for a new shredding machine and the associated baghouse. Project included assembling the required information, preparing the proper state permitting forms and performing the necessary engineering calculations for submittal to the state agency. The application resulted in a de-minimus change in the current FESOP permit for the facility.

Financial Institution – UST Removal & Site Remediation (Rockford, Illinois). Project Manager: Performed Phase II soils investigation to determine the extent of contamination from two underground storage tanks (UST) located on site. Performed a dig and haul remediation to clean up the site to the Illinois Environmental Protection Agency's (IEPA) Tiered Approach to Corrective Action (TACO) clean-up objectives. Prepared the required 20-day and 45-day reports as well as the Corrective Action Completion report and submitted them to the IEPA. Completed project resulted in a clean site and a No Further Remediation Letter from the IEPA.

Petroleum Distributor – Groundwater Monitoring & Remediation System O & M (Northern, Illinois). Project Manager: Performed soil and groundwater investigations, prepared remedial action reports and corrective action completion reports for various petroleum facilities located throughout northern Illinois. Implemented remedial technologies including enhanced bioremediation, excavation and disposal, soil vapor extraction and air sparging. Conducted groundwater monitoring in accordance with the remedial action plans.

Environmental Assessments/Audits (Illinois, Indiana and Wisconsin). Managed and/or conducted over 100 preacquisition assessments and/or audits (Phase I Environmental Site Assessments) per ASTM and US EPA requirements for various clients, including petroleum distributors, manufacturing and warehouse facilities, commercial establishments, lending institutions, investment companies and private individuals. Work included reviews of regulatory documents; on-site investigations; limited off-site investigations; and summary reports with findings, conclusions, and recommendations for environmental action concerning the subject properties.

Gray/Ductile Iron Foundry – Storm Water Discharge Permit Application (South Beloit, Illinois). Project Manager: Worked with local analytical laboratory to collect samples for analysis. Prepared site map with approximate drainage areas. Completed permit application forms and submitted the application and sampling results to the IEPA for review and approval.

Confidential Foundry Client – Construction/Operating Permit (Illinois). Project Manager: Prepared a joint construction/operating permit application for a new electric induction furnace, baghouse and gas fired air makeup unit. Project included assembling of the required information, preparing the necessary engineering calculations and the proper permit forms for submittal to the Illinois Environmental Protection Agency. The application resulted in the joint construction/operating permit being issued.

Metal Fabricator/Coating Operation – Title V Permit Application (Chicago, Illinois). Project Manager: Identified emission sources and regulated pollutants emitted. Gathered the required information, including site visits, necessary to complete the emission calculations and permit application forms. Submitted a fully detailed application to the IEPA and the local permitting authority for review and approval. Submitted updates to the application as necessary when clients' needs changed. Submitted application and updates resulted in the receipt of a letter of completeness from the IEPA.

Metal Fabricator/Coating Operation – Wastewater Discharge Permit (Broadview, Illinois). Project Manager: Identified all sources of wastewater discharge. Assembled the required information necessary, including site visits, to complete the permit application forms for the new powder coating operation. Included contacting the equipment manufacturer for machine specific design information. Permit applications were submitted to both the IEPA and the local permitting authority for review and approval. Held many conversations with State and local permit engineer to discuss the application and permit conditions. Applications resulted in receiving the proper discharge permits from both the State and local permitting authorities.

Ink Manufacturer – State Air Construction/Operating Permit (Cincinnati, Ohio). Project Manager: Identified emission sources and pollutants. Collected the required information, including site visits, to prepare the emissions calculations and complete the permit application forms. Application was submitted to the State for review and approval. Met with the State permit engineer to review permit application and negotiate the permit conditions. Application resulted in approved construction/operating permit for the facility.

Gray/Ductile Iron Foundry – Annual Emissions Report (Illinois/Wisconsin). Project Manager: Gathered annual production data, raw material usage, chemical usage and coating usage. Completed the necessary emission calculations for each regulated pollutant emitted. Completed emissions report and submitted it to the State agency.

Confidential Client – Illinois Site Remediation Program - Site Investigation and Remediation System Design (Morton Grove, Illinois). Project Engineer: Assisted in the development of sampling and analysis plan for subsurface (soil and groundwater) site investigation. Performed field investigation, sampling and documentation. Assisted in the design of the soil and groundwater remediation system employed to clean up the site to IEPA cleanup objectives. Prepared bid documents and plans.

Gray/Ductile Iron Foundry – UST Removal (South Beloit, Illinois). Project Manager: Worked with contractors on the removal of numerous underground storage tanks from abandoned gas station on foundry property. Registered the tanks with the Illinois State Fire Marshall, reported leaking UST's to IEMA and completed the required IEPA 20-day and 45-day reports associated with a leaking UST.

Metal Fabricator/Coating Operation – SARA 312 & 313 Annual Report (Chicago, Illinois). Project Manager: Collected annual raw material and chemical usage as well storage capacities in order to complete the annual community-right-to-know reports. Determined regulated materials and chemicals through regulatory review and review of MSDS'. A copy of each report was submitted to the Federal, State and Local authorities for their records and community knowledge.

Gray/Ductile Iron Foundry – Wastewater Discharge Permit (Illinois/Wisconsin). Project Manager: Identified all sources of wastewater discharge. Determined discharge flow rates. Completed the required permit application forms for each facility. Identified possible pollutants in discharge through the review of MSDS' and sample analysis. Submitted application to the local authorities in Illinois and Wisconsin for review and approval. Applications resulted in an approved permit for each facility.

Printing Company – Annual Emissions Report (Chicago, Illinois). Project Manager: Assembled annual production data, raw material usage, chemical usage and coating usage. Completed the necessary emission calculations for each regulated pollutant emitted. Completed emissions report and submitted it to the State agency.

Gray/Ductile Iron Foundry – Title V Permit Application (Illinois/Wisconsin). Project Manager: Identified emission sources and regulated pollutants emitted. Gathered the required information necessary to complete the emission calculations and permit application forms. Prepared applications for each facility located in Illinois and Wisconsin. Completed permit applications were submitted to the IEPA and the WDNR for review and approval.

Paint Manufacturer – Wastewater Discharge Permit (Rockford, Illinois). Project Manager: Identified all sources of wastewater discharge. Determined discharge flow rates. Identified possible pollutants in discharge through the review of MSDS' and sample analysis. Prepared permit application forms. Submitted application to the Rock River Water Reclamation District for review and approval. Met with permit engineer to review the application and permit conditions. Application resulted in an approved permit for the facility.

Gray/Ductile Iron Foundry – Equipment Installation (Illinois/Wisconsin). Project Manager: Responsible for preparing project justifications, preparing project specification statements, obtaining price quotes, and selection of vendor/contractor. Duties included organizing and overseeing equipment installation and verification in order to complete projects in a timely manner. Projects included new/used equipment installations, pollution control equipment, and building additions/maintenance/repair.

Gray/Ductile Iron Foundry – SARA 312 & 313 Annual Report (Illinois/Wisconsin). Project Manager: Collected annual raw material and chemical usage as well as storage capacities in order to complete the annual community-right-to-know reports. Determined regulated materials and chemicals through regulatory review and review of MSDS'. A copy of each report was submitted to the Federal, State and Local authorities for their records and community knowledge.

Metal Fabricator/Coating Operation – State Air Construction/Operating Permit (Broadview, Illinois). Project Manager: Identified emission sources and pollutants. Collected the required information, including site visits and conversations with the equipment manufacturer, to prepare the emissions calculations and complete the permit application forms. Application was submitted to the IEPA and the local permitting authority for review and approval. Both applications resulted in approved construction/operating permits for the facility.

Ink Manufacturer – Regulatory Review and Permitting Strategies – (Various States). Project Engineer: Worked with ink manufacturing operations to develop Title V and State air permitting strategies for multiple facilities located in 14 different states. Prepared and documented regulatory reviews for each state.

Metal Fabricator/Coating Operation – Annual Emissions Report (Chicago, Broadview and Naperville, Illinois). Project Manager: Collected annual production data, chemical usage, raw material usage and coating usage. Completed the necessary emission calculations for each regulated pollutant emitted. Completed emissions report and submitted it to the State agency.

Paint Manufacturer – Equipment Installation – (Rockford, Illinois). Project Manager: Responsible for preparing project justifications, preparing project specification statements, obtaining price quotes, and selection of vendor/contractor. Duties included organizing and overseeing equipment installation and verification in order to complete projects in a timely manner. Projects included new/used equipment installations, pollution control equipment, and building additions/maintenance/repair.

Printing Industry of Illinois – Compliance Manual (Chicago, Illinois). Project Engineer: Co-author of compliance manual for the Printing Industry of Illinois. Manual was written to help printers in the state of Illinois with environmental compliance issues. Participated in training and information conferences held throughout the state.

EDUCATION/TRAINING

Bachelor of Science Mechanical Engineering University of Wisconsin-Platteville, 1990 Associate of Science General Engineering Rock Valley College, 1987

- OSHA 40-Hour Hazardous Materials & Site Investigation Course
- OSHA 8-Hour Site Supervisor/Refresher Course
- OSHA Confined Space Entry Trained

REGISTRATION AND CERTIFICATION

Licensed Professional Engineer – Wisconsin, Illinois, Indiana & Arkansas Certified Site Assessor – State of Wisconsin PEFCA Registered Consultant – State of Wisconsin

PUBLICATIONS

Co-author of "Compliance Plus Guide" prepared for the Printing Industry of Illinois, 1997.

PROFESSIONAL AFFILIATIONS

Member of American Foundry Society, Stateline Chapter, Chapter Board Member (Education/Environmental Liaison) Member of American Foundry Society 10E (Air Quality) & 10F (Water & Waste) Environmental Committees Illinois Society of Professional Engineers (ISPE) National Society of Professional Engineers (NSPE) Attachment I:

Contract

Technologies, Ltd.

ree Flow

815/962-1467 Fax 815/962-1516

To: Mr. Andrew Janke City of Beloit 100 State Street Beloit, WI 53511 Date: April 11, 2007 Project Name: Phase I Environmental Site Assessment Gateway Industrial Park (Areas 1 & 2 - see map) Project Number: 367.15

The Agreement consists of the following documents:

- (a) I This Work Authorization Form
- (b) E Scope of Services ("Proposal"); attached
- (c) Client Purchase Order:
 - Free Flow Technologies General Terms and Conditions, attached
 - Terms and Conditions of Engineering Services Agreement
- (d) Change orders that may be authorized at various times throughout the Project

(e) Schedule of Charges

Acceptance:

Authorization for Free Flow Technologies, Ltd. to commence work included in the Proposal constitutes acceptance of this Agreement. Acceptance can be made by signing in the place provided below, or by oral authorization to Free Flow Technologies, Ltd to commence work prior to signing. Acceptance is limited to the terms stated herein, and any additional or different terms are rejected unless expressly agreed to in writing by Free Flow Technologies, Ltd.

WORK AUTHORIZATION FORM

Schedule:

Approximate Start Date: Upon receipt of the signed work authorization

Approximate Completion Date: Approximately 3 weeks after receipt of signed work authorization

Basis for Payment:

□ Time & Expense

🗷 Lump Sum

Summary of Scope of Services (See Attached Proposal)

tem I: Phase I	Environmental Site	Assessment (see	attached p	roposal)				Vi
tem 2:								
					n vite			
	and the second se	Total			· · · ·	· · · ·		·····

This Proposal is valid until December 31, 2007.

I agree with the following payment terms: All invoices are due and payable within 30 days of the billing date independent of closing date unless other arrangements are made. An interest rate of 1.5% per month will be applied to invoices past 30 days. In the event client defaults on payment, client shall be responsible for reasonable attorney fees and costs of collection.

Agreed To: Free Flow Technologies, Ltd.

Signature

Cristopher Proctor, PE Printed Name

April 11, 2007 Date Agreed To: City of Beloit

Printed Name

PHASE I ENVIRONMENTAL SITE ASSESSMENT Agricultural Property Area 2 of the Gateway Business Park Beloit, WI 53511

> Prepared For: Mr. Andrew Janke City of Beloit 100 State Street Beloit, Wisconsin 53511

Prepared By: Free Flow Technologies, Ltd. 9918 North Alpine Road Machesney Park, Illinois 61115 (815) 636-0166 Free Flow Technologies, Ltd. Job # 367.18

Angela P. Jevremovic, EIT

Date

Cristopher Proctor, PE

Date

ABSTRACT

Free Flow Technologies, Ltd. (Free Flow) has conducted a Phase I environmental assessment of the property known as AGRICULTURAL PROPERTY, AREA 2 OF THE GATEWAY BUSINESS PARK, BELOIT, WISCONSIN 53511. The purpose of the Phase I assessment was (1) to conduct a site history and review of the land usage; (2) to identify recognized environmental conditions on the property in accordance with the applicable ASTM standards; and (3) to identify the presence or likely presence of a release or a substantial threat of a release of a petroleum product, hazardous substance or pesticide at, on, to, or from the property. This assessment was conducted in accordance with the applicable provisions of the Wisconsin Department of Natural Resources and ASTM Standards E1527-05 and E1528-06. Angela P. Jevremovic of Free Flow conducted the property survey on April 18, 2012. The interviewing process and review of regulatory databases were conducted between April 6, 2012 and April 23, 2012. No recognized environmental conditions were noted with respect to the property.

TABLE OF CONTENTS

1.0 INTRODUCTION	1
1.1 PURPOSE	1
1.2 DETAILED SCOPE OF SERVICES	
1.3 SIGNIFICANT ASSUMPTIONS	
1.4 LIMITATIONS AND EXCEPTIONS OF ASSESSMENT	1
1.5 SPECIAL TERMS AND CONDITIONS	
1.6 USER RELIANCE	2
2.0 SITE DESCRIPTION	2
2.1 LOCATION AND LEGAL DESCRIPTION	2
2.2 STE AND VICINITY GENERAL CHARACTERISTICS	
2.4 DESCRIPTION OF STRUCTURES, ROADS, AND OTHER IMPROVEMENTS ON SITE	2
2.5 CURRENT USES OF ADJOINING PROPERTIES	
3.0 USER PROVIDED INFORMATION	3
3.1 TITLE RECORDS	
3.1 TITLE RECORDS	
3.3 SPECIALIZED KNOWLEDGE	
3.4 VALUATION REDUCTION FOR ENVIRONMENTAL ISSUES	3
3.5 OWNER, PROPERTY MANAGER, AND OCCUPANT INFORMATION	
3.6 REASON FOR PERFORMING PHASE I	3
3.7 OTHER	3
4.0 RECORDS REVIEW	3
4.1 STANDARD ENVIRONMENTAL RECORD SOURCES	
4.1 STANDARD ENVIRONMENTAL RECORD SOURCES	
4.1.2 CERCLIS Sites	
4.1.3 CERCLIS Siles	
4.1.4 RCRA CORRACTS Facilities	
4.1.5 RCRA NON-CORRACTS TSD Facilities	
4.1.6 RCRA Generators	
4.1.7 ERNS List	
4.1.8 Solid Waste Landfill Sites	
4.1.9 LUST Sites	
4.1.9 LOST Sites	
4.1.11 RCRA NLR Sites	
4.1.12 State Spill Sites	
4.1.13 State Other Sites	
4.2 ADDITIONAL ENVIRONMENTAL RECORD SOURCES	
4.2.1 Wisconsin DNR Information	
4.2.2 COMM Information	
4.3 PHYSICAL SETTING SOURCES	
4.3.1 Topographic Map Information	8
4.3.2 Soil Conservation Service Soil Maps	8
4.4 HISTORICAL USE INFORMATION ON THE PROPERTY	8
4.4.1 Aerial Photographs	8
4.4.2 Fire Insurance Maps	
4.4.3 Tax Files	
4.4.4 Title Information	
4.4.5 City Directory Information	
4.4.6 Building Department Records	
4.4.7 Zoning/Land Use Records	
4.4.8 Fire Department Records	11

4.4.9 Health Department Records	11
4.5 HISTORICAL USE INFORMATION ON ADJOINING PROPERTIES	11
5.0 SITE RECONNAISSANCE	
5.1 METHODOLOGY AND LIMITING CONDITIONS	11
5.2 GENERAL SITE SETTING.	
5.2.1 Current Property Use	
5.2.2 Past Property Use	
5.2.3 Current Uses of Adjoining Properties	12
5.2.4 Past Uses of Adjoining Properties	
5.2.5 Current or Past Uses in the Surrounding Area	12
5.2.6 Geologic, Hydrogeologic, Hydrologic, and Topographic conditions	
5.2.7 General Description of Structures	
5.2.8 Potable Water Supply	
5.2.9 Sewage Disposal System	
5.3 INTERIOR/EXTERIOR OBSERVATIONS	
5.3.1 Hazardous Substances in Connection with Identified Uses	
5.3.2 Storage Tanks	
5.3.3 Odors	
5.3.4 Pools of Liquid	
5.3.5 Drums 5.3.6 Hazardous Substance and Petroleum Products Containers	
5.3.7 Unidentified Substance Containers	
5.3.8 Polychlorinated Biphenyls (PCBs)	
5.4 INTERIOR OBSERVATIONS	
5.4.1 Heating/Cooling	
5.4.2 Stains or Corrosion	
5.4.3 Drains and Sumps	
5.5 EXTERIOR OBSERVATIONS	
5.5.1 Pits, Ponds, or Lagoons	
5.5.2 Stained Soil or Pavement	13
5.5.3 Stressed Vegetation	14
5.5.4 Solid Waste	
5.5.5 Waste Water	14
5.5.6 Wells	
5.5.7 Septic Systems	14
6.0 INTERVIEWS WITH OWNERS AND OCCUPANTS	14
6.1 INTERVIEW WITH OWNER 6.2 INTERVIEW WITH KEY SITE MANAGER	
6.3 INTERVIEW WITH RETSITE MANAGER	
6.4 INTERVIEWS WITH LOCAL GOVERNMENT OFFICIALS	
6.4.1 Local Fire Department	
6.4.2 Local Health Department	14
6.4.3 Local Environmental Agency	14
6.5 INTERVIEWS WITH OTHERS	15
7.0 SUMMARY OF FINDINGS	
8.0 OPINION	
9.0 CONCLUSIONS	
10.0 DEVIATIONS	
10.0 DEVIATIONS	
12.0 ADDITIONAL SERVICES	
13.0 REFERENCES	
Phase I Environmental Site Assessment	page iii

Tables:

- 1. LUST Sites
- 2. UST Sites
- 3. State Spill Sites
- 4. State Other Sites
- 5. BRRTS Information
- 6. COMM Information
- 7. Aerial Photograph Information
- 8. Assessor Information
- 9. Title Information

Attachments:

- A. Site Location Map
- B. USGS Topographic Map
- C. Plat Map
- D. Photograph Documentation & Site Inspection Checklist
- E. Database Report on the Subject Property
- F. RR Map
- G. Aerial Photographs
- H. Resumes
- I. Contract

1.0 INTRODUCTION

1.1 PURPOSE

The purpose of the Phase I assessment was (1) to conduct a site history and review of the land usage; (2) to identify recognized environmental conditions on the property in accordance with the applicable ASTM standards; and, (3) to identify the presence or likely presence of a release or a substantial threat of a release of a petroleum product, a hazardous substance or pesticide at, on, to, or from the property. Recognized environmental conditions are defined by ASTM as follows: The presence or likely presence of any hazardous substances or petroleum products under conditions that indicate an existing release, a past release, or a material threat of a release of any hazardous substances or petroleum products into structures on the property or into the ground, groundwater, or surface water of the property. The term includes hazardous substances or petroleum products even under conditions in compliance with laws. The term is not intended to include de minimis conditions that generally do not present a material risk of harm to public health or the environment and that generally would not be the subject of an enforcement action if brought to the attention of appropriate government agencies.

1.2 DETAILED SCOPE OF SERVICES

The scope of work is limited by the specific purpose of the Phase I assessment. Our scope of work included a site inspection, interviews with key personnel, and a review of regulatory databases. No sampling was conducted. There are no warranties or representations, expressed or implied, included or intended in this report. We have not been retained to provide advice or consultation on any other environmental or engineering matters relating to the property. Such matters as compliance with zoning and building codes, wetlands, OSHA, stormwater, pretreatment, permitting, contingency planning, training, and other environmental or engineering requirements are outside the scope of this assessment.

The site reconnaissance included an inspection of the property by Angela P. Jevremovic of Free Flow. This inspection included all site boundaries and was conducted on April 18, 2012. This environmental assessment has been conducted and prepared in accordance with customary methods and practices in the field of environmental science and engineering. Free Flow used professional judgment in presenting information and formulating recommendations. Nevertheless, environmental assessments are inherently limited in the sense that information obtained is based on limited research and site investigation.

1.3 SIGNIFICANT ASSUMPTIONS

For the purposes of this report, we have made an estimation of groundwater flow. However, localized groundwater flow direction is site specific and may vary according to seasonal fluctuations.

1.4 LIMITATIONS AND EXCEPTIONS OF ASSESSMENT

The information contained within this environmental assessment is based on the conditions of the subject property at the time of our survey. Future activities or operations that may alter the environmental conditions of the subject property are not addressed in this report.

1.5 SPECIAL TERMS AND CONDITIONS

No special terms or conditions were employed during the preparation of the Phase I Environmental Assessment. This assessment was conducted in accordance with ASTM Standards E1527-05 and E1528-06.

1.6 USER RELIANCE

The information contained in this report is confidential in nature. This report is exclusively for the use and benefit of the City of Beloit and its representatives. It is not for the use or benefit of any other person or entity.

2.0 SITE DESCRIPTION

2.1 LOCATION AND LEGAL DESCRIPTION

The subject property is located in a rural area east of the City of Beloit in Rock County, Wisconsin. The property is situated south and east of Gateway Boulevard, and north of Colley Road. The area has several property identification numbers and addresses which are found in Section 4.4.3, Tax Files. The property is located in part of the southeast quarter of Section 29 and part of the southwest quarter of Section 28, Township 1 North, Range 13 East of the Fourth Principal Meridian. A map of the area is provided in Attachment A, a United States Geological Survey Topographic Map is included in Attachment B and a plat map/site plan (indicating property boundaries) is provided in Attachment C.

2.2 SITE AND VICINITY GENERAL CHARACTERISTICS

The subject property consists of a total of approximately 79 acres of land east of Beloit. No buildings are located on the property. The land consists of some agricultural areas, dirt areas, and grassy areas. See Attachment D for photographic documentation of site conditions.

Visual inspection of the soil surface indicates no areas of apparent spills or contamination. No dead or discolored areas were evident.

The neighboring properties consist of commercial/light industrial properties, agricultural properties and a residential property.

2.3 CURRENT USE OF PROPERTY

The property is currently being used for farming and is currently owned by the Beloit Economic Development Corporation.

2.4 DESCRIPTION OF STRUCTURES, ROADS, AND OTHER IMPROVEMENTS ON SITE

No improvements were observed on the property.

2.5 CURRENT USES OF ADJOINING PROPERTIES

The following property uses were observed in the immediate vicinity of the subject site:

- North: Gateway Blvd. and agricultural properties.
- East: Agricultural and residential properties.

- South: Colley Road; beyond which is a commercial/light Industrial property (Specialty Tool, Inc.) and agricultural properties.
- West: Gateway Blvd.; beyond which is a commercial/light industrial property (The Morse Group) and agricultural properties.

3.0 USER PROVIDED INFORMATION

3.1 TITLE RECORDS

The City of Beloit did not provide any title records.

3.2 ENVIRONMENTAL LIENS OR ACTIVITY AND USE LIMITATIONS

The City of Beloit was not aware of any environmental liens or activity and use limitations for the subject property.

3.3 SPECIALIZED KNOWLEDGE

The City of Beloit was not aware of any environmental problems associated with the subject property.

3.4 VALUATION REDUCTION FOR ENVIRONMENTAL ISSUES

The City of Beloit was not aware of any valuation reduction of the subject property due to environmental issues.

3.5 OWNER, PROPERTY MANAGER, AND OCCUPANT INFORMATION

The subject property is currently owned by Beloit Economic Development Corp. The property is currently being used as farmland.

3.6 REASON FOR PERFORMING PHASE I

Free Flow was retained by the City of Beloit to perform this Phase I Environmental Assessment due to potentially selling the property.

3.7 OTHER

No other information was provided by the City of Beloit.

4.0 RECORDS REVIEW

The following information is based on the site survey, interviews, and regulatory records review. The following subjects are addressed: NPL, CERCLIS, NFRAP, CORRACTS, RCRA TSDs, RCRA generators, ERNS, SWL, leaking underground storage tank (LUST) sites, USTs, RCRA NLR, State Spill, and State Other sites.

The ASTM Standards for Phase I Environmental Assessments (E1527-05 and E1528-06) require that Phase I reports evaluate surrounding properties to assess their potential to impact the subject property. Free Flow contracted FirstSearch Technology Corporation (FirstSearch) to perform a database search of NPL, CERCLIS, NFRAP, CORRACTS, RCRA TSDs, RCRA generators, ERNS, SWF, LUSTs, USTs, RCRA NLR State Spill, and State Other

sites in the area of the subject property. This report can be found in Attachment E. Free Flow carefully reviewed information provided by FirstSearch and made additional inquiries as necessary. Sites that may have the potential to impact the subject property are marked with an asterisk (*). Those sites without an asterisk do not have the potential to impact the subject property. The potential of a site to impact the property is evaluated by 1) direct visual observations (spills, discharges, storage areas, etc.), 2) from information obtained through research of available records relating to matters such as potential soil/groundwater contamination, migratory pathways, etc., 3) from visual inspection of any listed sites, 4) information obtained through the regulatory database search, 5) estimated direction of groundwater flow, and 6) from the proximity/location of any other sites with regard to the subject property.

4.1 STANDARD ENVIRONMENTAL RECORD SOURCES

4.1.1 NPL Sites

The United States Environmental Protection Agency (USEPA) maintains the National Priority List (NPL). Sites on the NPL have been identified by the USEPA as the sites in need of immediate cleanup. Hazardous waste sites are first placed on the CERCLIS list, then further evaluated using the Hazard Ranking System. The sites receiving the highest scores under the Hazard Ranking System may be placed on the NPL. The subject property is not listed on the NPL. No NPL sites are listed within one mile of the subject property.

4.1.2 CERCLIS Sites

The Comprehensive Environmental Response, Compensation, and Liability Act (CERCLA, also known as Superfund) of 1980 created a federal program to contain and remove releases of hazardous substances, and to identify and clean up sites contaminated with hazardous substances. The USEPA controls the implementation of CERCLA in coordination with State Agencies.

The USEPA publishes a federal data base containing all sites reported to the Agency as potential contamination problems. This database, known as CERCLIS (CERCLA Information System), was searched by FirstSearch and has been reviewed by Free Flow to more fully characterize the subject site and its surrounding properties. This list is an automated inventory of all reported sites under review for study or clean up under CERCLA. The subject property is not listed on CERCLIS. No CERCLIS sites are listed within one mile of the subject property.

4.1.3 CERCLIS NFRAP Sites

The USEPA also publishes a list of CERCLA sites that have been reclassified as No Further Remedial Action Planned (NFRAP). This was begun in February of 1995 as part of the Brownfields Redevelopment Program. These former CERCLIS sites have been delisted because a lack of significant contamination was found. The subject property is not listed as a CERCLIS NFRAP site. No CERCLIS NFRAP sites are listed within one mile of the subject property.

4.1.4 RCRA CORRACTS Facilities

The Resource Conservation and Recovery Act (RCRA) of 1976 established the basic framework for federal regulation of hazardous waste. RCRA regulates the generation, transportation, treatment, storage, and disposal of hazardous waste through a comprehensive "cradle to grave" network of hazardous-waste management.

The USEPA maintains the CORRACTS database of corrective action sites which includes all sites where corrective action has been reported. The subject property is not listed on CORRACTS. No CORRACTS facilities are listed within one mile of the subject property.

4.1.5 RCRA NON-CORRACTS TSD Facilities

The USEPA maintains the Resource Conservation and Recovery Information System (RCRIIS) database, which contains information on hazardous waste handlers regulated by the USEPA under RCRA. The treatment, storage and disposal facility (TSD) database is a subset of the complete RCRIS file and includes facilities which treat, store, dispose, or incinerate hazardous waste. The subject property is not listed as a TSD facility. No RCRA TSD facilities are listed within one-half mile of the subject property.

4.1.6 RCRA Generators

The USEPA generates a list of RCRA generators. These are facilities that generate large or small quantities of hazardous waste. To more fully characterize the environmental conditions of the subject site, FirstSearch conducted a search of RCRA generators within one-quarter mile of the site. The subject property is not listed as a RCRA generator. No RCRA generators are listed within one-quarter mile of the subject property.

4.1.7 ERNS List

The Emergency Response Notification System (ERNS) is a computer database that contains information about notifications of releases of oil and hazardous substances that have occurred throughout the United States and have been reported to the National Response Center, the ten USEPA Regions, or the U.S. Coast Guard. FirstSearch conducted a review of ERNS. The subject property is not listed on ERNS. No ERNS sites are located within one-quarter mile of the subject property.

4.1.8 Solid Waste Landfill Sites

The Solid Waste Landfill Site is the WDNR database listing of active and historic landfills. The subject property is not listed as a Solid Waste Landfill Site. No Solid Waste Landfill Sites are listed within one half mile of the subject property.

4.1.9 LUST Sites

The Wisconsin Department of Natural Resources (WDNR) publishes a list of Leaking Underground Storage Tank (LUST) Sites. This list is based on reported incidents of releases to the Agency. LUST sites pose environmental risks to neighboring properties due to their potential for subsurface migration (through soil or groundwater) of contaminants. To more fully characterize the environmental conditions of the subject site, FirstSearch has conducted a search of reported LUST sites within one-half mile of the subject site. The subject property is included on the LUST listing. No other LUST sites are located within one-half mile of the subject property.

NAME	ADDRESS	DISTANCE/ DIRECTION	STATUS
3949 E. Colley Road*	3040 E. Colley Road	SUBJECT PROPERTY	Closed
	Beloit, WI 53511		NFR Letter sent 1/31/05

TABLE 1. LUST SITES

* Potential to Impact the Subject Property

For the purposes of this report, we have made an estimation of groundwater flow. However, localized groundwater flow direction is site specific and may vary according to seasonal fluctuations. Groundwater flow on the subject property varies due to the size of the subject property based on surface topography.

4.1.10 UST Sites

The Wisconsin Department of Commerce (COMM) maintains records of registered USTs and ASTs in Wisconsin. USTs and ASTs are potential sources of environmental concern because of the possibility of spillage and/or leakage of petroleum products or chemicals into the ground. If released, these products have the potential to cause adverse health effects (contamination of drinking water) or life-threatening situations (fires or explosions). For these reasons, Free Flow has inspected the site for evidence of USTs and ASTs. No physical evidence (vent or fill pipes) of any USTs was noted on the subject property. FirstSearch reviewed the COMM listing to determine if the site has any registered USTs or ASTs. The subject property did appear on the COMM listing.

Neighboring sites with USTs and ASTs also have the potential to contaminate the soil and groundwater. For this reason, FirstSearch has reviewed the COMM listing of registered USTs and ASTs in and around the area of the subject property. The following registered UST and AST sites are listed within one-quarter mile of the subject property.

NAME	ADDRESS	DISTANCE/ DIRECTION	STATUS
City of Beloit*	3949 E. Colley Road Beloit, WI 53511	SUBJECT PROPERTY	Closed/Removed 1 UST (Closed/Removed)
Boutelle Realty*	Unknown Beloit, WI 53511	0.23 miles SW ADJACENT PROPERTY	Active 1 UST (Abandoned without product) 3 USTs (In Use)
Lester Wallace*	Route 1 (Colley Rd.) Beloit, WI	0.25 miles SW	Closed 1 UST (Abandoned without product)

TABLE 2. UST SITES

* Potential to Impact the Subject Property

As previously stated, groundwater flow on the subject property varies due to the size of the subject property based on surface topography.

4.1.11 RCRA NLR Sites

The USEPA maintains the RCRA Information System sites. This is a database of facilities not currently classified by the USEPA but still included in the RCRIS database. Reasons for non-classification include: failure to report in a timely matter; no longer in business; no longer in business at the listed address; and no longer generating hazardous waste materials in quantities that require reporting. The subject property is not listed as an NLR site. No NLR sites are located within one-half mile of the subject property.

4.1.12 State Spill Sites

The State Spill Sites is the Wisconsin Department of Natural Resources listing of all spills as maintained by the Remediation and Redevelopment Program Division. The subject property is not listed on the State Spill sites. The following State Spill sites are listed within one-half mile of the subject property:

NAME	ADDRESS	DISTANCE/ DIRECTION	N STATUS		
Kettle Foods Spill*	3150 Kettle Way Beloit, WI 53511	0.5 miles SW	Spill occurred 5/31/08 Spill closed 10/9/08		
Betoli, Witsoft in Inpact the Subject Property					

TABLE 3. STATE SPILL SITES

* Potential to Impact the Subject Property

As previously stated, groundwater flow on the subject property varies due to the size of the subject property based on surface topography.

4.1.13 State Other Sites

The State Other Sites is the Wisconsin Department of Natural Resources listing of Emergency Repair Program sites which is a database of non-LUST cleanup sites. The subject property is not listed on the State Other sites. The following State Other sites are listed within one-half mile of the subject property:

TABLE 4. STATE OTHER SITES

NAME	ADDRESS	DISTANCE/ DIRECTION	STATUS	
Boettel Rental Property*	Colley Road	0.21 miles SW	Closed	
	Beloit, WI 53511	ADJACENT PROPERTY	NFR letter 2/8/95	
* Potential to Impact the Subject Property				

* Potential to Impact the Subject Property

As previously stated, groundwater flow on the subject property varies due to the size of the subject property based on surface topography.

4.2 ADDITIONAL ENVIRONMENTAL RECORD SOURCES

4.2.1 Wisconsin DNR Information

The mission of the Wisconsin Department of Natural Resources (DNR) is to protect and enhance our natural resources: our air, land, and water; our wildlife, fish and forests and the ecosystems that sustain all life. The DNR is divided into seven main divisions – air and waste, land, forestry, water, customer assistance and external relations, administration and technology, and enforcement and science – to fulfill the mission statement. Free Flow conducted a search via the internet on the Bureau for Remediation and Redevelopment Tracking System (BRRTS) database within the DNR website. On the BRRTS website, the Remediation and Redevelopment (RR) Map was also viewed. This shows the location of 3949 E. Colley Road on the subject property. The Remediation and Redevelopment map can be found as Attachment F. The following information was found for the subject property.

NAME	ADDRESS	DISTANCE/ DIRECTION	STATUS	
3949 E. Colley Road*	3949 E. Colley Road	SUBJECT PROPERTY	LUST Incident	
	Beloit, WI 53511		Status: Closed as of 1/31/05	
* Detential to Impact the Cubicat Draparty				

* Potential to Impact the Subject Property

As previously stated, groundwater flow on the subject property varies due to the size of the subject property based on surface topography.

4.2.2 COMM Information

The Wisconsin Department of Commerce (COMM) provides the following services: the program for petroleum and chemical tanks. The COMM specifically maintains records on underground and aboveground storage tanks in the State of Wisconsin. Free Flow conducted a search via the internet on the COMM database. The following information was found for the subject property.

TABLE 6.	COMM INFORMATION
----------	------------------

NAME	ADDRESS	DISTANCE/ DIRECTION	STATUS	
3949 E. Colley Road*	3949 E. Colley Road Beloit, WI 53511	SUBJECT PROPERTY	UST Contents: Fuel Oil Capacity: 1,000 gallons	
* Potential to Impact the Subject Property				

Potential to Impact the Subject Property

As previously stated, groundwater flow on the subject property varies due to the size of the subject property based on surface topography.

4.3 PHYSICAL SETTING SOURCES

4.3.1 Topographic Map Information

Free Flow obtained a copy of the U.S.G.S. Topographic Map, Shopiere Quadrangle. A copy of the area of the subject property as it appears on the U.S.G.S. map is included in Attachment B.

4.3.2 Soil Conservation Service Soil Maps

Free Flow reviewed the USDA's Soil Survey of Rock County (Soil Survey). Based on information obtained through the Soil Survey, it appears the soil in the vicinity of the subject property has many classifications. More information can be provided upon request.

4.4 HISTORICAL USE INFORMATION ON THE PROPERTY

Review of historical research conducted by Free Flow indicates the property has been agricultural and/or residential since at least 1950. Sections 4.4.1 through 4.4.10 detail the historical information reviewed by Free Flow.

4.4.1 Aerial Photographs

Free Flow reviewed aerial photographs for the area of the subject property which were obtained from the Rock County Engineering Department. The following information was obtained from the aerial photographs:

DATE	INFORMATION		
1950	The subject property appears agricultural. Colley Road is to the south. There is a residential property to the east and another to the north. The remaining adjacent properties are agricultural.		
2000	The subject property as well as the remaining properties appear relatively unchanged from the 1950 aerial photograph.		
2008	The subject property appears relatively unchanged from the 2000 aerial photograph. Gateway Blvd has been constructed surrounding the northwest border of the property. The residential property to the north is no longer there. A light industrial property is now located to the south with another one to the northwest. The remaining surrounding properties appear relatively unchanged from the 2000 aerial photograph.		

TABLE 7. AERIAL PHOTOGRAPH INFORMATION

See Attachment G for a copy of the aerial photographs.

4.4.2 Fire Insurance Maps

Fire insurance maps, such as the Sanborn Fire Insurance Maps, were originally produced by private companies to provide insurance companies with information on the fire risks of buildings. Fire insurance maps also provide valuable information on the past use of the property. Free Flow conducted a search for historic fire insurance maps of the subject property. Sanborn Fire Insurance Maps were not available for the subject property.

4.4.3 Tax Files

Free Flow contacted the City of Beloit Engineering Division for additional information concerning the subject property located in Turtle Township. The Engineering Division gave the following information.

PIN	ADDRESS	SQUARE FOOTAGE	ACREAGE	OWNER	CURRENT ZONING
2285-1000	1301 Gateway Blvd.	245,369	5.6329	Beloit Economic	M-2
	Beloit, WI			Development	General Manufacturing
2285-1005	1351 Gateway Blvd.	284,403	6.5290	Beloit Economic	M-2
	Beloit, WI			Development	General Manufacturing
2285-1010	1405 Gateway Blvd.	346,437	7.9531	Beloit Economic	M-2
	Beloit, WI			Development	General Manufacturing
2285-1015	3200 Apex Drive	134,945	3.0979	Beloit Economic	M-2
	Beloit, WI			Development	General Manufacturing
2285-1020	3220 Apex Drive	124,076	2.8484	Beloit Economic	M-2
	Beloit, WI			Development	General Manufacturing
2285-1025	3240 Apex Drive	292,336	6.7111	Beloit Economic	M-2
	Beloit, WI			Development	General Manufacturing
2285-1030	3330 Apex Drive	165,027	3.7885	Beloit Economic	M-2
	Beloit, WI			Development	General Manufacturing
2285-1035	3350 Apex Drive	171,165	3.9294	Beloit Economic	M-2
	Beloit, WI			Development	General Manufacturing
2285-1040	3370 Apex Drive	169,906	3.9005	Beloit Economic	M-2
	Beloit, WI			Development	General Manufacturing
2285-1045	3400 Venture Drive	184,607	4.2380	Beloit Economic	M-2
	Beloit, WI			Development	General Manufacturing
2285-1050	905 Tubbs Drive	171,143	3.9289	Beloit Economic	M-2
	Beloit, WI			Development	General Manufacturing
2285-1055	3395 Colley Road	138,172	3.1720	Beloit Economic	M-2
	Beloit, WI			Development	General Manufacturing
2285-1060	3355 Colley Road	149,646	3.4354	Beloit Economic	M-2
	Beloit, WI			Development	General Manufacturing
2285-1065	3305 Colley Road	167,919	3.8549	Beloit Economic	M-2
	Beloit, WI			Development	General Manufacturing
2285-1070	3275 Colley Road	223,624	5.1337	Beloit Economic	M-2
	Beloit, WI			Development	General Manufacturing
2285-1075	3215 Colley Road	274,450	6.3005	Beloit Economic	M-2
	Beloit, WI			Development	General Manufacturing
2285-1080	3155 Colley Road	186,672	4.2854	Beloit Economic	M-2
	Beloit, WI			Development	General Manufacturing

TABLE 8. ASSESSOR INFORMATION

4.4.4 Title Information

Ginocchio Enterprises, Inc. of Fox Lake, Illinois, conducted a 60 year deed search report for the subject property. Ownership has not changed for the parcels from the May 2007 title search. The following table illustrates the information received from Ginocchio Enterprises, Inc.

DATE	INSTRUMENT	GRANTOR	GRANTEE
9/13/05	Plat of Subdivision	Beloit Economic Development	Gateway Business Park
1/6/05	Lease	Verizon	City of Beloit
12/9/03	Affidavit of Correction of Restrictions	Beloit Economic Development	
11/12/03	Restrictions	Beloit Economic Development	
8/14/02	Agreement of Option to Purchase	Beloit	Community Development Authority of Beloit/ MLG Developments
8/14/02	Quit Claim Deed	Community Development Authority of Beloit	Beloit Economic Development
8/14/02	Quit Claim Deed	Beloit	Community Development Authority of Beloit
8/14/02	Warranty Deed	Joan Schmidt, Patricia Dalvit, and Jacqueline Jackson	Beloit
12/27/00	Lease	Beloit Economic Development	Beloit
12/27/00	Quit Claim Deed	Community Development Authority	Beloit Economic Development
12/27/00	Quit Claim Deed	Community Development Authority	Beloit
12/27/00	Agreement and Option to Purchase	Beloit Economic Development/ Community Development Authority	MLG Investments 2000, LLC
12/27/00	Warranty Deed	Elizabeth and Lester Wallace	Beloit
10/16/00	Annexation	Beloit	Dougan Farm
10/16/00	Annexation	Beloit	Elizabeth and Lester Wallace
6/18/98	Representative Deed	Ronald Dougan Estate	Joan Schmidt, Patricia Dalvit, and Jacqueline Jackson
11/30/89	Grant of Easement	Lester Wallace	Rock County Electric Co-op
11/7/88	Grant of Easement	Lester Wallace	Wisconsin P & L
10/28/88	Termination of Joint Tenancy	Vera Dougan, deceased	Ronald Dougan
7/10/86	Quit Claim Deed	Ronald and Vera Dougan	Ronald and Vera Dougan
3/27/81	Warranty Deed	Stanley Wallace	Elizabeth and Lester Wallace
4/6/81	Warranty Deed	Harry Wallace, by Trustee and Mabel Wallace	Elizabeth and Lester Wallace
3/26/81	Warranty Deed	Ruth Wallace Doty	Elizabeth and Lester Wallace
4/9/81	Warranty Deed	George Keeney	Elizabeth and Lester Wallace
3/3/66	Land Contract	Hattie Blodgett	Elizabeth and Lester Wallace
12/7/64	Probate	Selvey Blodgett Estate	Hattie Blodgett
8/20/58	Award of Damages	State Highway Department of Wisconsin	Selvey K. Blodgett
11/3/36	Grant of Easement	Ronald Dougan	Rock County Electric Co-op
11/3/36	Grant of Easement	Selvey K. Blodgett	Rock County Electric Co-op
5/9/36	Warranty Deed	Katie and Sylvester Sneid	Ronald Dougan
3/1/19	Warranty Deed	T.D. Woolsey	Selvey K. Blodgett

TABLE 9. TITLE INFORMATION

4.4.5 City Directory Information

City directories typically list properties by occupant/owner, address and phone number. Valuable information may be obtained from a city directory concerning past uses of a property. The subject property has been assigned new street

addresses; therefore, the listings were not found in past city directories. Also, only box numbers were listed on Colley Road in the past city directories so no address listings were found.

4.4.6 Building Department Records

Free Flow contacted the City of Beloit Community Development Office concerning the subject property. The Building Department did not respond by the date of this report. If any information is identified that would affect the outcome of this report, it will be forwarded.

4.4.7 Zoning/Land Use Records

Free Flow contacted the City of Beloit Engineering Office to obtain current zoning on the subject property. The parcels on the subject property are zoned M2 – General Manufacturing District. No other information was provided concerning the subject property.

4.4.8 Fire Department Records

Free Flow contacted the City of Beloit Fire Department concerning the subject property. The Fire Department did not respond by the date of this report. If any information becomes available that would affect the outcome of this report, it will be forwarded.

4.4.9 Health Department Records

Free Flow contacted the Rock County Health Department concerning any records for the subject property. The Health Department did not have any information regarding the subject property.

4.5 HISTORICAL USE INFORMATION ON ADJOINING PROPERTIES

Free Flow reviewed historic aerial photographs of the subject property and adjoining properties. The neighboring properties consist of commercial/light industrial properties, agricultural properties and residential properties.

5.0 SITE RECONNAISSANCE

5.1 METHODOLOGY AND LIMITING CONDITIONS

The site reconnaissance included an inspection of the facility on April 18, 2012 by Angela P. Jevremovic of Free Flow. This inspection included the inspection of all site boundaries. This environmental assessment has been conducted and prepared in accordance with customary methods and practices in the field of environmental science and engineering. Free Flow used professional judgment in presenting information and formulating recommendations. Nevertheless, environmental assessments are inherently limited in the sense that information obtained is based on limited research and site investigation.

5.2 GENERAL SITE SETTING

5.2.1 Current Property Use

The subject property is currently being used as farmland.

5.2.2 Past Property Use

Past property uses are detailed in Section 4.4.

5.2.3 Current Uses of Adjoining Properties

Adjoining property uses are detailed in Section 2.5.

5.2.4 Past Uses of Adjoining Properties

Past adjoining property uses as identified visually and through historic research and interviews include commercial/light industrial properties, agricultural properties and residential properties. These property uses are not likely to impact the subject property.

5.2.5 Current or Past Uses in the Surrounding Area

Free Flow observed the surrounding area for potential impacts to the subject property. No potential impacts were observed.

5.2.6 Geologic, Hydrogeologic, Hydrologic, and Topographic conditions

For the purposes of this report, Free Flow reviewed the U.S.D.A. Soil Survey of Rock County (Soil Survey) for additional information concerning geology of the subject property. Information obtained from the Soil Survey is discussed in Section 4.3.2.

General topography of the subject property is rolling.

5.2.7 General Description of Structures

No structures were observed on the subject property.

5.2.8 Potable Water Supply

Currently, access to public potable water is available for the subject property from the City of Beloit. Lines would need to be constructed from Gateway Blvd.

5.2.9 Sewage Disposal System

Currently, access to a public sewage system is available for the subject property from the City of Beloit. Lines would need to be constructed from Gateway Blvd.

5.3 INTERIOR/EXTERIOR OBSERVATIONS

5.3.1 Hazardous Substances in Connection with Identified Uses

Hazardous wastes and materials refer to a wide variety of substances that have the potential to endanger human health or the environment if they are not properly handled. Improper management of these substances can lead to contamination of surface water, soil, or groundwater. No hazardous substances were observed on the subject property.

5.3.2 Storage Tanks

No evidence of USTs or ASTs was noted on the subject property.

5.3.3 Odors

No strong, pungent or noxious odors were noted during Free Flow's site inspection.

5.3.4 Pools of Liquid

No standing surface water was noted on the property during Free Flow's site inspection.

5.3.5 Drums

For the purposes of this report, drums refer to hazardous substance or petroleum product containers from 5 gallons in size to 55 gallons in size. No drums of hazardous substances or petroleum products were noted on the subject property.

5.3.6 Hazardous Substance and Petroleum Products Containers

No hazardous substances or petroleum product containers were observed on the subject property.

5.3.7 Unidentified Substance Containers

No unidentified substance containers were observed on the subject property.

5.3.8 Polychlorinated Biphenyls (PCBs)

The Toxic Substance Control Act (TSCA), passed in 1976, regulates chemicals that may cause adverse health effects or may negatively impact the environment. PCBs, a suspected carcinogen, are regulated under this law. PCB containing oil was manufactured in the United States between 1929 and 1976. Because of their stability and high heat resistance, PCBs were used as nonflammable cooling oils in electrical transformers, hydraulic equipment, capacitors, and other electrical equipment. Two pad mounted transformers were observed on the southwest corner of the subject property. No transformers or other PCB containing equipment prior to 1976 was observed on the subject property.

5.4 INTERIOR OBSERVATIONS

5.4.1 Heating/Cooling Not Applicable.

5.4.2 Stains or Corrosion

Not Applicable.

5.4.3 Drains and Sumps

Not Applicable.

5.5 EXTERIOR OBSERVATIONS

5.5.1 Pits, Ponds, or Lagoons

No pits, ponds or lagoons were noted on the subject property.

5.5.2 Stained Soil or Pavement

No stained soil or pavement was noted on the subject property.

5.5.3 Stressed Vegetation

No areas of stressed vegetation (from something other than insufficient water) were noted on the subject property.

5.5.4 Solid Waste

At the time of Free Flow's inspection, no solid waste was being generated from the subject property. One pile of refuse including tires was noted on the subject property.

5.5.5 Waste Water

No wastewater is discharged from the subject property.

5.5.6 Wells

No wells were noted on the subject property during the site inspection.

5.5.7 Septic Systems

No septic system was noted on the subject property during the site inspection.

6.0 INTERVIEWS WITH OWNERS AND OCCUPANTS

6.1 INTERVIEW WITH OWNER

Free Flow contacted Andrew Janke, a representative of the owner, about the subject property. Mr. Janke was not aware of any environmental issues that would affect the subject property.

6.2 INTERVIEW WITH KEY SITE MANAGER

Not Applicable.

6.3 INTERVIEW WITH OCCUPANTS

Not Applicable

6.4 INTERVIEWS WITH LOCAL GOVERNMENT OFFICIALS

6.4.1 Local Fire Department

Free Flow requested information concerning the subject property from the City of Beloit Fire Department. The information provided by the Fire Department can be found in Section 4.4.8.

6.4.2 Local Health Department

Free Flow requested information concerning the subject property from the Rock County Health Department. The information provided by the Health Department can be found in Section 4.4.9.

6.4.3 Local Environmental Agency

Free Flow requested information concerning the subject property from the Wisconsin Department of Natural Resources. The information provided by the WDNR can be found in Section 4.2.1.

6.5 INTERVIEWS WITH OTHERS

Free Flow did not interview any additional people concerning the subject property.

7.0 SUMMARY OF FINDINGS

- The subject property is currently owned by Beloit Economic Development Corp. The subject property is currently being used as agricultural.
- All historical information reviewed by Free Flow indicates the property has been used as farmland since at least 1950. Prior to its use as farmland, it is most likely the property was vacant and undeveloped.
- The property consists of approximately 79 acres. The property is zoned M2 General Manufacturing District.
- No public water is provided to the site at this time. No sewer service is provided to the site at this time. However, both are available.
- The subject property is not listed on NPL, CERCLIS, NFRAP, CORRACTS, RCRA TSDs, RCRA generators, ERNS, SWL, LUSTs, USTs, NLR, State Other and State Spill sites in the FirstSearch database.
- The subject property is listed as an UST/AST and LUST site on the COMM and BRRTS databases.
- 2 UST, no RCRA generator, and no ERNS sites are located within one-quarter mile of the subject property.
- No LUST, no RCRA TSD, no NLR, 1 State Spill, 1 State Other and no SWL sites are located within one-half mile of the subject property.
- No NPL, no CERCLIS, no CERCLIS-NFRAP, and no CORRACTS sites are located within one mile of the subject property.
- The nearest waterway to the subject property is an unnamed tributary located north of the subject property.

8.0 OPINION

Recognized Environmental Conditions are defined by ASTM as follows:

The presence or likely presence of any hazardous substances or petroleum products under conditions that indicate an existing release, a past release, or a material threat of a release of any hazardous substances or petroleum products into structures on the property or into the ground, groundwater, or surface water of the property. The term includes hazardous substances or petroleum products even under conditions in compliance with laws. The term is not intended to include de minimis conditions that generally do not present a material risk of harm to public health or the environment and that generally would not be the subject of an enforcement action if brought to the attention of appropriate government agencies. Historic recognized environmental conditions are defined by ASTM as follows: an environmental condition which in the past would have been considered a recognized environmental condition currently. A past release of any hazardous substance or petroleum product that occurred in connection with the property and has been remediated, with such remediation accepted by the responsible regulatory agency (as evidenced by the issuance of a no further action letter or equivalent) would be considered a historical recognized environmental condition.

The following recognized environmental conditions, historic recognized environmental conditions, and de minimis conditions were noted on the property:

Recognized Environmental Conditions: None

Historic Recognized Environmental Conditions:

• The subject property is listed as an UST/AST and LUST site.

When reviewing the BRRTS and COMM databases, the subject property was listed as a Leaking Underground Storage Tank (LUST) and an Underground Storage Tank (UST) site. This was also verified in the FirstSearch report. The site had one 1,000 gallon fuel oil underground storage tank which was removed on June 18, 2004. During the removal, the tank was found to have leaked and became a LUST site. Clean up was performed at the site and according to the BRRTS database, the LUST incident was considered closed as of 1/31/05 under NR708.09. The address listed for the UST and LUST site is 3949 Colley Road. The subject property and surrounding area was re-parceled in the mid 2000's. Formerly, the address of 3949 Colley Road was on a portion of the subject property. Looking at an aerial map, it appears that the driveway to the former residence at 3949 Colley Road is on the property while the actual home and yard (the most likely location of the tank) were located north of the subject property. Based on the COMM and DNR documentation as well as an aerial map, it appears that this issue has not impacted the soil and/or groundwater on the subject property.

De Minimis Conditions: None

9.0 CONCLUSIONS

We have performed a Phase I Environmental Site Assessment in conformance with the scope and limitations of ASTM Practice E1527 of AGRICULTURAL PROPERTY, AREA 2 OF THE GATEWAY BUSINESS PARK, BELOIT, WISCONSIN 53511. Any exceptions to, or deletions from, this practice are described in Section 10 of this report. No recognized environmental conditions were noted with respect to the property.

10.0 DEVIATIONS

Free Flow did not deviate from ASTM Practice E1527 in preparation of this report.

11.0 ENVIRONMENTAL PROFESSIONAL STATEMENTS

We declare that, to the best of our professional knowledge and belief, we meet the definition of Environmental Professional as defined in Section 312.10 of 40 CFR 312.

We have the specific qualifications based on education, training, and experience to assess a property of the nature, history, and setting of the subject property. We have developed and performed the all appropriate inquiries in conformance with the standards and practices set forth in 40 CFR Part 312.

12.0 ADDITIONAL SERVICES

No additional services were performed under this contract.

13.0 REFERENCES

1. Persons Interviewed or Contacted:

NAME/TITLE	AGENCY	TELEPHONE NUMBER	DATE CONTACTED
Andrew Janke	City of Beloit	FAX (608) 364-6756	4/6/12
Tim Banwell	Rock County Health Department	(608) 757-5441 Email: <u>banwell@co.rock.wi.us</u>	4/6/12
Gary Schenck	City of Beloit Fire Department	(608) 364-2900 Email: schenckg@ci.beloit.wi.us	4/6/12
Gail	City of Beloit Community Development	FAX (608) 364-6609	4/6/12
Harry Mathos	City of Beloit Public Works	(608) 364-2888 Email: <u>mathosh@ci.beloit.wi.us</u>	4/6/12
NA	City of Beloit	www.cityofbeloitwi.mygisonline.com	4/6/12
Eric Scott	Dept. of Commerce Region Chief for Rock County area	(608) 266-8516	5/10/11

- 2. Deed Search Report Ginocchio Enterprises, Inc., Fox Lake, IL, May 7, 2007
- 3. Report on the Subject Property FirstSearch Technology Corporation, April 6, 2012
- 4. Polk City Directories various years City of Beloit Library, Beloit, WI, April 18, 2012
- 5. Aerial photographs various years City of Beloit Engineering Department, Beloit, WI, April 6, 2012
- 6. Current Plat Map City of Beloit Engineering Department, Beloit, WI, April 6, 2012

- 7. Underground Storage Tank Database Department of Commerce for Wisconsin, <u>www.dsps.wi.gov</u>, April 6, 2012
- 8. BRRTS on the Web Wisconsin Department of Natural Resources website for soil or groundwater contamination, April 6, 2012
- 9. Site Location Map <u>www.RandMcNally.com</u> via internet, April 6, 2012
- 10. USDA Soil Conservation Service Soil Survey of Rock County, 1978
- 11. United States Geological Survey Quad: Shopiere, Wisconsin, via internet at <u>http://topomaps.usgs.gov</u>, April 6, 2012
- 12. ASTM Standards on Environmental Site Assessments, E1527-05 and E1528-06
- 13. Environmental Assessment Association (EAA) Basic Guides for Environmental Inspection, 1992
- 14. Specialty Technical Publishing (STP) Site Auditing: Environmental Assessment of Property, 1991 and updates