Phase I Environmental Assessment Eagle Ridge Business Park Property Prescott, WI

July 2012

Prepared for (Users):

City of Prescott 800 Borner Street Prescott, WI 54021

Prepared by:

Cedar Corporation 604 Wilson Avenue Menomonie, WI 54751

CC #P1338-0128-302-01

# TABLE OF CONTENTS

I.	EXECUTIVE SUMMARY 1				
II.	INTRODUCTION	1			
	B.       Special Terms and Conditions       2         C.       Limitations and Exceptions of Assessment       2         D.       Methodology       2         1.       Records Review       2         2.       Interviews       2         3.       Site Reconnaissance       2	1 2 2 3 4 5			
III.	SITE DESCRIPTION	5			
	<ul> <li>B. Site and Vicinity Characteristics</li></ul>	5 7 7 8 8			
IV.	RECORDS REVIEW	9			
V.	B. Overview of Local Geology and Hydrogeology	9 10 10			
	<ul> <li>A. Site Specific Characteristics</li> <li>B. Hazardous Substances</li> <li>C. Unidentified Substance Containers</li> <li>D. Indications of Solid Waste Disposals</li> <li>E. Recognized Environmental Conditions</li> </ul>	10 12 12 12 12 12			
VI.	NON-SCOPE CONSIDERATIONS	13			
VII.	CONCLUSIONS	13			
VIII.	SIGNATURES AND QUALIFICATIONS OF PROFESSIONALS	14			
IX.	REFERENCES 1				

# APPENDICES

Appendix A - Environmental Records Search Data Appendix B - Sanborn® Map Report Appendix C - Aerial Photographs

## I. <u>EXECUTIVE SUMMARY</u>

Cedar Corporation has performed a Phase 1 Environmental Site Assessment in conformance with the scope and limitations of ASTM Practice E1527-05 of the Eagle Ridge Business Park property located in Prescott, WI, the property. Any exceptions to, or deletions from this practice are described in Sections II.C. of this report.

# This assessment has revealed no evidence of recognized environmental conditions in connection with the property.

The results of this study are based upon the professional interpretation of information available to Cedar Corporation during the time and budget constraints of this assessment. Cedar Corporation has considered that the information provided by the cited references is complete and correct. Cedar Corporation does not warrant that this report represents an exhaustive study of all possible environmental concerns at the Property. The items investigated as part of this study represent the most likely sources of environmental concern, and are consequently believed to address your needs at this time.

### II. <u>INTRODUCTION</u>

CLIENT

SITE

City of Prescott Attn: Jayne Brand 800 Borner Street Prescott, WI 54021 Eagle Ridge Business Park Property USH 10/STH 29 Prescott, WI 54021

Date: August 1, 2012 Author: Matthew A. Taylor, P.G. Title: Hydrogeologist

A. Purpose and Scope

This assessment was designed to provide information concerning potential environmental liability associated with past or present land use practices at the Property and surrounding properties and is meant to constitute all appropriate inquiry into the previous ownership and use of the Property, consistent with good commercial and customary practices to identify recognized environmental conditions. The scope of work for this assessment includes a review of those maps, photographs, and other records pertinent to this and surrounding properties. In addition, a review of those federal, state, tribal and local government records for a documented release of hazardous substances or petroleum products and those activities which may contribute a release of hazardous substances or petroleum products is included. These records include, but are not limited to: landfill reports, underground storage tank reports, hazardous waste handler and generator records, spills report, as well as the federal registries for hazardous spills and usage of hazardous materials.

B. Special Terms and Conditions

This Phase I Environmental Assessment conforms to standards described by the American Society for Testing and Materials (ASTM), specifically to the ASTM *Standard Practice for Environmental Site Assessments: Phase I Environmental Site Assessment Process E 1527-05.* 

Cedar Corporation has completed, or observed the completion of, the services provided during this Phase I Environmental Property Assessment. This work has been completed using that information which is both reasonably ascertainable and practically reviewable. In this sense, it is not exhaustive. As site conditions may change with time due to development and operational practices on this and adjoining properties, this report has a limited life. Cedar Corporation reserves the right to alter the opinions expressed herein should additional information pertaining to the environmental quality of this site become available. No warranty, expressed or implied, is made.

C. Limitations and Exceptions of Assessment

This report does not contain any considerations beyond the scope of the ASTM E1527-05 standard unless discussed in Section VI. Any data gaps and their significance are documented and discussed in Section V.F.

D. Methodology

The environmental assessment conducted at the Property included the following:

- 1. Records Review
- 2. Interviews
- 3. Site Reconnaissance
- 4. Data Evaluation and Report Preparation

Methods utilized to perform each of these tasks are described below.

1. Records Review

The Property was reviewed to familiarize and orient important site and local features to available maps, photos, and other information. Local physiography, geology, and hydrology were evaluated by reviewing publications and topographic maps available from the United States Department of Agriculture (USDA), the United States Geological Survey (USGS), and the Wisconsin Geological Survey. Practically reviewable aerial photographs were analyzed to help determine historical land use.

Standard environmental records as described below, were reviewed by a contract environmental records data base company. For this report, EDR (Environmental Data Resources, Inc.) provided this information, EDR provides a database search of Federal and State records which are not practically reviewable unless they can be obtained from a source agency such as EDR. Appendix A contains the complete EDR report.

The following reasonably ascertainable and practically reviewable records were reviewed for the listed approximate minimum search distances:

Standard Environmental Record Sources	<u>Approximate</u> <u>Minimum Search</u> <u>Distance</u>
Federal NPL site list	1.0 mile
Federal Delisted NPL site list	0.5 mile
Federal CERCLIS sites	0.5 mile
Federal CERCLIS NFRAP site list	0.5 mile
Federal RCRA CORRACTS facilities	
list	1.0 mile
Fedeal RCRA non-CORRACTS TSD	
facilities list	0.5 mile
Federal RCRA generators list	Property and
	adjoining properties
Federal ERNS list	Property only
State and tribal lists of hazardous waste	
sites identified for investigation or	
remediation:	
State and tribal-equivalent NPL	1.0 mile
State and tribal-equivalent CERCLIS	5 0.5 mile

State and tribal landfill and/or solid waste	
disposal site lists	0.5 mile
State and tribal leaking UST lists	0.5 mile
State and tribal registered UST lists	Property and
	adjoining properties
State and tribal institutional control/	
engineering control registries	Property only
State and tribal voluntary clean-up sites	0.5 mile
State and tribal Brownfield sites	0.5 mile

Sanborn Fire Insurance Map files were also reviewed and evaluated for the location of environmental concerns near the Property (if available).

Building inspection and zoning records were reviewed to identify current and past land use of the Property and adjacent properties. Tax Department and Public Records were consulted to help evaluate and determine past land use and property ownership.

2. Interviews

Personal interviews were conducted with owners, occupants, people familiar with the Property, and with local government officials to collect historical land use, hazardous substance or petroleum product use, and property characteristics relevant to the Property and surrounding area. Significant documents were requested from the key site manager. These documents included: prior environmental assessment reports, audit reports, environmental permits, UST or AST registrations, material safety data sheets, community right-to-know plans, safety plans, spill prevention control or countermeasure plans, hydrogeological reports, notices of past or current environmental law violations, hazardous waste generator reports, and geotechnical studies. The Property owner was also interviewed regarding any proceedings involving the Property including: pending, threatened, or past litigation; administrative proceedings; or any known notices from governmental entities regarding possible violations of environmental laws; or potential liability relevant to hazardous substances, or petroleum products in, on, or from the Property.

3. Site Reconnaissance

The Property was inspected by Cedar Corporation personnel. Geologic, hydrologic and topographic conditions were observed and recorded. Inspection of the Property included interior and exterior of any accessible buildings. From these observations, a general description of the Property and adjacent properties was compiled. Public or private thoroughfares, potable water supply, sewage disposal system, heating/cooling systems, drains or sumps, storage tanks, odors, pools of liquid, drums, unidentified substance containers, unusual electrical and hydraulic equipment, hazardous substances and petroleum products, pits, ponds, lagoons, and solid waste disposal areas observed, were noted and recorded. Areas which exhibited characteristics such as surface staining, stressed vegetation, or which were found to be littered with debris were evaluated and recorded. Obvious nearby off-site potential sources of hazardous substances or petroleum products were also noted.

4. Data Evaluation and Report Preparation

Data collected during all portions of the assessment were evaluated, collated and assembled into this report. This report was completed by or under the supervision of an environmental professional meeting/exceeding the definition of an environmental professional as defined in 40 CFR.10 § 312.10 (Standards and Practices for All Appropriate Inquiries; Final Rule).

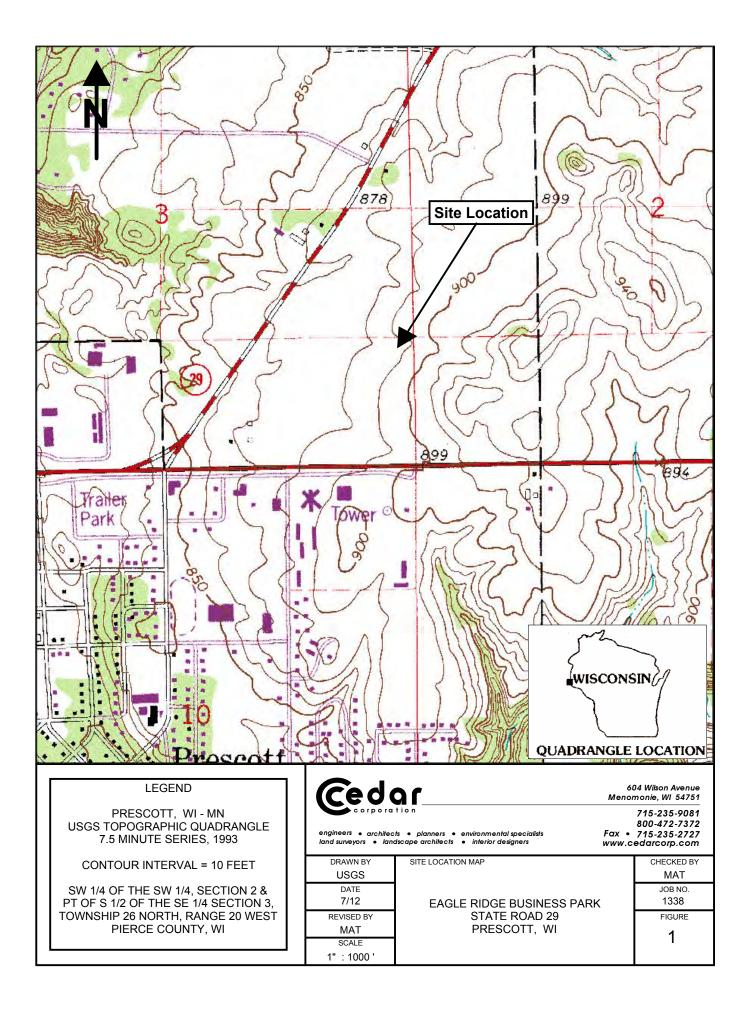
## III. <u>SITE DESCRIPTION</u>

### A. Location and Legal Description

Property location: The property is located in the City of Prescott in an area made up of agricultural, commercial and industrial development. The property is located in the SW 1/4 of the SW 1/4 of Section 2, the SE 1/4 of the SE 1/4 and part of the SW 1/4 of the SE 1/4 of Section, Township 26 North, Range 20 W, City of Prescott, County, WI (Figure 1).

Legal description:

The Southwest <sup>1</sup>/<sub>4</sub> of the Southwest <sup>1</sup>/<sub>4</sub>, Section 2, Township 26 North, Range 20 West; the Southeast <sup>1</sup>/<sub>4</sub> of the Southeast <sup>1</sup>/<sub>4</sub> lying North of the northerly right-ofway of USH 10; and all that part of the Southwest <sup>1</sup>/<sub>4</sub> of the Southeast <sup>1</sup>/<sub>4</sub> lying easterly of the easterly right-of-way of Hwy. 29, lying northerly of the north right-of-way of USH 10 and easterly of following reference line: commencing at the Northeast corner of the Southeast-Southeast, Section 3, thence West along north line of South <sup>1</sup>/<sub>2</sub> of the Southeast <sup>1</sup>/<sub>4</sub> S89°55'10" east, 1579.32' to the point of beginning.



B. Site and Vicinity Characteristics

Site:

Undeveloped/ <u>X</u> . Agricultural	Define: The property is currently undeveloped or leased as agricultural cropland.
Additional Comments:	None
Vicinity:	
Agricultural <u>X</u> .	<b>Define:</b> Property use to the north, east, and part of the south is agricultural.
Commercial <u>X</u> .	<b>Define:</b> Property use to the west and south is commercial.
Industrial <u>X</u> .	Define: Property use to the south is industrial.

C. Description of Structures, Roads, or Other Improvements on the Property

Buildings/Structures	
Building(s):	None
Date Construction:	NA
Road Access:	State Road 29
Utilities:	electric, natural gas, telephone, and municipal water and sanitary sewer
Pavement:	asphalt and concrete
Information Reporte	d by User Regarding Environmental Liens, Specialized

D. Information Reported by User Regarding Environmental Liens, Specialized Knowledge or Experience

Describe information from user pertinent to this Property.

Any environmental liens? none

Any Activity or Use Limitations: none

Any information or specialized knowledge? **none** 

If so, describe: N/A

F.

E. Current and Past Use of the Property

Current	Dates	
Undeveloped/ Agricultural	2007-current	Define: The property use has been undeveloped or leased for agricultural cropland.
<u>Past</u>	Dates	
Agricultural	<u>≤</u> 1939-2007	Define: The property use was agricultural (cropland).
Comments: None		
Current and Past Us	e of Adjoining I	Properties
<u>Current</u>	Describe	
North	Agricultural	
East	Agricultural	
South		(Auto Works, Wick Bld., Ptaceks IGA, Chev.), Industrial (Bergquist), Institutional
		rsing and Rehabilitation)
West	(Prescott Nu Commercial	
West <u>Past</u>	(Prescott Nu Commercial	rsing and Rehabilitation) (Prescott Chiropractic, Health Thru
	(Prescott Nu Commercial	rsing and Rehabilitation) (Prescott Chiropractic, Health Thru
Past	(Prescott Nu Commercial Motion, Wes	rsing and Rehabilitation) (Prescott Chiropractic, Health Thru tconsin Credit Union)
<u>Past</u> North	(Prescott Nu Commercial Motion, Wes Agricultural Agricultural	rsing and Rehabilitation) (Prescott Chiropractic, Health Thru tconsin Credit Union)

## IV. <u>RECORDS REVIEW</u>

### A. Environmental Records Review

A search of available Federal and State environmental records was conducted by Environmental Data Resources, Inc. (EDR). The search met the specific requirements of ASTM Standard Practice for Environmental Site Assessments E1527-05. The following discussion of the results of the database search is limited to sites with locations that were positively identified by EDR. A list of orphan sites that have insufficient address information such that they can only be identified as within zip code, city or county of a target property was also provided by EDR. Where possible, orphan sites were identified and pertinent information included in this report. The EDR report is included as Attachment A.

Federal	NPL 1.0 mi	Delisted NPL 0.5 mi	CERCLIS NFRAP Prop/Adjn	RCRA CORRACTS 1.0 mi	RCRA TSD 0.5 mi	RCRA Generators Prop/Adjn	ERNS Prop
Number of Sites	0	0	0	0	0	2	0
Target Property	0	0	0	0	0	0	0
Upgradient	0	0	0	0	0	0	NA
Downgradient	0	0	0	0	0	0	NA
Sidegradient	0	0	0	0	0	2	NA

State and Tribal	NPL Equiv. 1.0 mi	CERCLIS Equiv. 0.5 mi	Landfill/ Solid Waste Disposal 0.5 mi	LUST/ ERP 0.5 mi	AST/UST Property and Adjoining	Institutional Control / Engineering Controls Property	Voluntary Clean-up Sites 0.5 mi.	Brownfield 0.5 mi.
Number of Sites	0	0	0	2	2	0	0	0
Target Property	0	0	0	0	0	0	0	0
Upgradient	0	0	0	0	0	NA	0	0
Downgradient*	0	0	0	1	0	NA	0	0
Sidegradient	0	0	0	1	2	NA	0	0

\* Includes sites across a groundwater divide.

Due to poor address or mapping information, several sites included in the EDR Report were mapped incorrectly or were unable to be mapped ("orphan site"). Where possible, these sites were verified and the corrected information is reflected in this report. Of the listed sites, those with known releases to the environment (former Tom Thumb Store, Prescott School Dist. Bus Garage), both have received case closure from the State with no known or suspected impact to the property.

None of the listed sites have known impacts to the Property.

B. Overview of Local Geology and Hydrogeology

### Data Source

Surface Soil:	Dakota loam, Kasson silt loam,	NRCS – WSS
	Lamont fine sandy loam, Lilah-	
	Wykoff complex, Rockton silt	
	Loam, Vlasaty silt loam, Wykoff	
	loam	

Subsoil: silt

Uppermost Bedrock Unit: dolomite of the Prairie du Chien Group (Brown, 1998)

Depth to Bedrock: estimated 10-25 feet (Brown, 1991)

Ground water: Depth to regional ground water is estimated to be 150 ft. (Lippelt, 1990)

Drainage/Ditches (direction): Not controlled

Discharges to: Runs off or infiltrates

Lakes/Streams (direction): The property is approximately 3,300 feet east of the St. Croix River.

## V. INFORMATION FROM SITE RECONNAISSANCE AND INTERVIEWS

A. Site Specific Characteristics

Date inspected: July 27, 2012

Weather:Temperature: 75°FSkWind:0-5 mphProvide

Sky: **pt. cloudy** Precipitation: **none** 

Limitations: None

Sanborn <sup>®</sup> Maps:	Sanborn® maps were not produced to cover the subject/adjoining properties (see Appendix B for documentation).				
Aerial Photographs:	Aerial photos were reviewed for the years 1939, 1949, 1984, 1994, 2001, and 2010 (copies of photos included as Appendix C).				
Topography: In ge	neral, the property naturally slopes to the west.				
Vegetation: Gras	sy; crops (corn)				
Number of Building	s Inspected: none				
<u>Buildings</u>	Storage/Use				
None	NA				
Environmental Conc	litions				
Spills and Stains					
Soil: none observed	1				
Pavement: none ob	served				
Odors: none observ	<b>ved</b>				
Stressed Vegetation:	none observed				
Sumps: NA					
Drains: NA	Discharge: NA				
Ponds/Pits/Lagoons	(waste treatment/disposal): NA				
Fires: none known					
Evidence of Solid W	Evidence of Solid Waste Disposal: none observed				
Electrical/Hydraulic Equipment (PCBs): none observed					
Evidence of Wastew	ater Disposal: NA				

Wells: none

Septic System: none

Public Utilities: The property is served by or has access to: electric, natural gas, telephone, and municipal water and sanitary sewer.

В.	Hazardous S	Substances	Yes	No	X
	Storage con	ditions in general	: NA		
	Excellent	Good_	Fa	air	Poor
	Other Comr	ments: NA			
C.	Unidentified	d Substance Conta	ainers: Yes	No	X
	Substance	Container Size	Construction	# of Containers	Storage Conditions
	NA	NA	NA	NA	NA
	Other Comr	ments: NA			
D.	Indications	of Solid Waste Di	sposal		
	Mounds: no	one observed			
	Depressions	: none observed			
	Method of s	solid waste dispos	al used at Propert	y: NA (property n	ot developed)
	Municipal		Contract	Other	
	Other Comr	ments: NA			
E.	Recognized	Environmental C	onditions		

No recognized environmental conditions were observed, found to be associated with, or found to be affecting the property during the course of this assessment.

## F. Data Gaps

The use of the property prior to 1939 could not be determined through the reasonably ascertainable and practically reviewable resources reviewed as part of this assessment. Based on the information available it is the Environmental Professional's opinion the data gap has no perceived potential to affect the environmental quality of the property.

# VI. <u>NON-SCOPE CONSIDERATIONS</u>

No considerations beyond the scope of ASTM E1527-05 were addressed during completion of this assessment.

# VII. <u>CONCLUSIONS</u>

We have performed a Phase I Environmental Site Assessment in conformance with the scope and limitations of ASTM Practice E1527-05 of the Eagle Ridge Business Park property in Prescott, WI, the Property. Any exceptions to, or deletions from, this practice are described in Section IIC of this report. This assessment has revealed no evidence of recognized environmental conditions in connection with the property.

I declare that, to the best of my professional knowledge and belief I meet the definition of Environmental Professional as defined in §312.10 of 40 CFR 312 and I have the specific qualifications based on education, training, and experience to assess a property of the nature, history, and setting of the subject property. I have developed and performed all appropriate inquiries in conformance with the standards and practices set forth in 40 CFR Part 312.

The results of this study are based upon the professional interpretation of information available to Cedar Corporation during the time and budget constraints of this assessment. Cedar Corporation has considered that the information provided by the cited references is complete and correct. Cedar Corporation does not warrant that this report represents an exhaustive study of all possible environmental concerns at the Property. The items investigated as part of this study represent the most likely sources of environmental concern, and are consequently believed to address your needs at this time.

# Matthew A. Taylor, P.G. Hydrogeologist

An environmental consultant since 1993, his areas of expertise include:

- Phase I and II Environmental Site Assessments. .
- Transaction Screen Process Environmental Site Assessments.
- Petroleum and agricultural chemical, soil and groundwater investigations, remedial • actions, reporting, and case closures.
- Project management and monitoring of underground storage tank closures and environmental assessments.
- Project management and supervision of remediation at petroleum and farm chemical contaminated sites.
- Geotechnical evaluations of existing subsurface conditions. •
- NR 708 Non-emergency immediate action cleanups. •
- Lead Risk Assessments and Lead Hazard Screens. .
- Asbestos Inspections for Demolition and Renovation Projects.

#### **Professional Registration**

State of Wisconsin, Professional Geologist, No. 1156 (1999)

#### Education

University of Wisconsin-Eau Claire, Bachelor of Science, Geology (1992)

#### **Professional Certifications**

Certified Site Assessor (WI Reg. #41812) Certified Asbestos Inspector (WI Reg. #AII-100624) Certified Lead Hazard Investigation (WI Reg. #LHI-100624) 40-hour OSHA Health & Safety Training for Hazardous Materials Handling

#### **Employment History**

1993 - present Cedar Corporation

Matthew A. Taylor, PG

# IX. <u>REFERENCES</u>

- 1) United Stated Geological Survey, Prescott, WI-MN 7.5 Minute Series Topographic, 1993.
- 2) Soil, NRCS Web Soil Survey.
- 3) Bedrock Geology of WI West-Central Sheet, WGNHS, Brown, 1988.
- 4) Depth to Bedrock, Map of Pierce Co., WI WGNHS, Brown, 1991.
- 5) Generalized Water Table Elevation Map of Pierce Co., WI, WGNHS, Lippelt, 1990.
- 6) Federal/State/Tribal Environmental Databases, EDR Radius Map Report, July 25, 2012.
- 7) 1939 Aerial Photograph, USDA.
- 8) 1949 Aerial Photograph, USGS.
- 9) 1984, 1994, and 2001 Aerial Photographs, WDOT.
- 10) 2010 Aerial Photograph, WROC.
- 11) 2010 Aerial Photograph, NAIP.

# APPENDIX A

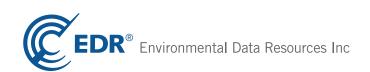
Environmental Records Search Data

# Eagle Ridge Business Park

US Hwy 10/STH 29 Prescott, WI 54021

Inquiry Number: 3374549.1s July 25, 2012

# The EDR Radius Map<sup>™</sup> Report



440 Wheelers Farms Road Milford, CT 06461 Toll Free: 800.352.0050 www.edrnet.com

# TABLE OF CONTENTS

### SECTION

### PAGE

Executive Summary	ES1
Overview Map	2
Detail Map	3
Map Findings Summary	4
Map Findings	8
Orphan Summary	63
Government Records Searched/Data Currency Tracking	GR-1

### **GEOCHECK ADDENDUM**

**GeoCheck - Not Requested** 

*Thank you for your business.* Please contact EDR at 1-800-352-0050 with any questions or comments.

#### **Disclaimer - Copyright and Trademark Notice**

This Report contains certain information obtained from a variety of public and other sources reasonably available to Environmental Data Resources, Inc. It cannot be concluded from this Report that coverage information for the target and surrounding properties does not exist from other sources. NO WARRANTY EXPRESSED OR IMPLIED, IS MADE WHATSOEVER IN CONNECTION WITH THIS REPORT. ENVIRONMENTAL DATA RESOURCES, INC. SPECIFICALLY DISCLAIMS THE MAKING OF ANY SUCH WARRANTIES, INCLUDING WITHOUT LIMITATION, MERCHANTABILITY OR FITNESS FOR A PARTICULAR USE OR PURPOSE. ALL RISK IS ASSUMED BY THE USER. IN NO EVENT SHALL ENVIRONMENTAL DATA RESOURCES, INC. BE LIABLE TO ANYONE, WHETHER ARISING OUT OF ERRORS OR OMISSIONS, NEGLIGENCE, ACCIDENT OR ANY OTHER CAUSE, FOR ANY LOSS OF DAMAGE, INCLUDING, WITHOUT LIMITATION, SPECIAL, INCIDENTAL, CONSEQUENTIAL, OR EXEMPLARY DAMAGES. ANY LIABILITY ON THE PART OF ENVIRONMENTAL DATA RESOURCES, INC. IS STRICTLY LIMITED TO A REFUND OF THE AMOUNT PAID FOR THIS REPORT. Purchaser accepts this Report "AS IS". Any analyses, estimates, ratings, environmental risk levels or risk codes provided in this Report are provided for illustrative purposes only, and are not intended to provide, nor should they be interpreted as providing any facts regarding, or prediction or forecast of, any environmental risk for any property. Only a Phase I Environmental St Assessment performed by an environmental professional can provide information regarding the environmental risk for any property. Additionally, the information provided in this Report is not to be construed as legal advice.

Copyright 2012 by Environmental Data Resources, Inc. All rights reserved. Reproduction in any media or format, in whole or in part, of any report or map of Environmental Data Resources, Inc., or its affiliates, is prohibited without prior written permission.

EDR and its logos (including Sanborn and Sanborn Map) are trademarks of Environmental Data Resources, Inc. or its affiliates. All other trademarks used herein are the property of their respective owners.

A search of available environmental records was conducted by Environmental Data Resources, Inc (EDR). The report was designed to assist parties seeking to meet the search requirements of EPA's Standards and Practices for All Appropriate Inquiries (40 CFR Part 312), the ASTM Standard Practice for Environmental Site Assessments (E 1527-05) or custom requirements developed for the evaluation of environmental risk associated with a parcel of real estate.

#### TARGET PROPERTY INFORMATION

#### ADDRESS

US HWY 10/STH 29 PRESCOTT, WI 54021

#### COORDINATES

Latitude (North):	44.7630000 - 44° 45' 46.80"
Longitude (West):	92.7826000 - 92° 46' 57.36"
Universal Tranverse Mercator:	Zone 15
UTM X (Meters):	517205.4
UTM Y (Meters):	4956429.5
Elevation:	896 ft. above sea level

#### USGS TOPOGRAPHIC MAP ASSOCIATED WITH TARGET PROPERTY

Target Property Map:	44092-G7 PRESCOTT, WI MN
Most Recent Revision:	1993
South Map:	44092-F7 HASTINGS, MN WI
Most Recent Revision:	1993

#### **AERIAL PHOTOGRAPHY IN THIS REPORT**

Portions of Photo from:	2009, 2010
Source:	USDA

#### TARGET PROPERTY SEARCH RESULTS

The target property was not listed in any of the databases searched by EDR.

#### DATABASES WITH NO MAPPED SITES

No mapped sites were found in EDR's search of available ("reasonably ascertainable ") government records either on the target property or within the search radius around the target property for the following databases:

#### STANDARD ENVIRONMENTAL RECORDS

#### Federal NPL site list

NPL..... National Priority List

Proposed NPL\_\_\_\_\_ Proposed National Priority List Sites NPL LIENS\_\_\_\_\_ Federal Superfund Liens

#### Federal Delisted NPL site list

Delisted NPL\_\_\_\_\_ National Priority List Deletions

#### Federal CERCLIS list

#### Federal CERCLIS NFRAP site List

CERC-NFRAP...... CERCLIS No Further Remedial Action Planned

#### Federal RCRA CORRACTS facilities list

CORRACTS\_\_\_\_\_ Corrective Action Report

#### Federal RCRA non-CORRACTS TSD facilities list

RCRA-TSDF..... RCRA - Treatment, Storage and Disposal

#### Federal RCRA generators list

RCRA-SQG\_\_\_\_\_ RCRA - Small Quantity Generators

#### Federal institutional controls / engineering controls registries

US ENG CONTROLS....... Engineering Controls Sites List US INST CONTROL....... Sites with Institutional Controls

#### Federal ERNS list

ERNS\_\_\_\_\_ Emergency Response Notification System

#### State- and tribal - equivalent CERCLIS

WI SHWS	Hazard Ranking List
MN SHWS	Superfund Site Information Listing

#### State and tribal landfill and/or solid waste disposal site lists

WI SWF/LF	List of Licensed Landfills
MN SWF/LF	Permitted Solid Waste Disposal Facilities
WI WDS	Registry of Waste Disposal Sites

#### State and tribal leaking storage tank lists

MN LUST	Leak Sites
WI LAST	Leaking Aboveground Storage Tank Listing
MN LAST	. Leaking Aboveground Storage Tanks
INDIAN LUST	Leaking Underground Storage Tanks on Indian Land

#### State and tribal registered storage tank lists

MN UST..... Underground Storage Tank Database

MN AST	Aboveground Storage Tanks
	Underground Storage Tanks on Indian Land
	Underground Storage Tank Listing

### State and tribal institutional control / engineering control registries

WI CRS	Closed Remediation Sites
WI AUL	Deed Restriction at Closeout Sites

#### State and tribal voluntary cleanup sites

WI VCP	Voluntary Party Liability Exemption Sites
MN VIC	Voluntary Investigation and Cleanup Program
	Voluntary Cleanup Priority Listing

#### State and tribal Brownfields sites

WI BEAP	Brownfields Environmental Assessment Program
	Petroleum Brownfields Program Sites
	Brownfields Site Locations Listing

#### ADDITIONAL ENVIRONMENTAL RECORDS

#### Local Brownfield lists

US BROWNFIELDS..... A Listing of Brownfields Sites

#### Local Lists of Landfill / Solid Waste Disposal Sites

ODI	Open Dump Inventory
DEBRIS REGION 9	Torres Martinez Reservation Illegal Dump Site Locations
WI SWRCY	Recycling Center Listing
MN SWRCY	Recycling Facilities
INDIAN ODI	Report on the Status of Open Dumps on Indian Lands

#### Local Lists of Hazardous waste / Contaminated Sites

US CDL	Clandestine Drug Labs
WI ERP	Environmental Repair Program Database
WI CDL	Clandestine Drug Lab Listing
MN CDL	
US HIST CDL	National Clandestine Laboratory Register

#### Local Land Records

LIENS 2	CERCLA Lien Information
LUCIS	Land Use Control Information System
	_ Environmental Liens Listing
MN LIENS	5

#### **Records of Emergency Release Reports**

HMIRS	Hazardous Materials Information Reporting System
MN SPILLS	

WI AGSPILLS	Agricultural Spill Cases
MN AGSPILLS	Department of Agriculture Spills

#### Other Ascertainable Records

RCRA-NonGen	RCRA - Non Generators
DOT OPS	
	Department of Defense Sites
FUDS	Formerly Used Defense Sites
CONSENT	Superfund (CERCLA) Consent Decrees
ROD	Records of Decision
UMTRA	
MINES	
	Toxic Chemical Release Inventory System
	Toxic Substances Control Act
FTTS	_ FIFRA/ TSCA Tracking System - FIFRA (Federal Insecticide, Fungicide, & Rodenticide
	Act)/TSCA (Toxic Substances Control Act)
HIST FTTS	_ FIFRA/TSCA Tracking System Administrative Case Listing
SSTS	
	Integrated Compliance Information System
PADS	PCB Activity Database System
MLTS	Material Licensing Tracking System
RADINFO	Radiation Information Database
RAATS	RCRA Administrative Action Tracking System
	Bureau of Remediation & Redevelopment Tracking System
MN MANIFEST	Hazardous Waste Manifest Data
WI DRYCLEANERS	Five Star Recognition Program Sites
MN DRYCLEANERS	Registered Drycleaning Facilities
	Wisconsin Remedial Response Site Evaluation Report
WI AIRS	
MN AIRS	
MN TIER 2	
WI LEAD	Lead Inspection Data
INDIAN RESERV	
SCRD DRYCLEANERS	. State Coalition for Remediation of Drycleaners Listing
	Coal Ash Disposal Site Listing
	PCB Transformer Registration Database
COAL ASH EPA	Coal Combustion Residues Surface Impoundments List
US FIN ASSUR	Financial Assurance Information
EPA WATCH LIST	
PRP	Potentially Responsible Parties
	2020 Corrective Action Program List
	Sleam-Electric Plan Operation Data
MN COAL ASH	Coal Ash Disposal Site Listing
MN FINANCIAL ASSURANCI	E Financial Assurance Information Listing

### EDR PROPRIETARY RECORDS

### EDR Proprietary Records

Manufactured Gas Plants\_\_\_\_\_ EDR Proprietary Manufactured Gas Plants

# SURROUNDING SITES: SEARCH RESULTS

Surrounding sites were identified in the following databases.

Elevations have been determined from the USGS Digital Elevation Model and should be evaluated on a relative (not an absolute) basis. Relative elevation information between sites of close proximity should be field verified. Sites with an elevation equal to or higher than the target property have been differentiated below from sites with an elevation lower than the target property. Page numbers and map identification numbers refer to the EDR Radius Map report where detailed data on individual sites can be reviewed.

Sites listed in **bold italics** are in multiple databases.

Unmappable (orphan) sites are not considered in the foregoing analysis.

#### STANDARD ENVIRONMENTAL RECORDS

#### Federal RCRA generators list

RCRA-LQG: RCRAInfo is EPA's comprehensive information system, providing access to data supporting the Resource Conservation and Recovery Act (RCRA) of 1976 and the Hazardous and Solid Waste Amendments (HSWA) of 1984. The database includes selective information on sites which generate, transport, store, treat and/or dispose of hazardous waste as defined by the Resource Conservation and Recovery Act (RCRA). Large quantity generators (LQGs) generate over 1,000 kilograms (kg) of hazardous waste, or over 1 kg of acutely hazardous waste per month.

A review of the RCRA-LQG list, as provided by EDR, and dated 03/15/2012 has revealed that there is 1 RCRA-LQG site within approximately 0.25 miles of the target property.

Equal/Higher Elevation	Address	Direction / Distance	Map ID	Page
BERGQUIST CO	1600 ORRIN RD	S 0 - 1/8 (0.048 mi.)	5	23

RCRA-CESQG: RCRAInfo is EPA's comprehensive information system, providing access to data supporting the Resource Conservation and Recovery Act (RCRA) of 1976 and the Hazardous and Solid Waste Amendments (HSWA) of 1984. The database includes selective information on sites which generate, transport, store, treat and/or dispose of hazardous waste as defined by the Resource Conservation and Recovery Act (RCRA). Conditionally exempt small quantity generators (CESQGs) generate less than 100 kg of hazardous waste, or less than 1 kg of acutely hazardous waste per month.

A review of the RCRA-CESQG list, as provided by EDR, and dated 03/15/2012 has revealed that there is 1 RCRA-CESQG site within approximately 0.25 miles of the target property.

Lower Elevation	Address	Direction / Distance	Map ID	Page
CERNOHOUS CHEVROLET INC	1377 ORRIN RD	WSW 0 - 1/8 (0.031 mi.)	B3	9

#### State and tribal leaking storage tank lists

WI LUST: The Leaking Underground Storage Tank Incident Reports contain an inventory of reported leaking underground storage tank incidents. The data come from the Department of Natural Resource's LUST Database.

A review of the WI LUST list, as provided by EDR, and dated 03/21/2012 has revealed that there are 2 WI LUST sites within approximately 0.5 miles of the target property.

Lower Elevation	Address	Direction / Distance	Map ID	Page
TOM THUMB STORE #171 Facility Status: CLOSED	1003 CAMPBELL ST	WSW 1/8 - 1/4 (0.228 mi.)	C9	56

Lower Elevation	Address	Direction / Distance	Map ID	Page
PRESCOTT SCHOOL DIST - BUS GAR Facility Status: CLOSED	1240 ST CROIX ST	SW 1/4 - 1/2 (0.373 mi.)	11	60

#### State and tribal registered storage tank lists

WI UST: The Underground Storage Tank database contains registered USTs. USTs are regulated under Subtitle I of the Resource Conservation and Recovery Act (RCRA). The data come from the Department of Commerces' List: All Underground Storage Tanks Except for Fuel Oil.

A review of the WI UST list, as provided by EDR, and dated 04/27/2012 has revealed that there are 6 WI UST sites within approximately 0.25 miles of the target property.

Equal/Higher Elevation	Address	Direction / Distance	Map ID	Page
Not reported	RTE	SE 1/8 - 1/4 (0.158 mi.)	7	55
Lower Elevation	Address	Direction / Distance	Map ID	Page
Not reported	1505 ORRIN RD	SW 0 - 1/8 (0.030 mi.)	A2	8
Not reported	1377 ORRIN RD	WSW 0 - 1/8 (0.031 mi.)	B4	23
Not reported	1120 HWY 10	WSW 0 - 1/8 (0.081 mi.)	6	53
Not reported	1020 USH 10	WSW 1/8 - 1/4 (0.201 mi.)	8	56
Not reported	1003 CAMPBELL ST N	WSW 1/8 - 1/4 (0.228 mi.)	C10	58

WI AST: The Aboveground Storage Tank database contains registered ASTs. The data come from the Department of Industry, Labor & Human Resources' List: All Aboveground Storage Tanks Except for Fuel Oil.

A review of the WI AST list, as provided by EDR, and dated 04/27/2012 has revealed that there is 1 WI AST site within approximately 0.25 miles of the target property.

Lower Elevation	Address	Direction / Distance	Map ID	Page
Not reported	1505 ORRIN RD	SW 0 - 1/8 (0.030 mi.)	A1	8

#### ADDITIONAL ENVIRONMENTAL RECORDS

#### Other Ascertainable Records

WI MANIFEST: Hazardous waste manifest information.

A review of the WI MANIFEST list, as provided by EDR, and dated 12/31/2010 has revealed that there are 2 WI MANIFEST sites within approximately 0.25 miles of the target property.

Equal/Higher Elevation	Address	Direction / Distance	Map ID	Page
BERGQUIST CO	1600 ORRIN RD	S 0 - 1/8 (0.048 mi.)	5	23
Lower Elevation	Address	Direction / Distance	Map ID	Page
CERNOHOUS CHEVROLET INC	1377 ORRIN RD	WSW 0 - 1/8 (0.031 mi.)	B3	9

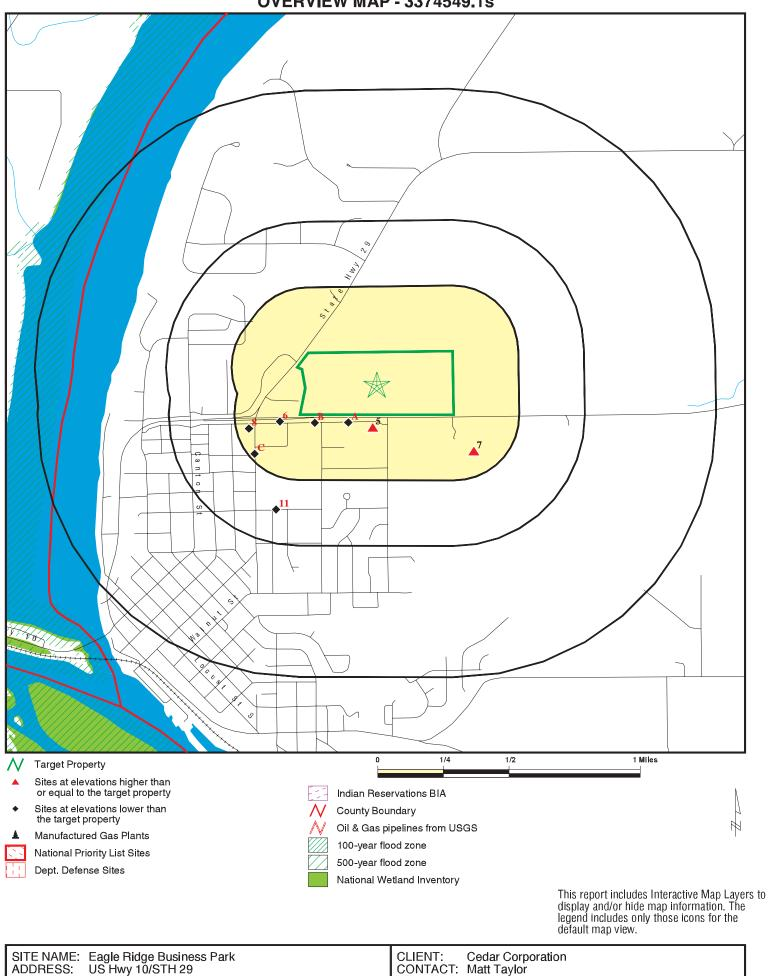
Due to poor or inadequate address information, the following sites were not mapped. Count: 21 records.

Site Name	Database(s)
RIVER CITY METAL	WISWRCY
	WIUST
	WIAST
DEA DRUG LAB CLEANUP - PIERCE CNTY	RCRA-NonGen
HOLST EXCAVATING INC	RCRA-CESQG, FINDS
CLIFTON HIGHLANDS INC	RCRA-CESQG, FINDS
COMPU CLEANERS	RCRA-CESQG, FINDS, WI SHWIMS
VALLEY MOTORS	RCRA-CESQG, FINDS, WI SHWIMS
ALLINA MEDICAL CLINIC - PRESCOTT	RCRA-CESQG
HOLST EXCAVATING INC	RCRA-CESQG, WI MANIFEST, WI
	SPILLS, WI SHWIMS

WI SHWIMS

WHITETAIL RIDGE ROAD PROJECT

**OVERVIEW MAP - 3374549.1s** 



Prescott WI 54021

44.763/92.7826

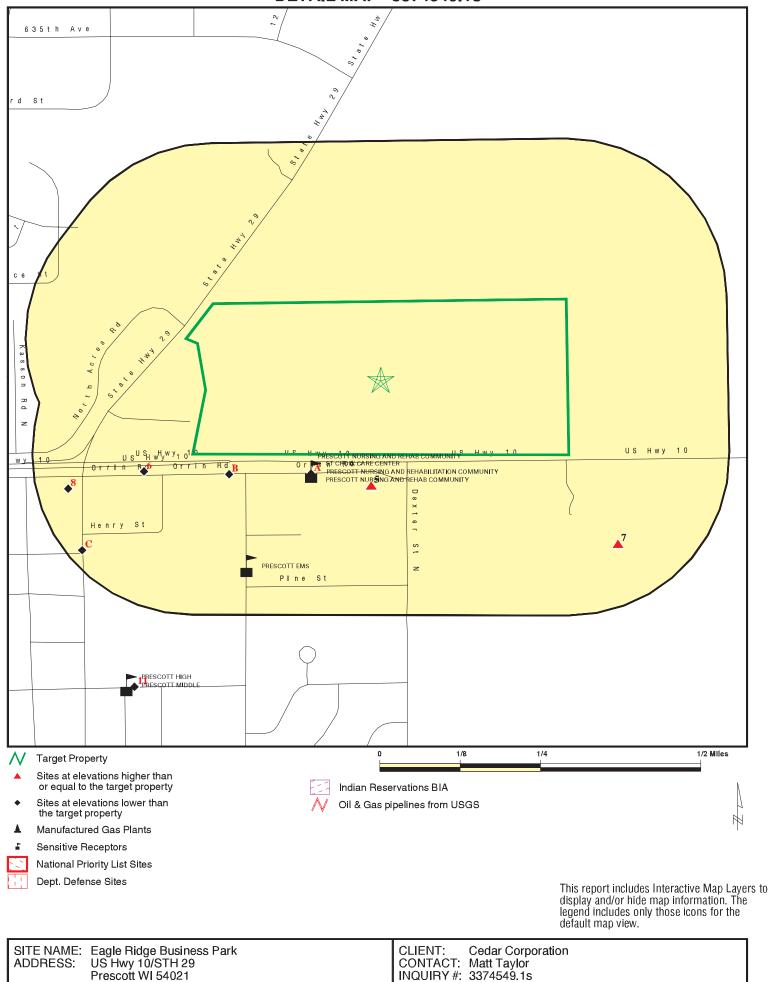
LAT/LONG:

July 25, 2012 11:03 am DATE: Copyright © 2012 EDR, Inc. © 2010 Tele Atlas Rel. 07/2009.

3374549.1s

INQUIRY #:

DETAIL MAP - 3374549.1s



LAT/LONG:

44 763 / 92 7826

Database	Search Distance (Miles)	Target Property	< 1/8	1/8 - 1/4	1/4 - 1/2	1/2 - 1	> 1	Total Plotted
STANDARD ENVIRONMEN	TAL RECORDS							
Federal NPL site list								
NPL Proposed NPL NPL LIENS	1.000 1.000 TP		0 0 NR	0 0 NR	0 0 NR	0 0 NR	NR NR NR	0 0 0
Federal Delisted NPL sit	te list							
Delisted NPL	1.000		0	0	0	0	NR	0
Federal CERCLIS list								
CERCLIS FEDERAL FACILITY	0.500 1.000		0 0	0 0	0 0	NR 0	NR NR	0 0
Federal CERCLIS NFRA	P site List							
CERC-NFRAP	0.500		0	0	0	NR	NR	0
Federal RCRA CORRAC	TS facilities li	st						
CORRACTS	1.000		0	0	0	0	NR	0
Federal RCRA non-COR	RACTS TSD f	acilities list						
RCRA-TSDF	0.500		0	0	0	NR	NR	0
Federal RCRA generato	rs list							
RCRA-LQG RCRA-SQG RCRA-CESQG	0.250 0.250 0.250		1 0 1	0 0 0	NR NR NR	NR NR NR	NR NR NR	1 0 1
Federal institutional con engineering controls reg								
US ENG CONTROLS US INST CONTROL	0.500 0.500		0 0	0 0	0 0	NR NR	NR NR	0 0
Federal ERNS list								
ERNS	TP		NR	NR	NR	NR	NR	0
State- and tribal - equiva	alent CERCLIS	6						
WI SHWS MN SHWS	1.000 1.000		0 0	0 0	0 0	0 0	NR NR	0 0
State and tribal landfill a solid waste disposal site								
WI SWF/LF MN SWF/LF WI WDS WI SHWIMS	0.500 0.500 0.500 TP		0 0 NR	0 0 0 NR	0 0 0 NR	NR NR NR NR	NR NR NR NR	0 0 0 0
State and tribal leaking	storage tank l	ists						
WI LUST	0.500		0	1	1	NR	NR	2

Database	Search Distance (Miles)	Target Property	< 1/8	1/8 - 1/4	1/4 - 1/2	1/2 - 1	> 1	Total Plotted
MN LUST WI LAST MN LAST INDIAN LUST	0.500 0.500 0.500 0.500		0 0 0 0	0 0 0 0	0 0 0 0	NR NR NR NR	NR NR NR NR	0 0 0 0
State and tribal register	ed storage tai	nk lists						
WI UST MN UST WI AST MN AST INDIAN UST FEMA UST	0.250 0.250 0.250 0.250 0.250 0.250		3 0 1 0 0 0	3 0 0 0 0 0	NR NR NR NR NR NR	NR NR NR NR NR	NR NR NR NR NR	6 0 1 0 0 0
State and tribal instituti control / engineering co		es						
WI CRS WI AUL	TP 0.500		NR 0	NR 0	NR 0	NR NR	NR NR	0 0
State and tribal volunta	ry cleanup sit	es						
WI VCP MN VIC INDIAN VCP	0.500 0.500 0.500		0 0 0	0 0 0	0 0 0	NR NR NR	NR NR NR	0 0 0
State and tribal Brownfi	ields sites							
WI BEAP MN BROWNFIELDS WI BROWNFIELDS	0.500 0.500 0.500		0 0 0	0 0 0	0 0 0	NR NR NR	NR NR NR	0 0 0
ADDITIONAL ENVIRONME	NTAL RECORD	s						
Local Brownfield lists								
US BROWNFIELDS	0.500		0	0	0	NR	NR	0
Local Lists of Landfill / Waste Disposal Sites	Solid							
ODI DEBRIS REGION 9 WI SWRCY MN SWRCY INDIAN ODI	0.500 0.500 0.500 0.500 0.500		0 0 0 0	0 0 0 0	0 0 0 0 0	NR NR NR NR NR	NR NR NR NR NR	0 0 0 0
Local Lists of Hazardou Contaminated Sites	is waste /							
US CDL WI ERP WI CDL MN CDL US HIST CDL	TP 0.500 TP TP TP TP		NR 0 NR NR NR	NR 0 NR NR NR	NR 0 NR NR NR	NR NR NR NR NR	NR NR NR NR	0 0 0 0
Local Land Records								
LIENS 2	TP		NR	NR	NR	NR	NR	0

Database	Search Distance (Miles)	Target Property	< 1/8	1/8 - 1/4	1/4 - 1/2	1/2 - 1	> 1	Total Plotted
LUCIS WI LIENS MN LIENS	0.500 TP TP		0 NR NR	0 NR NR	0 NR NR	NR NR NR	NR NR NR	0 0 0
<b>Records of Emergency</b>	Release Repo	orts						
HMIRS WI SPILLS MN SPILLS WI AGSPILLS MN AGSPILLS	TP TP TP TP TP		NR NR NR NR	NR NR NR NR NR	NR NR NR NR NR	NR NR NR NR NR	NR NR NR NR NR	0 0 0 0
Other Ascertainable Re	cords							
Other Ascertainable Real RCRA-NonGen DOT OPS DOD FUDS CONSENT ROD UMTRA MINES TRIS TSCA FTTS HIST FTTS SSTS ICIS PADS MLTS RADINFO FINDS RAATS WI BRRTS WI BRRTS WI MANIFEST MN MANIFEST MN MANIFEST MN MANIFEST WI DRYCLEANERS WI WRRSER WI AIRS MN AIRS WI TIER 2	Cords 0.250 TP 1.000 1.000 1.000 0.500 0.250 TP TP TP TP TP TP TP TP TP TP		0 NR 0 0 0 0 NR NR NR NR NR NR NR NR NR NR NR NR NR	0R0000RRRRRRRRRRRRRR NRRRRRRRRRRRRRRRRR	NR 0 0 0 0 0 NR RR	NR N 0 0 0 NR R R R R R R R R R R R R R	R R R R R R R R R R R R R R R R R R R	0 0 0 0 0 0 0 0 0 0 0 0 0 0 0 0 0 0 0
MN TIER 2 WI LEAD INDIAN RESERV SCRD DRYCLEANERS WI FINANCIAL ASSURAI WI COAL ASH PCB TRANSFORMER COAL ASH EPA US FIN ASSUR EPA WATCH LIST	TP TP 1.000 0.500		NR NR 0 NR 0 NR 0 NR NR	NR NR 0 NR 0 NR 0 NR NR	NR NR 0 NR 0 NR 0 NR NR	NR NR 0 NR NR NR NR NR NR NR	NR NR NR NR NR NR NR NR NR NR	0 0 0 0 0 0 0 0 0 0 0

Database	Search Distance (Miles)	Target Property	< 1/8	1/8 - 1/4	1/4 - 1/2	1/2 - 1	> 1	Total Plotted
PRP 2020 COR ACTION COAL ASH DOE MN COAL ASH MN FINANCIAL ASSURA	TP 0.250 TP 0.500 NCETP		NR 0 NR 0 NR	NR 0 NR 0 NR	NR NR NR 0 NR	NR NR NR NR	NR NR NR NR NR	0 0 0 0
EDR PROPRIETARY RECO	RDS							
EDR Proprietary Record	<b>ls</b> 1.000		0	0	0	0	NR	0

### NOTES:

TP = Target Property

NR = Not Requested at this Search Distance

Sites may be listed in more than one database

## MAP FINDINGS

Database(s)

EDR ID Number EPA ID Number

A1 SW < 1/8 0.030 mi. 158 ft.	1505 ORRIN RD PRESCOTT, WI 54021 Site 1 of 2 in cluster A		WI AST	A100263593 N/A
	AST:			
Relative: Lower Actual: 890 ft.	AS1: Facility ID: Facility County Code: Site Municipality: Land Owner Type: Fire Dept ID: Town Customer ID: Owner Name: Owner Address: Owner PO Box: Owner City,St,Zip: Building Name: Building Address: Building Address: Building City,St,Zip: Object Type: Tank Reg Object ID: Tank Wang Object ID: Tank Status: Tank Status: Tank Status: Tank Status Date: Tank Size (gal): Tank Contents: Tank Market: Wall Size: Federally Regulated:	680072 47 PRESCOTT Private Prescott 368548 ST CROIX CARE CENTER 1505 ORRIN RD Not reported PRESCOTT, WI 54021 ST CROIX CARE CENTER 1505 ORRIN RD PRESCOTT 54021 AST 649590 Not reported In Use Not reported 550 Diesel 19 No Double Not reported		
A2 SW < 1/8 0.030 mi.	1505 ORRIN RD PRESCOTT, WI 54021		WI UST	U003958796 N/A
158 ft.	Site 2 of 2 in cluster A UST:			
Relative: Lower	Facility ID:	680072		
Actual: 890 ft.	Federally Regulated: Facility County Code: Site Municipality: Municipality Name: Fire Dept ID: Town Cust ID: Land Owner Type: Owner Name: Owner Address: Owner PO Box: Owner City,St,Zip: Building Name: Building Address: Building Address: Building City,St,Zip: Object ID: Object ID: Object Type: Tank Wang Object ID: <b>Tank Status:</b>	City PRESCOTT Prescott 368548 Private ST CROIX CARE CENTER 1505 ORRIN RD Not reported PRESCOTT, WI 54021 ST CROIX CARE CENTER 1505 ORRIN RD PRESCOTT 54021 322969 UST		

Map ID Direction Distance Elevation Site MAP FINDINGS

Database(s)

EDR ID Number EPA ID Number

	(Continued)			U003958796
	Tank Status Date:	05/21/ <sup>,</sup>	1998	
	Tank Size (gal):	500		
	Tank Contents:	Diesel		
	Tank Occupancy:		Jp Generator	
	Tank Market:	No		
	Wall Size:	Single		
B3	CERNOHOUS CHEVROLE	T INC	RCRA-CESQG	1004796098
WSW	1377 ORRIN RD		FINDS	WID023506884
< 1/8	PRESCOTT, WI 54021		WIMANIFEST	
0.031 mi. 165 ft.	Site 1 of 2 in cluster B		WI SHWIMS	
	RCRA-CESQG:			
Relative: Lower	Date form received by	agency	08/28/1986	
Lower	Facility name:	ageney	CERNOHOUS CHEVROLET INC	
Actual:	Facility address:		1377 ORRIN RD	
878 ft.	-		PRESCOTT, WI 54021	
	EPA ID:		WID023506884	
	Contact:		RALPH MURPHY	
	Contact address:		1377 ORRIN RD	
			PRESCOTT, WI 54021	
	Contact country: Contact telephone:		US (715) 262-5588	
	Contact email:		Not reported	
	EPA Region:		05	
	Land type:		Facility is not located on Indian land. Additional information is not known.	
	Classification:		Conditionally Exempt Small Quantity Generator	
	Description:		Handler: generates 100 kg or less of hazardous waste per calendar	
			month, and accumulates 1000 kg or less of hazardous waste at any time;	
			or generates 1 kg or less of acutely hazardous waste per calendar	
			month, and accumulates at any time: 1 kg or less of acutely hazardous waste; or 100 kg or less of any residue or contaminated soil, waste or	
			other debris resulting from the cleanup of a spill, into or on any	
			land or water, of acutely hazardous waste; or generates 100 kg or less	
			of any residue or contaminated soil, waste or other debris resulting	
			from the cleanup of a spill, into or on any land or water, of acutely	
			hazardous waste during any calendar month, and accumulates at any	
			time: 1 kg or less of acutely hazardous waste; or 100 kg or less of	
			any residue or contaminated soil, waste or other debris resulting from	
			the cleanup of a spill, into or on any land or water, of acutely hazardous waste	
	Owner/Operator Summar	,		
	Owner/operator name:		NAME NOT REPORTED	
	Owner/operator addres	SS:	ADDRESS NOT REPORTED	
	Owner/operator countr	rv-	CITY NOT REPORTED, AK 99998 Not reported	
	Owner/operator teleph	•	(312) 555-1212	
	Legal status:		Private	
	Owner/Operator Type:	:	Operator	
	Owner/Op start date:		Not reported	
	Owner/Op end date:		Not reported	
	Owner/operator name:	:	MURPHY RALPH	
	Owner/operator addres		ADDRESS NOT REPORTED	
			CITY NOT REPORTED, AK 99998	

MAP FINDINGS

Database(s)

EDR ID Number EPA ID Number

Owner/operator telephone:	(312) 555-1212
Legal status:	Private
Owner/Operator Type:	Owner

Not reported

Not reported

Not reported

**CERNOHOUS CHEVROLET INC (Continued)** 

#### Handler Activities Summary:

Owner/Op start date:

Owner/Op end date:

Owner/operator country:

andici Activitico Cummary.	
U.S. importer of hazardous waste:	No
Mixed waste (haz. and radioactive):	No
Recycler of hazardous waste:	No
Transporter of hazardous waste:	No
Treater, storer or disposer of HW:	No
Underground injection activity:	No
On-site burner exemption:	No
Furnace exemption:	No
Used oil fuel burner:	No
Used oil processor:	No
User oil refiner:	No
Used oil fuel marketer to burner:	No
Used oil Specification marketer:	No
Used oil transfer facility:	No
Used oil transporter:	No

Hazardous Waste Summary:

Waste code: Waste name:

IGNITABLE HAZARDOUS WASTES ARE THOSE WASTES WHICH HAVE A FLASHPOINT OF LESS THAN 140 DEGREES FAHRENHEIT AS DETERMINED BY A PENSKY-MARTENS CLOSED CUP FLASH POINT TESTER. ANOTHER METHOD OF DETERMINING THE FLASH POINT OF A WASTE IS TO REVIEW THE MATERIAL SAFETY DATA SHEET,

Waste code: Waste name:

#### D002

D001

A WASTE WHICH HAS A PH OF LESS THAN 2 OR GREATER THAN 12.5 IS CONSIDERED TO BE A CORROSIVE HAZARDOUS WASTE. SODIUM HYDROXIDE, A CAUSTIC SOLUTION WITH A HIGH PH, IS OFTEN USED BY INDUSTRIES TO CLEAN OR DEGREASE PARTS. HYDROCHLORIC ACID, A SOLUTION WITH A LOW PH, IS USED BY MANY INDUSTRIES TO CLEAN METAL PARTS PRIOR TO PAINTING. WHEN THESE CAUSTIC OR ACID SOLUTIONS BECOME CONTAMINATED AND MUST BE DISPOSED, THE WASTE WOULD BE A CORROSIVE HAZARDOUS WASTE.

WHICH CAN BE OBTAINED FROM THE MANUFACTURER OR DISTRIBUTOR OF THE MATERIAL. LACQUER THINNER IS AN EXAMPLE OF A COMMONLY USED SOLVENT

WHICH WOULD BE CONSIDERED AS IGNITABLE HAZARDOUS WASTE.

Facility Has Received Notices of Violations: Regulation violated: Not reported Area of violation: Generators - General Date violation determined: 06/16/2005 Date achieved compliance: 06/23/2005 Violation lead agency: State Enforcement action: VERBAL INFORMAL Enforcement action date: 06/23/2005 Enf. disposition status: Not reported Enf. disp. status date: Not reported Enforcement lead agency: State Proposed penalty amount: Not reported Final penalty amount: Not reported

Database(s)

EDR ID Number EPA ID Number

#### **CERNOHOUS CHEVROLET INC (Continued)**

Paid penalty amount:	Not reported
Evaluation Action Summary: Evaluation date: Evaluation: Area of violation: Date achieved compliance: Evaluation lead agency:	06/16/2005 COMPLIANCE EVALUATION INSPECTION ON-SITE Generators - General 06/23/2005 State
FINDS:	
Registry ID:	110005432488
Environmental Interest/Information System WI-ESR (Wisconsin - Environmental System Registry) is a database that	

WI-ESR (Wisconsin - Environmental System Registry) is a database that contains core information about facilities, organizations, and people related to Wisconsin's DNR (Department of Natural Resources).

RCRAInfo is a national information system that supports the Resource Conservation and Recovery Act (RCRA) program through the tracking of events and activities related to facilities that generate, transport, and treat, store, or dispose of hazardous waste. RCRAInfo allows RCRA program staff to track the notification, permit, compliance, and corrective action activities required under RCRA.

Small

Year:	10
EPA ID:	WID023506884
FID:	648035630
ACT Code:	203
ACT Status:	А
ACT Code 1:	203
ACT Name:	HW Generator -
Contact First Name:	RICHARD

WI MANIFEST:

ACT Status:	A
ACT Code 1:	203
ACT Name:	HW Generator - Very
Contact First Name:	RICHARD
Contact Last Name:	MURPHY
Contact Title:	Not reported
Contact Address:	1377 ORRIN RD
Contact State:	WI
Contact City:	PRESCOTT
Contact Zip:	54021
Contact Telephone:	7152625588
Contact Extention:	Not reported
Contact Email Address:	Not reported
Shipped:	-
Year:	Not reported
Manifest DOC ID:	Not reported
Copy Type:	Not reported
Gen EPA ID:	Not reported
Gen Date:	Not reported
TSD Date:	Not reported
TSD EPA ID:	Not reported
GEN Copy Revd Date:	Not reported
TSG Copy Revd Date:	Not reported
_	
Transport:	-
Year:	Not reported

Database(s)

EDR ID Number EPA ID Number

## CERNOHOUS CHEVROLET INC (Continued)

Manifest Doc ID: Transporter EPA ID: Transport Order Num: Transport Date:	Not reported Not reported Not reported Not reported
Waste: Year: Manifest DOC ID: Waste Page No: Waste Line No: Waste Code: Waste Code: Waste Amount: Unit of Measure: Waste LBS:	Not reported Not reported Not reported Not reported Not reported Not reported Not reported Not reported
Year: EPA ID: FID: ACT Code: ACT Status:	10 WID023506884 648035630 202
ACT Code 1: ACT Name: Contact First Name: Contact Last Name: Contact Title: Contact Address:	Not reported Not reported Not reported Not reported Not reported Not reported
Contact State: Contact City: Contact Zip: Contact Telephone: Contact Extention: Contact Email Address:	Not reported Not reported Not reported Not reported Not reported Not reported
Shipped: Year: Manifest DOC ID: Copy Type: Gen EPA ID: Gen Date:	Not reported Not reported Not reported Not reported Not reported
TSD Date: TSD EPA ID: GEN Copy Revd Date: TSG Copy Revd Date:	Not reported Not reported Not reported Not reported
Transport: Year: Manifest Doc ID: Transporter EPA ID: Transport Order Num: Transport Date:	- Not reported Not reported Not reported Not reported
Waste: Year: Manifest DOC ID: Waste Page No: Waste Line No:	Not reported Not reported Not reported Not reported

Database(s)

EDR ID Number EPA ID Number

## **CERNOHOUS CHEVROLET INC (Continued)**

ERM	NOHOUS CHEVROLET	INC (Continued)
	Waste Code:	Not reported
	Waste Amount:	Not reported
	Unit of Measure:	Not reported
	Waste LBS:	Not reported
	Waste LDS.	Not reported
	Year:	09
	EPA ID:	WID023506884
	FID:	648035630
	ACT Code:	203
	ACT Status:	A
	ACT Code 1:	203
	ACT Name:	HW Generator - Very Small
	Contact First Name:	RICHARD
	Contact Last Name:	MURPHY
	Contact Title:	Not reported
	Contact Address:	1377 ORRIN RD
	Contact State:	WI
	Contact City:	PRESCOTT
	Contact Zip:	54021
	Contact Telephone:	7152625588
	Contact Extention:	Not reported
	Contact Email Address:	
	Shipped:	-
	Year:	Not reported
	Manifest DOC ID:	Not reported
	Сору Туре:	Not reported
	Gen EPA ID:	Not reported
	Gen Date:	Not reported
	TSD Date:	Not reported
	TSD EPA ID:	Not reported
	GEN Copy Revd Date:	Not reported
	TSG Copy Revd Date:	Not reported
		Not reported
	Transport:	-
	Year:	Not reported
	Manifest Doc ID:	Not reported
	Transporter EPA ID:	Not reported
	Transport Order Num:	Not reported
	Transport Date:	Not reported
\٨/-	aste:	
	Year:	Not reported
		Not reported
	Manifest DOC ID: Waste Page No:	Not reported
	0	Not reported
	Waste Line No:	Not reported
	Waste Code:	Not reported
	Waste Amount:	Not reported
	Unit of Measure:	Not reported
	Waste LBS:	Not reported
	Ma an	00
	Year:	09
	EPA ID:	WID023506884
	FID:	648035630
	ACT Code:	202
	ACT Status:	l

Database(s)

EDR ID Number EPA ID Number

## CERNOHOUS CHEVROLET INC (Continued)

ACT Code 1: ACT Name: Contact First Name: Contact Last Name: Contact Title: Contact Address: Contact State: Contact State: Contact City: Contact Zip: Contact Telephone: Contact Extention: Contact Email Address: Shipped:	Not reported Not reported
Year: Manifest DOC ID:	Not reported Not reported
Copy Type:	Not reported
Gen EPA ID:	Not reported
Gen Date:	Not reported
TSD Date:	Not reported
TSD EPA ID:	Not reported
GEN Copy Revd Date:	Not reported
TSG Copy Revd Date:	Not reported
Transport:	-
Year:	Not reported
Manifest Doc ID:	Not reported
Transporter EPA ID:	Not reported
Transport Order Num:	Not reported
Transport Date:	Not reported
Waste: Year:	Not reported
	Not reported Not reported
Year: Manifest DOC ID:	
Year:	Not reported
Year: Manifest DOC ID: Waste Page No:	Not reported Not reported Not reported Not reported
Year: Manifest DOC ID: Waste Page No: Waste Line No: Waste Code: Waste Amount:	Not reported Not reported Not reported Not reported Not reported
Year: Manifest DOC ID: Waste Page No: Waste Line No: Waste Code: Waste Amount: Unit of Measure:	Not reported Not reported Not reported Not reported Not reported Not reported
Year: Manifest DOC ID: Waste Page No: Waste Line No: Waste Code: Waste Amount:	Not reported Not reported Not reported Not reported Not reported
Year: Manifest DOC ID: Waste Page No: Waste Line No: Waste Code: Waste Code: Unit of Measure: Waste LBS:	Not reported Not reported Not reported Not reported Not reported Not reported
Year: Manifest DOC ID: Waste Page No: Waste Line No: Waste Code: Waste Amount: Unit of Measure:	Not reported Not reported Not reported Not reported Not reported Not reported
Year: Manifest DOC ID: Waste Page No: Waste Line No: Waste Code: Waste Amount: Unit of Measure: Waste LBS: Year: EPA ID: FID: ACT Code: ACT Status: ACT Code 1:	Not reported Not reported Not reported Not reported Not reported Not reported Not reported Not reported 08 WID023506884 648035630 202
Year: Manifest DOC ID: Waste Page No: Waste Line No: Waste Code: Waste Amount: Unit of Measure: Waste LBS: Year: EPA ID: FID: ACT Code: ACT Status: ACT Code 1: ACT Name:	Not reported Not reported Not reported Not reported Not reported Not reported Not reported 08 WID023506884 648035630 202 I Not reported Not reported
Year: Manifest DOC ID: Waste Page No: Waste Line No: Waste Code: Waste Amount: Unit of Measure: Waste LBS: Year: EPA ID: FID: ACT Code: ACT Status: ACT Code 1: ACT Code 1: ACT Name: Contact First Name:	Not reported Not reported Not reported Not reported Not reported Not reported Not reported 08 WID023506884 648035630 202 I Not reported Not reported Not reported Not reported
Year: Manifest DOC ID: Waste Page No: Waste Line No: Waste Code: Waste Amount: Unit of Measure: Waste LBS: Year: EPA ID: FID: ACT Code: ACT Status: ACT Code 1: ACT Code 1: ACT Name: Contact First Name: Contact Last Name:	Not reported Not reported Not reported Not reported Not reported Not reported Not reported 08 WID023506884 648035630 202 I Not reported Not reported Not reported Not reported Not reported Not reported
Year: Manifest DOC ID: Waste Page No: Waste Line No: Waste Code: Waste Amount: Unit of Measure: Waste LBS: Year: EPA ID: FID: ACT Code: ACT Status: ACT Code 1: ACT Code 1: ACT Name: Contact First Name: Contact Last Name: Contact Title:	Not reported Not reported Not reported Not reported Not reported Not reported Not reported 08 WID023506884 648035630 202 I Not reported Not reported Not reported Not reported Not reported Not reported Not reported Not reported
Year: Manifest DOC ID: Waste Page No: Waste Line No: Waste Code: Waste Amount: Unit of Measure: Waste LBS: Year: EPA ID: FID: ACT Code: ACT Status: ACT Code 1: ACT Code 1: ACT Code 1: ACT Name: Contact First Name: Contact Last Name: Contact Title: Contact Title:	Not reported Not reported Not reported Not reported Not reported Not reported Not reported 08 WID023506884 648035630 202 I Not reported Not reported
Year: Manifest DOC ID: Waste Page No: Waste Line No: Waste Code: Waste Amount: Unit of Measure: Waste LBS: Year: EPA ID: FID: ACT Code: ACT Status: ACT Code 1: ACT Code 1: ACT Code 1: ACT Name: Contact First Name: Contact First Name: Contact Last Name: Contact Title: Contact Address: Contact State:	Not reported Not reported Not reported Not reported Not reported Not reported Not reported WID023506884 648035630 202 I Not reported Not reported
Year: Manifest DOC ID: Waste Page No: Waste Line No: Waste Code: Waste Amount: Unit of Measure: Waste LBS: Year: EPA ID: FID: ACT Code: ACT Status: ACT Code 1: ACT Code 1: ACT Code 1: ACT Name: Contact First Name: Contact First Name: Contact Last Name: Contact Title: Contact Address: Contact State: Contact State: Contact City:	Not reported Not reported Not reported Not reported Not reported Not reported Not reported WID023506884 648035630 202 I Not reported Not reported
Year: Manifest DOC ID: Waste Page No: Waste Line No: Waste Code: Waste Amount: Unit of Measure: Waste LBS: Year: EPA ID: FID: ACT Code: ACT Status: ACT Code 1: ACT Code 1: ACT Code 1: ACT Name: Contact First Name: Contact First Name: Contact Last Name: Contact Title: Contact Address: Contact State: Contact State: Contact City: Contact City:	Not reported Not reported
Year: Manifest DOC ID: Waste Page No: Waste Line No: Waste Code: Waste Amount: Unit of Measure: Waste LBS: Year: EPA ID: FID: ACT Code: ACT Status: ACT Code 1: ACT Code 1: ACT Code 1: ACT Name: Contact First Name: Contact First Name: Contact Last Name: Contact Title: Contact Address: Contact State: Contact State: Contact City:	Not reported Not reported Not reported Not reported Not reported Not reported Not reported WID023506884 648035630 202 I Not reported Not reported

Database(s)

EDR ID Number EPA ID Number

Contact Email Address: Shipped: Year: Manifest DOC ID: Copy Type: Gen EPA ID: Gen Date: TSD Date: TSD EPA ID: GEN Copy Revd Date: TSG Copy Revd Date:	Not reported - Not reported Not reported
Transport: Year: Manifest Doc ID: Transporter EPA ID: Transport Order Num: Transport Date:	Not reported Not reported Not reported Not reported Not reported
Waste: Year: Manifest DOC ID: Waste Page No: Waste Line No: Waste Code: Waste Code: Waste Amount: Unit of Measure: Waste LBS:	Not reported Not reported Not reported Not reported Not reported Not reported Not reported Not reported
Year: EPA ID: FID: ACT Code: ACT Status: ACT Code 1: ACT Name: Contact First Name: Contact First Name: Contact Title: Contact Title: Contact Address: Contact State: Contact State: Contact City: Contact Zip: Contact Telephone: Contact Extention: Contact Extention: Contact Extention: Contact Extention: Contact Extention: Contact Email Address: Shipped: Year: Manifest DOC ID: Copy Type: Gen EPA ID: Gen Date: TSD EPA ID: GEN Copy Revd Date: TSG Copy Revd Date:	08 WID023506884 648035630 203 A 203 HW Generator - Very Small RICHARD MURPHY Not reported 1377 ORRIN RD WI PRESCOTT 54021 7152625588 Not reported Not reported

Database(s)

EDR ID Number EPA ID Number

# CERNOHOUS CHEVROLET INC (Continued)

EKNOHOUS CHEVROLET	
Transport:	-
Year:	Not reported
Manifest Doc ID:	Not reported
Transporter EPA ID:	Not reported
Transport Order Num:	Not reported
Transport Date:	
Transport Date.	Not reported
147 ·	
Waste:	Net we we aste at
Year:	Not reported
Manifest DOC ID:	Not reported
Waste Page No:	Not reported
Waste Line No:	Not reported
Waste Code:	Not reported
Waste Amount:	Not reported
Unit of Measure:	Not reported
Waste LBS:	Not reported
Year:	07
EPA ID:	WID023506884
FID:	648035630
ACT Code:	203
ACT Status:	A
ACT Code 1:	203
ACT Name:	HW Generator - Very Small
Contact First Name:	RICHARD
Contact Last Name:	MURPHY
Contact Title:	Not reported
Contact Address:	1377 ORRIN RD
Contact State:	WI
Contact City:	PRESCOTT
Contact Zip:	54021
Contact Telephone:	7152625588
Contact Extention:	Not reported
Contact Email Address:	Not reported
Shipped:	-
Year:	Not reported
Manifest DOC ID:	Not reported
Copy Type:	Not reported
Gen EPA ID:	Not reported
Gen Date:	Not reported
TSD Date:	Not reported
TSD EPA ID:	Not reported
GEN Copy Revd Date:	Not reported
TSG Copy Revd Date:	
Transport	
Transport: Year:	- Not reported
Manifest Doc ID:	Not reported
Transporter EPA ID:	Not reported
Transport Order Num:	Not reported
Transport Date:	Not reported
Hansport Date.	
Waste:	
Year:	Not reported
Manifest DOC ID:	Not reported

Database(s)

EDR ID Number EPA ID Number

ERNOHOUS CHEVROLET	INC (Continued	)
Waste Page No:	Not reported	
Waste Line No:	Not reported	
Waste Code:	Not reported	
Waste Amount:		
	Not reported	
Unit of Measure:	Not reported	
Waste LBS:	Not reported	
Veer	07	
Year:	-	
EPA ID:	WID023506884	
FID:	648035630	
ACT Code:	202	
ACT Status:	1	
ACT Code 1:	0	
ACT Name:	Not reported	
Contact First Name:	Not reported	
Contact Last Name:	Not reported	
Contact Title:	Not reported	
Contact Address:	Not reported	
Contact State:	Not reported	
Contact City:	Not reported	
Contact Zip:	0	
Contact Telephone:	0	
Contact Extention:	Not reported	
Contact Email Address:		
Shipped:		
Year:	Not reported	
Manifest DOC ID:		
	Not reported	
Copy Type:	Not reported	
Gen EPA ID:	Not reported	
Gen Date:	Not reported	
TSD Date:	Not reported	
TSD EPA ID:	Not reported	
GEN Copy Revd Date:	Not reported	
TSG Copy Revd Date:	Not reported	
_		
Transport:	-	
Year:	Not reported	
Manifest Doc ID:	Not reported	
Transporter EPA ID:	Not reported	
Transport Order Num:	Not reported	
Transport Date:	Not reported	
Waste:		
Year:	Not reported	
Manifest DOC ID:	Not reported	
Waste Page No:	Not reported	
Waste Line No:	Not reported	
Waste Line No: Waste Code:		
	Not reported	
Waste Amount:	Not reported	
Unit of Measure:	Not reported	
Waste LBS:	Not reported	
Voor	06	
Year: EPA ID:	06 WID022506884	
	WID023506884	
FID:	648035630	

Database(s)

EDR ID Number EPA ID Number

## CERNOHOUS CHEVROLET INC (Continued)

ACT Code: ACT Status: ACT Code 1: ACT Name: Contact First Name: Contact Last Name: Contact Title: Contact Address: Contact State: Contact State: Contact City: Contact Zip: Contact Telephone: Contact Extention: Contact Extention: Contact Extention: Contact Extention: Contact Email Address: Shipped: Year: Manifest DOC ID: Copy Type: Gen EPA ID: Gen Date: TSD Date: TSD Date: TSD EPA ID: GEN Copy Revd Date: TSG Copy Revd Date: Transport: Year: Manifest Doc ID: Transporter EPA ID: Transport Order Num: Transport Date:	203 A 203 HW Generator - Very Small RICHARD MURPHY Not reported 1377 ORRIN RD WI PRESCOTT 54021 7152625588 Not reported Not reported No
Waste: Year: Manifest DOC ID: Waste Page No: Waste Line No: Waste Code: Waste Amount: Unit of Measure: Waste LBS: Year: EPA ID: FID: ACT Code: ACT Status: ACT Code 1: ACT Code 1: ACT Name: Contact First Name: Contact Last Name:	Not reported Not reported Not reported Not reported Not reported Not reported Not reported Not reported 06 WID023506884 648035630 202 I Not reported Not reported Not reported Not reported Not reported Not reported Not reported Not reported
Contact Title: Contact Address: Contact State: Contact City: Contact Zip:	Not reported Not reported Not reported Not reported

Database(s)

EDR ID Number EPA ID Number

Contact Telephone: Contact Extention: Contact Email Address: Shipped: Year: Manifest DOC ID: Copy Type: Gen EPA ID: Gen Date: TSD Date: TSD EPA ID: GEN Copy Revd Date: TSG Copy Revd Date:	Not reported Not reported - Not reported Not reported
Transport: Year: Manifest Doc ID: Transporter EPA ID: Transport Order Num: Transport Date:	- Not reported Not reported Not reported Not reported
Waste: Year: Manifest DOC ID: Waste Page No: Waste Line No: Waste Code: Waste Code: Waste Amount: Unit of Measure: Waste LBS:	Not reported Not reported Not reported Not reported Not reported Not reported Not reported Not reported
Year: EPA ID: FID: ACT Code: ACT Status: ACT Code 1: ACT Name: Contact First Name: Contact First Name: Contact Last Name: Contact Last Name: Contact Title: Contact Address: Contact State: Contact State: Contact City: Contact Zip: Contact Telephone: Contact Extention: Contact Extention: Contact Extention: Contact Email Address: Shipped: Year: Manifest DOC ID: Copy Type: Gen EPA ID: Gen Date: TSD Date: TSD EPA ID:	05 WID023506884 648035630 202 I 0 Not reported Not reported Not reported Not reported Not reported Not reported 0 0 Not reported Not reported

Database(s)

EDR ID Number EPA ID Number

## CERNOHOUS CHEVROLET INC (Continued)

	GEN Copy Revd Date: TSG Copy Revd Date:	Not reported Not reported
	Transport: Year: Manifest Doc ID: Transporter EPA ID: Transport Order Num: Transport Date:	- Not reported Not reported Not reported Not reported
w	aste:	
	Year: Manifest DOC ID: Waste Page No: Waste Line No: Waste Code: Waste Amount: Unit of Measure: Waste LBS:	Not reported Not reported Not reported Not reported Not reported Not reported Not reported Not reported
	Year: EPA ID: FID: ACT Code: ACT Status: ACT Code 1: ACT Code 1: ACT Name: Contact First Name: Contact First Name: Contact Last Name: Contact Last Name: Contact Title: Contact Title: Contact State: Contact State: Contact State: Contact City: Contact City: Contact Telephone: Contact Telephone: Contact Extention: Contact Extention: Contact Email Address: Shipped: Year: Manifest DOC ID: Copy Type: Gen EPA ID: Gen Date: TSD Date: TSD EPA ID: GEN Copy Revd Date: TSG Copy Revd Date:	05 WID023506884 648035630 203 A 203 HW Generator - Very Small RICHARD MURPHY Not reported 1377 ORRIN RD WI PRESCOTT 54021 7152625588 Not reported Not reported
	Transport: Year: Manifest Doc ID: Transporter EPA ID: Transport Order Num: Transport Date:	Not reported Not reported Not reported Not reported Not reported

Database(s)

EDR ID Number EPA ID Number

	•
Waste:	
Year:	Not reported
Manifest DOC ID:	Not reported
Waste Page No:	Not reported
Waste Line No:	Not reported
Waste Code:	Not reported
Waste Amount:	Not reported
Unit of Measure:	Not reported
Waste LBS:	Not reported
Year:	04
EPA ID:	WID023506884
FID:	648035630
ACT Code:	202
ACT Status:	1
ACT Code 1:	Not reported
ACT Name:	Not reported
Contact First Name:	Not reported
Contact Last Name:	Not reported
Contact Title:	Not reported
Contact Address:	Not reported
Contact State:	Not reported
Contact City:	Not reported
Contact Zip:	Not reported
Contact Telephone:	Not reported
Contact Extention:	
	Not reported
Contact Email Address:	Not reported
Shipped:	-
Year:	Not reported
Manifest DOC ID:	Not reported
Сору Туре:	Not reported
Gen EPA ID:	Not reported
Gen Date:	Not reported
TSD Date:	Not reported
TSD EPA ID:	Not reported
GEN Copy Revd Date:	Not reported
TSG Copy Revd Date:	Not reported
Transport:	_
Year:	- Not reported
	Not reported
Manifest Doc ID:	Not reported
Transporter EPA ID:	Not reported
Transport Order Num:	Not reported
Transport Date:	Not reported
Waste:	
Year:	Not reported
Manifest DOC ID:	Not reported
Waste Page No:	Not reported
Waste Line No:	Not reported
Waste Code:	Not reported
Waste Amount:	Not reported
Unit of Measure:	Not reported
Waste LBS:	Not reported
	•

Database(s)

EDR ID Number EPA ID Number

## CERNOHOUS CHEVROLET INC (Continued)

Year:	04
EPA ID:	WID023506884
FID:	648035630
ACT Code:	203
ACT Status:	A
ACT Code 1:	203
ACT Name:	HW Generator - Very Small
Contact First Name:	RICHARD
Contact Last Name:	MURPHY
Contact Title:	Not reported
Contact Address:	1377 ORRIN RD
Contact State:	WI
Contact City:	PRESCOTT
Contact Zip:	54021
Contact Telephone:	7152625588
Contact Extention:	Not reported
Contact Email Address:	•
	Not reported
Shipped:	-
Year:	Not reported
Manifest DOC ID:	Not reported
Copy Type:	Not reported
Gen EPA ID:	Not reported
Gen Date:	Not reported
TSD Date:	Not reported
TSD EPA ID:	Not reported
GEN Copy Revd Date:	Not reported
TSG Copy Revd Date:	Not reported
Transport:	-
Year:	Not reported
Manifest Doc ID:	Not reported
Transporter EPA ID:	Not reported
Transport Order Num:	Not reported
Transport Date:	Not reported
Transport Date.	Not reported
Waste:	
Year:	Not reported
Manifest DOC ID:	Not reported
	Not reported
Waste Page No:	
Waste Line No:	Not reported
Waste Code:	Not reported
Waste Amount:	Not reported
Unit of Measure:	Not reported
Waste LBS:	Not reported
	-

#### SHWIMS:

FID:	648035630
Status:	OPERATING
Region:	WEST CENTRAL

Database(s)

EDR ID Number EPA ID Number

B4 WSW < 1/8 0.031 mi. 165 ft.	1377 ORRIN RD PRESCOTT, WI 54021	v	VI UST	U003957588 N/A
165 11.	Site 2 of 2 in cluster B			
Relative: Lower Actual: 878 ft.	UST: Facility ID: Federally Regulated: Facility County Code: Site Municipality: Municipality Name: Fire Dept ID: Town Cust ID: Land Owner Type: Owner Name: Owner Address: Owner PO Box: Owner PO Box: Owner City,St,Zip: Building Name: Building Address: Building City,St,Zip: Object ID: Object Type: Tank Wang Object ID: Tank Status:	City PRESCOTT Prescott 286394 Private CERNOHOUS CHEVROLET INC 1377 ORRIN RD Not reported PRESCOTT, WI 54021 CERNOHOUS CHEVROLET INC 1377 ORRIN RD PRESCOTT 54021 322970 UST		
	Tank Status Date:	04/20/1993		
	Tank Size (gal):	500		
	Tank Contents:	Waste/Used Motor Oil		
	Tank Occupancy: Tank Market: Wall Size:	Other No Single		
5 South < 1/8 0.048 mi. 256 ft. Relative:	BERGQUIST CO 1600 ORRIN RD PRESCOTT, WI 54021	WI N WI MAN WI S WI	A-LQG FINDS IPDES IIFEST FILLS TIER 2 IWIMS	1000289280 WID982211062
Higher	RCRA-LQG:			
Actual: 899 ft.	Date form received by Facility name: Facility address: EPA ID: Contact: Contact address: Contact country: Contact telephone: Telephone ext.: Contact email: EPA Region: Land type: Classification: Description:	agency: 02/22/2010 BERGQUIST CO 1600 ORRIN RD PRESCOTT, WI 54021 WID982211062 CHRIS E VESPERMAN 1600 ORRIN RD PRESCOTT, WI 54021 US (715) 262-5898 7272 CHRISV@BERGQUISTCOMPANY.COM 05 Private Large Quantity Generator Handler: generates 1,000 kg or more of hazardous waste during a calendar month; or generates more than 1 kg of acutely hazardou		

EDR ID Number Database(s) EPA ID Number

during any calendar month; or generates more than 100 kg of any         residue or contaminated soil, waste or other debris resulting from the         cleanup of a spill, into or on any land or water, of acutely hazardous         waste during any calendar month; or generates 1 kg or less of acutely         hazardous waste during any calendar month, and accumulates more than         kg of acutely hazardous waste at any time; or generates 100 kg or less         of any residue or contaminated soil, waste or other debris resulting         from the cleanup of a spill, into or on any land or water, of acutely         hazardous waste during any calendar month, and accumulates more than         kg of acutely hazardous waste or other debris resulting         from the cleanup of a spill, into or on any land or water, of acutely         hazardous waste during any calendar month, and accumulates more than         100 kg of that material at any time         Owner/Operator Summary:         Owner/operator name:       CARL BERGQUIST         Owner/operator country:       US         Owner/operator country:       US         Owner/operator telephone:       (612) 835-2322         Legal status:       Private         Owner/Op end tate:       Oil (3/30/1998)         Owner/Op end date:       Not reported         Owner/Operator name:       NAME NOT REPORTED         Owner/ope	
from the cleanup of a spill, into or on any land or water, of acutely hazardous waste during any calendar month, and accumulates more than 100 kg of that material at any time Owner/operator name: Owner/operator address: CARL BERGQUIST Owner/operator address: 18930 W 78TH ST CHANNHASSEN, MN 55317 Owner/operator country: US Owner/operator telephone: (612) 835-2322 Legal status: Private Owner/Operator Type: Operator Owner/Op start date: 03/30/1998 Owner/Op end date: Not reported Owner/operator name: Owner/operator address: ADDRESS NOT REPORTED CITY NOT REPORTED, AK 99998	1
Owner/operator name:CARL BERGQUISTOwner/operator address:18930 W 78TH ST CHANNHASSEN, MN 55317Owner/operator country:USOwner/operator telephone:(612) 835-2322Legal status:PrivateOwner/Operator Type:OperatorOwner/Op start date:03/30/1998Owner/Op end date:Not reportedOwner/operator name:NAME NOT REPORTED ADDRESS NOT REPORTED CITY NOT REPORTED, AK 99998	
Owner/operator name:CARL BERGQUISTOwner/operator address:18930 W 78TH ST CHANNHASSEN, MN 55317Owner/operator country:USOwner/operator telephone:(612) 835-2322Legal status:PrivateOwner/Operator Type:OperatorOwner/Op start date:03/30/1998Owner/Op end date:Not reportedOwner/operator name:NAME NOT REPORTED ADDRESS NOT REPORTED CITY NOT REPORTED, AK 99998	
CHANNHASSEN, MN 55317Owner/operator country:USOwner/operator telephone:(612) 835-2322Legal status:PrivateOwner/Operator Type:OperatorOwner/Op start date:03/30/1998Owner/Op end date:Not reportedOwner/operator name:NAME NOT REPORTEDOwner/operator address:ADDRESS NOT REPORTEDCITY NOT REPORTED, AK 99998	
Owner/operator telephone:       (612) 835-2322         Legal status:       Private         Owner/Operator Type:       Operator         Owner/Op start date:       03/30/1998         Owner/Op end date:       Not reported         Owner/operator name:       NAME NOT REPORTED         Owner/operator address:       ADDRESS NOT REPORTED         CITY NOT REPORTED, AK 99998	
Owner/Operator Type:       Operator         Owner/Op start date:       03/30/1998         Owner/Op end date:       Not reported         Owner/operator name:       NAME NOT REPORTED         Owner/operator address:       ADDRESS NOT REPORTED         CITY NOT REPORTED, AK 99998	
Owner/Op start date:       03/30/1998         Owner/Op end date:       Not reported         Owner/operator name:       NAME NOT REPORTED         Owner/operator address:       ADDRESS NOT REPORTED         CITY NOT REPORTED, AK 99998	
Owner/Op end date:       Not reported         Owner/operator name:       NAME NOT REPORTED         Owner/operator address:       ADDRESS NOT REPORTED         CITY NOT REPORTED, AK 99998	
Owner/operator address: ADDRESS NOT REPORTED CITY NOT REPORTED, AK 99998	
CITY NOT REPORTED, AK 99998	
Owner/operator country: Not reported	
Owner/operator telephone: (312) 555-1212	
Legal status: Private	
Owner/Operator Type: Operator	
Owner/Op start date:Not reportedOwner/Op end date:Not reported	
Owner/operator name: CARL BERQUIST	
Owner/operator address: 5300 EDINA INDUSTRIAL BLVD EDINA, MN 55439	
Owner/operator country: Not reported	
Owner/operator telephone: (612) 835-2322	
Legal status: Private Owner/Operator Type: Owner	
Owner/Op start date: Not reported	
Owner/Op end date: Not reported	
Owner/operator name: CARL BERGQUIST Owner/operator address: 18930 W 78TH ST	
CHANNHASSEN, MN 55317	
Owner/operator country: US	
Owner/operator telephone: (612) 835-2322 Legal status: Private	
Owner/Operator Type: Owner	
Owner/Op start date: 03/30/1998	
Owner/Op end date: Not reported	
Handler Activities Summary:	
U.S. importer of hazardous waste: No	
Mixed waste (haz. and radioactive): No Recycler of hazardous waste: No	

Database(s)

EDR ID Number EPA ID Number

1000289280

#### **BERGQUIST CO (Continued)**

Transporter of hazardous was	ste: No
Treater, storer or disposer of I	HW: No
Underground injection activity	/: No
On-site burner exemption:	No
Furnace exemption:	No
Used oil fuel burner:	No
Used oil processor:	No
User oil refiner:	No
Used oil fuel marketer to burn	
Used oil Specification markete	
Used oil transfer facility:	No
Used oil transporter:	No
Historical Generators:	
Date form received by agency	v 02/05/2008
Facility name:	BERGQUIST CO
Classification:	Large Quantity Generator
Classification.	Large Quantity Generator
Date form received by agency	
Facility name:	BERGQUIST CO
Classification:	Large Quantity Generator
Date form received by agency	
Facility name:	BERGQUIST CO
Classification:	Large Quantity Generator
Date form received by agency	y: 02/07/2002
Facility name:	BERGQUIST CO
Site name:	BERGQUIST COMPANY
Classification:	Large Quantity Generator
Date form received by agency	y: 03/01/2000
Facility name:	BERGQUIST CO
Site name:	THE BERQUIST CO
Classification:	Large Quantity Generator
Date form received by agency	y:04/21/1997
Facility name:	BERGQUIST CO
Site name:	THE BERGQUIST CO
Classification:	Large Quantity Generator
Hazardous Waste Summary:	
Waste code:	D001
Waste name:	IGNITABLE HAZARDOUS WASTES ARE THOSE WASTES WHICH HAVE A FLASHPOINT OF
	LESS THAN 140 DEGREES FAHRENHEIT AS DETERMINED BY A PENSKY-MARTENS
	CLOSED CUP FLASH POINT TESTER. ANOTHER METHOD OF DETERMINING THE
	FLASH POINT OF A WASTE IS TO REVIEW THE MATERIAL SAFETY DATA SHEET,
	WHICH CAN BE OBTAINED FROM THE MANUFACTURER OR DISTRIBUTOR OF THE
	MATERIAL. LACQUER THINNER IS AN EXAMPLE OF A COMMONLY USED SOLVENT WHICH WOULD BE CONSIDERED AS IGNITABLE HAZARDOUS WASTE.
Waste code:	D002
Waste name:	A WASTE WHICH HAS A PH OF LESS THAN 2 OR GREATER THAN 12.5 IS
	CONSIDERED TO BE A CORROSIVE HAZARDOUS WASTE. SODIUM HYDROXIDE, A
	CAUSTIC SOLUTION WITH A HIGH PH, IS OFTEN USED BY INDUSTRIES TO CLEAN
	OR DEGREASE PARTS. HYDROCHLORIC ACID, A SOLUTION WITH A LOW PH, IS

EDR ID Number Database(s) EPA ID Number

BERGQUIST CO (Continued)	1000289280
	USED BY MANY INDUSTRIES TO CLEAN METAL PARTS PRIOR TO PAINTING. WHEN THESE CAUSTIC OR ACID SOLUTIONS BECOME CONTAMINATED AND MUST BE DISPOSED, THE WASTE WOULD BE A CORROSIVE HAZARDOUS WASTE.
Waste code: Waste name:	D003 A MATERIAL IS CONSIDERED TO BE A REACTIVE HAZARDOUS WASTE IF IT IS NORMALLY UNSTABLE, REACTS VIOLENTLY WITH WATER, GENERATES TOXIC GASES WHEN EXPOSED TO WATER OR CORROSIVE MATERIALS, OR IF IT IS CAPABLE OF DETONATION OR EXPLOSION WHEN EXPOSED TO HEAT OR A FLAME. ONE EXAMPLE OF SUCH WASTE WOULD BY WASTE GUNPOWDER.
Waste code: Waste name:	D008 LEAD
Waste code: Waste name:	D009 MERCURY
Waste code: Waste name:	F006 WASTEWATER TREATMENT SLUDGES FROM ELECTROPLATING OPERATIONS EXCEPT FROM THE FOLLOWING PROCESSES: (1) SULFURIC ACID ANODIZING OF ALUMINUM; (2) TIN PLATING ON CARBON STEEL; (3) ZINC PLATING (SEGREGATED BASIS) ON CARBON STEEL; (4) ALUMINUM OR ZINC-ALUMINUM PLATING ON CARBON STEEL; (5) CLEANING/STRIPPING ASSOCIATED WITH TIN, ZINC AND ALUMINUM PLATING ON CARBON STEEL; AND (6) CHEMICAL ETCHING AND MILLING OF ALUMINUM.
Waste code: Waste name:	D001 IGNITABLE HAZARDOUS WASTES ARE THOSE WASTES WHICH HAVE A FLASHPOINT OF LESS THAN 140 DEGREES FAHRENHEIT AS DETERMINED BY A PENSKY-MARTENS CLOSED CUP FLASH POINT TESTER. ANOTHER METHOD OF DETERMINING THE FLASH POINT OF A WASTE IS TO REVIEW THE MATERIAL SAFETY DATA SHEET, WHICH CAN BE OBTAINED FROM THE MANUFACTURER OR DISTRIBUTOR OF THE MATERIAL. LACQUER THINNER IS AN EXAMPLE OF A COMMONLY USED SOLVENT WHICH WOULD BE CONSIDERED AS IGNITABLE HAZARDOUS WASTE.
Waste code: Waste name:	D002 A WASTE WHICH HAS A PH OF LESS THAN 2 OR GREATER THAN 12.5 IS CONSIDERED TO BE A CORROSIVE HAZARDOUS WASTE. SODIUM HYDROXIDE, A CAUSTIC SOLUTION WITH A HIGH PH, IS OFTEN USED BY INDUSTRIES TO CLEAN OR DEGREASE PARTS. HYDROCHLORIC ACID, A SOLUTION WITH A LOW PH, IS USED BY MANY INDUSTRIES TO CLEAN METAL PARTS PRIOR TO PAINTING. WHEN THESE CAUSTIC OR ACID SOLUTIONS BECOME CONTAMINATED AND MUST BE DISPOSED, THE WASTE WOULD BE A CORROSIVE HAZARDOUS WASTE.
Waste code: Waste name:	F003 THE FOLLOWING SPENT NON-HALOGENATED SOLVENTS: XYLENE, ACETONE, ETHYL ACETATE, ETHYL BENZENE, ETHYL ETHER, METHYL ISOBUTYL KETONE, N-BUTYL ALCOHOL, CYCLOHEXANONE, AND METHANOL; ALL SPENT SOLVENT MIXTURES/BLENDS CONTAINING, BEFORE USE, ONLY THE ABOVE SPENT NON-HALOGENATED SOLVENTS; AND ALL SPENT SOLVENT MIXTURES/BLENDS CONTAINING, BEFORE USE, ONE OR MORE OF THE ABOVE NON-HALOGENATED SOLVENTS, AND, A TOTAL OF TEN PERCENT OR MORE (BY VOLUME) OF ONE OR MORE OF THOSE SOLVENTS LISTED IN F001, F002, F004, AND F005, AND STILL BOTTOMS FROM THE RECOVERY OF THESE SPENT SOLVENTS AND SPENT SOLVENT MIXTURES.

Date achieved compliance:

07/30/2007

MAP FINDINGS

Database(s)

EDR ID Number EPA ID Number

2011
2011
D001 IGNITABLE HAZARDOUS WASTES ARE THOSE WASTES WHICH HAVE A FLASHPOINT O LESS THAN 140 DEGREES FAHRENHEIT AS DETERMINED BY A PENSKY-MARTENS CLOSED CUP FLASH POINT TESTER. ANOTHER METHOD OF DETERMINING THE FLASH POINT OF A WASTE IS TO REVIEW THE MATERIAL SAFETY DATA SHEET, WHICH CAN BE OBTAINED FROM THE MANUFACTURER OR DISTRIBUTOR OF THE MATERIAL. LACQUER THINNER IS AN EXAMPLE OF A COMMONLY USED SOLVENT WHICH WOULD BE CONSIDERED AS IGNITABLE HAZARDOUS WASTE. 139210
D002 A WASTE WHICH HAS A PH OF LESS THAN 2 OR GREATER THAN 12.5 IS CONSIDERED TO BE A CORROSIVE HAZARDOUS WASTE. SODIUM HYDROXIDE, A CAUSTIC SOLUTION WITH A HIGH PH, IS OFTEN USED BY INDUSTRIES TO CLEAN OR DEGREASE PARTS. HYDROCHLORIC ACID, A SOLUTION WITH A LOW PH, IS USED BY MANY INDUSTRIES TO CLEAN METAL PARTS PRIOR TO PAINTING. WHEN THESE CAUSTIC OR ACID SOLUTIONS BECOME CONTAMINATED AND MUST BE DISPOSED, THE WASTE WOULD BE A CORROSIVE HAZARDOUS WASTE.
64080
D003 A MATERIAL IS CONSIDERED TO BE A REACTIVE HAZARDOUS WASTE IF IT IS NORMALLY UNSTABLE, REACTS VIOLENTLY WITH WATER, GENERATES TOXIC GASES WHEN EXPOSED TO WATER OR CORROSIVE MATERIALS, OR IF IT IS CAPABLE OF DETONATION OR EXPLOSION WHEN EXPOSED TO HEAT OR A FLAME. ONE EXAMPLE
OF SUCH WASTE WOULD BY WASTE GUNPOWDER. 978
D008
LEAD
1540
D009
MERCURY
4
F006
WASTEWATER TREATMENT SLUDGES FROM ELECTROPLATING OPERATIONS EXCEP FROM THE FOLLOWING PROCESSES: (1) SULFURIC ACID ANODIZING OF ALUMINUM; (2) TIN PLATING ON CARBON STEEL; (3) ZINC PLATING (SEGREGATED BASIS) ON CARBON STEEL; (4) ALUMINUM OR ZINC-ALUMINUM PLATING ON CARBON STEEL; (5) CLEANING/STRIPPING ASSOCIATED WITH TIN, ZINC AND ALUMINUM PLATING ON CARBON STEEL; AND (6) CHEMICAL ETCHING AND MILLING OF

Database(s)

EDR ID Number EPA ID Number

1000289280

## BERGQUIST CO (Continued)

Violation lead agency: Enforcement action: Enforcement action date: Enf. disposition status: Enf. disp. status date: Enforcement lead agency: Proposed penalty amount: Final penalty amount: Paid penalty amount:	State NOTICE OF NONCOMPLIANCE LETTER 06/15/2007 Not reported Not reported State Not reported Not reported Not reported Not reported	
Regulation violated: Area of violation: Date violation determined: Date achieved compliance: Violation lead agency: Enforcement action: Enforcement action date: Enf. disposition status: Enf. disp. status date: Enforcement lead agency: Proposed penalty amount: Final penalty amount: Paid penalty amount:	Not reported Generators - General 09/02/1999 01/23/2001 State NOTICE OF NONCOMPLIANCE LETTER 09/20/1999 Not reported Not reported State Not reported Not reported Not reported Not reported	
Evaluation Action Summary: Evaluation date:	04/05/2011	
Evaluation:	FOCUSED COMPLIANCE INSPECTION	
Area of violation: Date achieved compliance:	Not reported Not reported	
Evaluation lead agency:	State	
Evaluation date: Evaluation: Area of violation: Date achieved compliance: Evaluation lead agency:	04/05/2011 COMPLIANCE EVALUATION INSPECTION ON-SITE Not reported Not reported State	
Evaluation date:	05/23/2007	
Evaluation:	COMPLIANCE EVALUATION INSPECTION ON-SITE	
Area of violation:	Generators - Pre-transport	
Date achieved compliance:	07/30/2007	
Evaluation lead agency:	State	
Evaluation date:	09/02/1999	
Evaluation:	COMPLIANCE EVALUATION INSPECTION ON-SITE	
Area of violation: Date achieved compliance:	Generators - General 01/23/2001	
Evaluation lead agency:	State	
FINDS:		
Registry ID:	110000420777	
Environmental Interest/Information System		

WI-ESR (Wisconsin - Environmental System Registry) is a database that contains core information about facilities, organizations, and people related to Wisconsin's DNR (Department of Natural Resources).

Database(s)

EDR ID Number EPA ID Number

#### **BERGQUIST CO (Continued)**

AFS (Aerometric Information Retrieval System (AIRS) Facility Subsystem) replaces the former Compliance Data System (CDS), the National Emission Data System (NEDS), and the Storage and Retrieval of Aerometric Data (SAROAD). AIRS is the national repository for information concerning airborne pollution in the United States. AFS is used to track emissions and compliance data from industrial plants. AFS data are utilized by states to prepare State Implementation Plans to comply with regulatory programs and by EPA as an input for the estimation of total national emissions. AFS is undergoing a major redesign to support facility operating permits required under Title V of the Clean Air Act.

The NEI (National Emissions Inventory) database contains information on stationary and mobile sources that emit criteria air pollutants and their precursors, as well as hazardous air pollutants (HAPs).

US EPA TRIS (Toxics Release Inventory System) contains information from facilities on the amounts of over 300 listed toxic chemicals that these facilities release directly to air, water, land, or that are transported off-site.

RCRAInfo is a national information system that supports the Resource Conservation and Recovery Act (RCRA) program through the tracking of events and activities related to facilities that generate, transport, and treat, store, or dispose of hazardous waste. RCRAInfo allows RCRA program staff to track the notification, permit, compliance, and corrective action activities required under RCRA.

HAZARDOUS WASTE BIENNIAL REPORTER

#### CRITERIA AND HAZARDOUS AIR POLLUTANT INVENTORY

#### NPDES:

Permit No:	648038160
Permitte Name:	The Bergquist Company
FID:	18202
FIN:	S049158
Mailing Address1:	1600 Orrin Road
Mailing Address2:	Not reported
Mailing City/State/Zip:	Prescott, WI 54021
DNR Region:	WC

#### WI MANIFEST:

Year:	10
EPA ID:	WID982211062
FID:	648038160
ACT Code:	203
ACT Status:	1
ACT Code 1:	Not reported
ACT Name:	Not reported
Contact First Name:	Not reported
Contact Last Name:	Not reported
Contact Title:	Not reported
Contact Address:	Not reported
Contact State:	Not reported

Database(s)

EDR ID Number EPA ID Number

	a)
Contact City:	Not reported
Contact Zip:	Not reported
Contact Telephone:	Not reported
Contact Extention:	Not reported
Contact Email Address:	
	Not reported
Shipped:	-
Year:	Not reported
Manifest DOC ID:	Not reported
Copy Type:	Not reported
Gen EPA ID:	Not reported
Gen Date:	Not reported
TSD Date:	Not reported
TSD EPA ID:	Not reported
GEN Copy Revd Date:	Not reported
TSG Copy Revd Date:	Not reported
Transport:	_
Year:	Not reported
Manifest Doc ID:	•
	Not reported
Transporter EPA ID:	Not reported
Transport Order Num:	Not reported
Transport Date:	Not reported
Waste:	
Year:	Not reported
	Not reported
Manifest DOC ID:	Not reported
Waste Page No:	Not reported
Waste Line No:	Not reported
Waste Code:	Not reported
Waste Amount:	Not reported
Unit of Measure:	Not reported
Waste LBS:	Not reported
Year:	10
EPA ID:	WID982211062
FID:	648038160
ACT Code:	201
ACT Status:	A
ACT Code 1:	201
ACT Name:	HW Generator - Large
Contact First Name:	CHRIS
Contact Last Name:	VESPERMAN
Contact Title:	PROCESS ENGINEER
Contact Address:	1600 ORRIN RD
Contact State:	WI
Contact City:	PRESCOTT
Contact Zip:	54021
Contact Telephone:	7152625898
Contact Extention:	7272
	chrisv@bergquistcompany.com
Shipped:	-
	- Not reported
Year:	Not reported
Manifest DOC ID:	Not reported
Copy Type:	Not reported
Gen EPA ID:	Not reported
Gen Date:	Not reported

Database(s)

EDR ID Number EPA ID Number

## **BERGQUIST CO (Continued)**

TSD Date:	Not reported
TSD EPA ID:	Not reported
GEN Copy Revd Date:	Not reported
TSG Copy Revd Date:	Not reported
Transport:	-
Year:	Not reported
Manifest Doc ID:	Not reported
Transporter EPA ID:	Not reported
Transport Order Num:	Not reported
Transport Date:	Not reported
Waste: Year: Manifest DOC ID: Waste Page No: Waste Line No: Waste Line No: Waste Code: Waste Amount: Unit of Measure: Waste LBS:	Not reported Not reported Not reported Not reported Not reported Not reported Not reported Not reported
Year: EPA ID: FID: ACT Code: ACT Status: ACT Code 1: ACT Name: Contact First Name: Contact Last Name: Contact Last Name: Contact Address: Contact Address: Contact State: Contact State: Contact City: Contact Zip: Contact Telephone: Contact Extention: Contact Extention: Contact Extention: Contact Extention: Contact Extention: Contact Email Address: Shipped: Year: Manifest DOC ID: Copy Type: Gen EPA ID: Gen Date: TSD Date: TSD EPA ID: GEN Copy Revd Date: TSG Copy Revd Date:	09 WID982211062 648038160 203 I Not reported Not reported
Transport:	-
Year:	Not reported
Manifest Doc ID:	Not reported
Transporter EPA ID:	Not reported
Transport Order Num:	Not reported
Transport Date:	Not reported

Database(s)

EDR ID Number EPA ID Number

#### **BERGQUIST CO (Continued)**

Waste: Year: Not reported Manifest DOC ID: Not reported Waste Page No: Not reported Waste Line No: Not reported Not reported Waste Code: Waste Amount: Not reported Unit of Measure: Not reported Waste LBS: Not reported Year: 09 EPA ID: WID982211062 FID: 648038160 ACT Code: 201 ACT Status: А ACT Code 1: 201 ACT Name: HW Generator - Large Contact First Name: CHRIS VESPERMAN Contact Last Name: PROCESS ENGINEER Contact Title: 1600 ORRIN RD Contact Address: Contact State: WI PRESCOTT Contact City: Contact Zip: 54021 Contact Telephone: 7152625898 Contact Extention: 7272 Contact Email Address: chrisv@bergquistcompany.com Shipped: Not reported Year: Manifest DOC ID: Not reported Copy Type: Not reported Gen EPA ID: Not reported Gen Date: Not reported TSD Date: Not reported TSD EPA ID: Not reported GEN Copy Revd Date: Not reported TSG Copy Revd Date: Not reported Transport: Not reported Year: Manifest Doc ID: Not reported Transporter EPA ID: Not reported Transport Order Num: Not reported Transport Date: Not reported Waste: Year: Not reported Manifest DOC ID: Not reported Waste Page No: Not reported Waste Line No: Not reported Not reported Waste Code: Waste Amount: Not reported Unit of Measure: Not reported Waste LBS: Not reported

Database(s)

EDR ID Number EPA ID Number

Year: EPA ID: FID: ACT Code: ACT Status: ACT Code 1: ACT Name: Contact First Name: Contact Title: Contact Title: Contact Address: Contact Address: Contact State: Contact State: Contact City: Contact Zip: Contact Telephone: Contact Extention: Contact Extention: Contact Extention: Contact Extention: Contact Email Address: Shipped: Year: Manifest DOC ID: Copy Type: Gen EPA ID: Gen Date: TSD Date: TSD EPA ID: GEN Copy Revd Date: TSG Copy Revd Date:	08 WID982211062 648038160 203 I Not reported Not reported
Transport:	-
Year:	Not reported
Manifest Doc ID:	Not reported
Transporter EPA ID:	Not reported
Transport Order Num:	Not reported
Transport Date:	Not reported
Waste: Year: Manifest DOC ID: Waste Page No: Waste Line No: Waste Code: Waste Code: Waste Amount: Unit of Measure: Waste LBS:	Not reported Not reported Not reported Not reported Not reported Not reported Not reported
Year:	08
EPA ID:	WID982211062
FID:	648038160
ACT Code:	201
ACT Status:	A
ACT Code 1:	201
ACT Name:	HW Generator - Large
Contact First Name:	CHRIS
Contact Last Name:	VESPERMAN
Contact Title:	PROCESS ENGINEER
Contact Address:	1600 ORRIN RD

Database(s)

EDR ID Number EPA ID Number

## BERGQUIST CO (Continued)

Contact State:	WI
Contact City: Contact Zip:	PRESCOTT 54021
Contact Telephone:	7152625898
Contact Extention:	7272
	chrisv@bergquistcompany.com
Shipped:	-
Year:	Not reported
Manifest DOC ID:	Not reported
Copy Type:	Not reported
Gen EPA ID:	Not reported
Gen Date:	Not reported
TSD Date:	Not reported
TSD EPA ID:	Not reported
GEN Copy Revd Date: TSG Copy Revd Date:	Not reported Not reported
	Not reported
Transport:	-
Year:	Not reported
Manifest Doc ID:	Not reported
Transporter EPA ID:	Not reported
Transport Order Num:	Not reported
Transport Date:	Not reported
Waste:	Not you a stand
Year: Manifest DOC ID:	Not reported Not reported
Waste Page No:	Not reported
Waste Line No:	Not reported
Waste Code:	Not reported
Waste Amount:	Not reported
Unit of Measure:	Not reported
Waste LBS:	Not reported
Year:	07
EPA ID:	WID982211062
FID:	648038160
ACT Code:	201
ACT Status:	A
ACT Code 1:	201
ACT Name: Contact First Name:	HW Generator - Large GREG
Contact Last Name:	STEINACKER
Contact Title:	FAC MGR
Contact Address:	1600 ORRIN RD
Contact State:	WI
Contact City:	PRESCOTT
Contact Zip:	54021
Contact Telephone:	7152625898
Contact Extention:	7314
	gregst@bergquistcompany.com
Shipped: Year:	- Not reported
Manifest DOC ID:	Not reported
Copy Type:	Not reported
Gen EPA ID:	Not reported

Database(s)

EDR ID Number EPA ID Number

## **BERGQUIST CO (Continued)**

Gen Date: TSD Date: TSD EPA ID: GEN Copy Revd Date: TSG Copy Revd Date:	Not reported Not reported Not reported Not reported Not reported
Transport: Year: Manifest Doc ID: Transporter EPA ID: Transport Order Num: Transport Date:	- Not reported Not reported Not reported Not reported Not reported
Waste: Year: Manifest DOC ID: Waste Page No: Waste Line No: Waste Code: Waste Code: Waste Amount: Unit of Measure: Waste LBS:	Not reported Not reported Not reported Not reported Not reported Not reported Not reported
Year: EPA ID: FID: ACT Code: ACT Status: ACT Code 1: ACT Name: Contact First Name: Contact First Name: Contact Title: Contact Address: Contact Address: Contact State: Contact State: Contact City: Contact City: Contact Telephone: Contact Extention: Contact Exte	07 WID982211062 648038160 203 I 0 Not reported Not reported
Transport: Year: Manifest Doc ID: Transporter EPA ID: Transport Order Num:	Not reported Not reported Not reported Not reported

Database(s)

EDR ID Number EPA ID Number

## BERGQUIST CO (Continued)

ERGQUIST CO (Continue	u)
Transport Date:	Not reported
Waste:	
Year:	Not reported
	Not reported
Manifest DOC ID:	Not reported
Waste Page No:	Not reported
Waste Line No:	Not reported
Waste Code:	Not reported
Waste Amount:	Not reported
Unit of Measure:	Not reported
Waste LBS:	Not reported
Year:	06
EPA ID:	WID982211062
FID:	648038160
ACT Code:	201
ACT Status:	A
ACT Code 1:	201
ACT Name:	HW Generator - Large
Contact First Name:	GREG
Contact Last Name:	STEINACKER
Contact Title:	FAC MGR
Contact Address:	1600 ORRIN RD
Contact State:	WI
Contact City:	PRESCOTT
Contact Zip:	54021
Contact Telephone:	7152625898
Contact Extention:	7314
Contact Email Address:	
	gregst@bergquistcompany.com
Shipped: Year:	- Not reported
	Not reported
Manifest DOC ID:	Not reported
Copy Type:	Not reported
Gen EPA ID:	Not reported
Gen Date:	Not reported
TSD Date:	Not reported
TSD EPA ID:	Not reported
GEN Copy Revd Date:	Not reported
TSG Copy Revd Date:	Not reported
Transport:	-
Year:	Not reported
Manifest Doc ID:	Not reported
Transporter EPA ID:	Not reported
Transport Order Num:	Not reported
Transport Date:	Not reported
Waste:	
Year:	Not reported
Manifest DOC ID:	Not reported
Waste Page No:	Not reported
Waste Line No:	Not reported
Waste Code:	Not reported
Waste Amount:	Not reported
Unit of Measure:	Not reported

Database(s)

EDR ID Number EPA ID Number

## **BERGQUIST CO (Continued)**

Waste LBS:	Not reported
Year: EPA ID: FID: ACT Code: ACT Status:	06 WID982211062 648038160 203
ACT Code 1:	Not reported
ACT Name:	Not reported
Contact First Name:	Not reported
Contact Last Name:	Not reported
Contact Title:	Not reported
Contact Address:	Not reported
Contact State:	Not reported
Contact City:	Not reported
Contact Zip:	Not reported
Contact Telephone:	Not reported
Contact Extention:	Not reported
Contact Email Address:	Not reported
Shipped:	-
Year:	Not reported
Manifest DOC ID: Copy Type: Gen EPA ID:	Not reported Not reported
Gen Date: TSD Date:	Not reported Not reported Not reported
TSD EPA ID:	Not reported
GEN Copy Revd Date:	Not reported
TSG Copy Revd Date:	Not reported
Transport:	-
Year:	Not reported
Manifest Doc ID:	Not reported
Transporter EPA ID:	Not reported
Transport Order Num:	Not reported
Transport Date: Waste:	Not reported
Year:	Not reported
Manifest DOC ID:	Not reported
Waste Page No:	Not reported
Waste Line No:	Not reported
Waste Code:	Not reported
Waste Amount:	Not reported
Unit of Measure:	Not reported
Waste LBS:	Not reported
Year:	05
EPA ID:	WID982211062
FID:	648038160
ACT Code:	201
ACT Status:	A
ACT Code 1:	201
ACT Name:	HW Generator - Large
Contact First Name:	GREG

Database(s)

EDR ID Number EPA ID Number

## **BERGQUIST CO (Continued)**

	)
Contact Last Name:	STEINACKER
Contact Title:	Not reported
Contact Address:	1600 ORRIN RD
Contact State:	WI
Contact City:	PRESCOTT
•	
Contact Zip:	54021
Contact Telephone:	8009507956
Contact Extention:	7314
Contact Email Address:	gregst@bergquistcompany.com
Shipped:	-
Year:	Not reported
Manifest DOC ID:	Not reported
Сору Туре:	Not reported
Gen EPA ID:	Not reported
Gen Date:	Not reported
TSD Date:	•
	Not reported
TSD EPA ID:	Not reported
GEN Copy Revd Date:	Not reported
TSG Copy Revd Date:	Not reported
Transport:	-
Year:	Not reported
Manifest Doc ID:	Not reported
Transporter EPA ID:	Not reported
Transport Order Num:	Not reported
Transport Date:	Not reported
Transport Date.	Not reported
Waste:	
Year:	Not reported
Manifest DOC ID:	Not reported
Waste Page No:	Not reported
Waste Line No:	Not reported
Waste Code:	Not reported
Waste Amount:	
	Not reported
Unit of Measure:	Not reported
Waste LBS:	Not reported
Maan	05
Year:	05
EPA ID:	WID982211062
FID:	648038160
ACT Code:	203
ACT Status:	1
ACT Code 1:	0
ACT Name:	Not reported
Contact First Name:	Not reported
Contact Last Name:	Not reported
Contact Title:	Not reported
Contact Address:	Not reported
Contact State:	•
	Not reported
Contact City:	Not reported
Contact Zip:	0
Contact Telephone:	0
Contact Extention:	Not reported
Contact Email Address:	Not reported
Shipped:	-
Year:	Not reported

Database(s)

EDR ID Number EPA ID Number

## BERGQUIST CO (Continued)

	•
Manifest DOC ID:	Not reported
Copy Type:	Not reported
Gen EPA ID:	Not reported
Gen Date:	
	Not reported
TSD Date:	Not reported
TSD EPA ID:	Not reported
GEN Copy Revd Date:	Not reported
TSG Copy Revd Date:	Not reported
Transport:	-
Year:	Not reported
Manifest Doc ID:	Not reported
	Not reported
Transporter EPA ID:	
Transport Order Num:	Not reported
Transport Date:	Not reported
Waste:	
Year:	Not reported
Manifest DOC ID:	Not reported
Waste Page No:	Not reported
Waste Line No:	Not reported
Waste Code:	Not reported
Waste Amount:	Not reported
Unit of Measure:	Not reported
Waste LBS:	Not reported
	notroponou
Veer	04
Year:	-
EPA ID:	
	WID982211062
FID:	648038160
FID: ACT Code:	
FID:	648038160
FID: ACT Code:	648038160 203
FID: ACT Code: ACT Status: ACT Code 1:	648038160 203 I Not reported
FID: ACT Code: ACT Status: ACT Code 1: ACT Name:	648038160 203 I Not reported Not reported
FID: ACT Code: ACT Status: ACT Code 1: ACT Name: Contact First Name:	648038160 203 I Not reported Not reported Not reported
FID: ACT Code: ACT Status: ACT Code 1: ACT Name: Contact First Name: Contact Last Name:	648038160 203 I Not reported Not reported Not reported Not reported
FID: ACT Code: ACT Status: ACT Code 1: ACT Name: Contact First Name: Contact Last Name: Contact Title:	648038160 203 I Not reported Not reported Not reported Not reported Not reported
FID: ACT Code: ACT Status: ACT Code 1: ACT Name: Contact First Name: Contact Last Name: Contact Title: Contact Address:	648038160 203 I Not reported Not reported Not reported Not reported Not reported Not reported
FID: ACT Code: ACT Status: ACT Code 1: ACT Name: Contact First Name: Contact Last Name: Contact Title: Contact Title: Contact Address: Contact State:	648038160 203 I Not reported Not reported Not reported Not reported Not reported Not reported Not reported
FID: ACT Code: ACT Status: ACT Code 1: ACT Name: Contact First Name: Contact Last Name: Contact Title: Contact Title: Contact Address: Contact State: Contact City:	648038160 203 I Not reported Not reported Not reported Not reported Not reported Not reported Not reported Not reported
FID: ACT Code: ACT Status: ACT Code 1: ACT Name: Contact First Name: Contact Last Name: Contact Title: Contact Title: Contact Address: Contact State: Contact City: Contact Zip:	648038160 203 I Not reported Not reported Not reported Not reported Not reported Not reported Not reported Not reported Not reported Not reported
FID: ACT Code: ACT Status: ACT Code 1: ACT Name: Contact First Name: Contact Last Name: Contact Title: Contact Title: Contact Address: Contact State: Contact State: Contact City: Contact Zip: Contact Telephone:	648038160 203 I Not reported Not reported
FID: ACT Code: ACT Status: ACT Code 1: ACT Name: Contact First Name: Contact Last Name: Contact Title: Contact Title: Contact Address: Contact State: Contact City: Contact Zip:	648038160 203 I Not reported Not reported Not reported Not reported Not reported Not reported Not reported Not reported Not reported Not reported
FID: ACT Code: ACT Status: ACT Code 1: ACT Name: Contact First Name: Contact Last Name: Contact Title: Contact Title: Contact Address: Contact State: Contact State: Contact City: Contact Zip: Contact Telephone:	648038160 203 I Not reported Not reported
FID: ACT Code: ACT Status: ACT Code 1: ACT Name: Contact First Name: Contact Last Name: Contact Title: Contact Title: Contact Address: Contact State: Contact State: Contact City: Contact Zip: Contact Telephone: Contact Extention: Contact Extention:	648038160 203 I Not reported Not reported
FID: ACT Code: ACT Status: ACT Code 1: ACT Name: Contact First Name: Contact Last Name: Contact Title: Contact Title: Contact Address: Contact State: Contact State: Contact City: Contact Zip: Contact Telephone: Contact Extention:	648038160 203 I Not reported Not reported
FID: ACT Code: ACT Status: ACT Code 1: ACT Name: Contact First Name: Contact Last Name: Contact Title: Contact Address: Contact State: Contact State: Contact City: Contact City: Contact Zip: Contact Telephone: Contact Extention: Contact Extention: Contact Email Address: Shipped: Year:	648038160 203 I Not reported Not reported
FID: ACT Code: ACT Status: ACT Code 1: ACT Name: Contact First Name: Contact Last Name: Contact Title: Contact Address: Contact State: Contact State: Contact City: Contact City: Contact Zip: Contact Telephone: Contact Extention: Contact Extention: Contact Email Address: Shipped: Year: Manifest DOC ID:	648038160 203 I Not reported Not reported
FID: ACT Code: ACT Status: ACT Code 1: ACT Name: Contact First Name: Contact Last Name: Contact Title: Contact Address: Contact State: Contact State: Contact City: Contact City: Contact Zip: Contact Telephone: Contact Extention: Contact Extention: Contact Extention: Contact Email Address: Shipped: Year: Manifest DOC ID: Copy Type:	648038160 203 I Not reported Not reported
FID: ACT Code: ACT Status: ACT Code 1: ACT Name: Contact First Name: Contact Title: Contact Address: Contact State: Contact State: Contact City: Contact City: Contact Zip: Contact Telephone: Contact Extention: Contact Extention: Contact Extention: Contact Email Address: Shipped: Year: Manifest DOC ID: Copy Type: Gen EPA ID:	648038160 203 I Not reported Not reported
FID: ACT Code: ACT Status: ACT Code 1: ACT Name: Contact First Name: Contact Title: Contact Address: Contact Address: Contact State: Contact City: Contact City: Contact Zip: Contact Telephone: Contact Extention: Contact Extention: Contact Extention: Contact Extention: Contact Email Address: Shipped: Year: Manifest DOC ID: Copy Type: Gen EPA ID: Gen Date:	648038160 203 I Not reported Not reported
FID: ACT Code: ACT Status: ACT Code 1: ACT Name: Contact First Name: Contact Title: Contact Address: Contact Address: Contact State: Contact City: Contact City: Contact Zip: Contact Telephone: Contact Extention: Contact Ex	648038160 203 I Not reported Not reported
FID: ACT Code: ACT Status: ACT Code 1: ACT Name: Contact First Name: Contact Title: Contact Address: Contact State: Contact State: Contact City: Contact City: Contact Zip: Contact Telephone: Contact Extention: Contact Exte	648038160 203 I Not reported Not reported
FID: ACT Code: ACT Status: ACT Code 1: ACT Name: Contact First Name: Contact Title: Contact Address: Contact Address: Contact State: Contact State: Contact City: Contact Zip: Contact Telephone: Contact Extention: Contact E	648038160 203 I Not reported Not reported
FID: ACT Code: ACT Status: ACT Code 1: ACT Name: Contact First Name: Contact Title: Contact Address: Contact State: Contact State: Contact City: Contact City: Contact Zip: Contact Telephone: Contact Extention: Contact Exte	648038160 203 I Not reported Not reported
FID: ACT Code: ACT Status: ACT Code 1: ACT Name: Contact First Name: Contact Title: Contact Address: Contact Address: Contact State: Contact State: Contact City: Contact Zip: Contact Telephone: Contact Extention: Contact E	648038160 203 I Not reported Not reported
FID: ACT Code: ACT Status: ACT Code 1: ACT Name: Contact First Name: Contact Title: Contact Address: Contact Address: Contact State: Contact State: Contact City: Contact Zip: Contact Telephone: Contact Extention: Contact E	648038160 203 I Not reported Not reported
FID: ACT Code: ACT Status: ACT Code 1: ACT Name: Contact First Name: Contact First Name: Contact Last Name: Contact Address: Contact State: Contact State: Contact City: Contact City: Contact Zip: Contact Telephone: Contact Extention: Contact	648038160 203 I Not reported Not reported

Database(s)

EDR ID Number EPA ID Number

## **BERGQUIST CO (Continued)**

ERGQUIST CO (Continue	u)
Manifest Doc ID:	Not reported
Transporter EPA ID:	Not reported
Transport Order Num:	-
	Not reported
Transport Date:	Not reported
Waste:	Net we we set a d
Year:	Not reported
Manifest DOC ID:	Not reported
Waste Page No:	Not reported
Waste Line No:	Not reported
Waste Code:	Not reported
Waste Amount:	Not reported
Unit of Measure:	Not reported
Waste LBS:	Not reported
Maaa	24
Year:	04
EPA ID:	WID982211062
FID:	648038160
ACT Code:	201
ACT Status:	A
ACT Code 1:	201
ACT Name:	HW Generator - Large
Contact First Name:	GREG
Contact Last Name:	STEINACKER
Contact Title:	Not reported
Contact Address:	1600 ORRIN RD
Contact State:	WI
Contact City:	PRESCOTT
Contact Zip:	54021
•	
Contact Telephone:	8009507956
Contact Extention:	7314
Contact Email Address:	gregst@bergquistcompany.com
Shipped:	-
Year:	Not reported
Manifest DOC ID:	Not reported
Copy Type:	Not reported
Gen EPA ID:	Not reported
Gen Date:	Not reported
TSD Date:	Not reported
TSD EPA ID:	Not reported
GEN Copy Revd Date:	Not reported
TSG Copy Revd Date:	Not reported
Tanana	
Transport:	- Native restant
Year:	Not reported
Manifest Doc ID:	Not reported
Transporter EPA ID:	Not reported
Transport Order Num:	Not reported
Transport Date:	Not reported
Waste:	Not reported
Year:	Not reported
Manifest DOC ID:	Not reported
Waste Page No:	Not reported
Waste Line No:	Not reported

Database(s)

EDR ID Number EPA ID Number

# BERGQUIST CO (Continued)

Waste Code:	Not reported
Waste Amount:	Not reported
Unit of Measure:	Not reported
Waste LBS:	Not reported

WI Spills:         Site Id:       1233100         Detail Seq No:       523847         Activity Type:       SPILL         Activity Type:       SPILL         Activity Name:       BERQUIST CO         Activity Display Number:       0448523847         Activity Detail Address:       NONE         Activity Comments:       Not reported         Region Name:       WEST CNTRL         Facility ID:       648038160         Start Date:       09/10/2003         Last Action:       09/10/2003         Status:       CLOSED         Jurisdiction:       DNR RR         Act Code:       350         Owner Addr:       18930 W 78TH ST         Owner Addr:       18930 W 78TH ST         Owner City, SLZip:       CHANNHASSEN, MN 55317         Dept Of Commerce Number:       NONE         Code:       UNKNOWN         Acres:       UNKNOWN         Acres:       UNKNOWN         Acres:       UNKNOWN         Acres:       UNKNOWN         Acres:       No         Pept Of Commerce Tracking:       No         Pept Of Commerce Tracking:       No         Pept Of Commerce Tracking:					
Site Id:       1233100         Detail Seq No:       523847         Activity Type:       SPILL         Activity Name:       BERQUIST CO         Activity Display Number:       0448523847         Activity Display Number:       04448523847         Activity Detail Address:       NONE         Activity Detail Address:       NONE         Activity Comments:       Not reported         Region Name:       WEST CNTRL         Facity ID:       648038160         Statu Date:       09/10/2003         Last Action:       09/10/2003         Last Action:       D9/10/2003         Last Action:       D9/10/2003         Jurisdiction:       DNR RR         Act Code:       350         Owner Addr:       18930 W 78TH ST         Owner Addr:       NONE         Comm Occurrence Id:       NONE         Comm Cocurrence Id:       NONE         Comm Cocurrence Id:       NONE         Comm Cocurrence Id:       NONE         Pap NPL Site?:       No         No Pept Of Commerce Tracking:       No         No Pept Of Commerce Tracking:       No         Dycleaner?:       No         No Pept Of Commerce T					
Detail Seq No:       523847         Activity Type:       SPILL         Activity Name:       BERQUIST CO         Activity Number:       0448523847         Activity Display Number:       0448-523847         Activity Display Number:       0448-523847         Activity Comments:       NONE         Activity Comments:       Not reported         Region Name:       WEST CNTRL         Facility ID:       648038160         Start Date:       09/10/2003         Last Action:       09/10/2003         Status:       CLOSED         Jurisdiction:       DNR RR         Act Code:       350         Owmer Name:       CARL BERGQUIST         Owmer Addr:       18930 W 78TH ST         Owmer Addr:       18930 W 78TH ST         Owmer City, St, Zip:       CHANNHASSEN, MN 55317         Dept Of Commerce Number:       NONE         EPA Cerclis Id:       Not reported         Risk Code:       UNKNOWN         Acres 100:       N         EPA NPL Site?:       No         Dept Of Commerce Tracking:       No         Public Land Survey System Desc:       ? 1/4 of the ? 1/4 of Sec ?, T?N, R??         Ge Located:       N			1222100		
Activity Type:       SPILL         Activity Number:       D448523847         Activity Display Number:       0448-523847         Activity Detail Address:       NONE         Activity Comments:       Not reported         Region Name:       WEST CNTRL         Facilty ID:       648038160         Start Date:       09/10/2003         Last Action:       09/10/2003         Last Action:       09/10/2003         Last Action:       09/10/2003         Start Date:       09/10/2003         Last Action:       09/10/2003         Start Date:       09/10/2003         Jurisdiction:       DNR RR         Act Code:       350         Owner Name:       CARL BERGQUIST         Owner Addr:       18930 W 78TH ST         Owner Addr:       NONE         Corm Occurrence Id:       NONE         Corm Occurrence Id:       NONE         Corm Cocurrence Id:       NONE         Corm Cocurrence Id:       NONE         Corm Cocurrence Id:       NONE         Corent Storage Task?:       No         Dept Of Commerce Tracking:       No         Action Corrent Storage Task?:       No         Drycleaner?:<					
Activity Name:       DERQUIST CO         Activity Number:       0448523847         Activity Detail Address:       NONE         Activity Comments:       Not reported         Region Name:       WEST CNTRL         Facility ID:       648038160         Statu Stat Date:       09/10/2003         Last Action:       09/10/2003         Last Action:       09/10/2003         Status:       CLOSED         Jurisdiction:       DNR RR         Act Code:       350         Owner Name:       CAL BERGQUIST         Owner Addr:       18930 W 78TH ST         Owner City,St.Zip:       CHANNHASSEN, MN 55317         Dept Of Commerce Number:       NONE         Comm Occurrence Id:       NONE         EPA Acrecis Id:       Not reported         Risk Code:       UNKNOWN         Acres:       UNKNOWN         Acres:       No         Dept Of Commerce Tracking:       No         PEPA NPL Site?:       No         Dycleaner?	•				
Activity Number:       0448523847         Activity Display Number:       04-48-523847         Activity Detail Address:       NONE         Activity Comments:       Not reported         Region Name:       WEST CNTRL         Facilty ID:       648038160         Start Date:       09/10/2003         End Date:       09/10/2003         Last Action:       09/10/2003         Status:       CLOSED         Jurisdiction:       DNR RR         Act Code:       350         Owner Name:       CARL BERGQUIST         Owner Addr:       18930 W 78TH ST         Owner Addr:       18930 W 78TH ST         Owner City,St,Zip:       CHANNHASSEN, MN 55317         Dept Of Commerce Number:       NONE         Comm Occurrence Id:       NONE         Comm Occurrence Id:       NONE         Comm Cocurrence Id:       NONE         PA CPI Site?:       No         Pept Of Commerce Tracking:       No         Public Land Survey System Desc:       ? 1/4			-		
Activity Display Number:       04-48-523847         Activity Detail Address:       NONE         Activity Comments:       Not reported         Region Name:       WEST CNTRL         Facility ID:       648038160         Start Date:       09/10/2003         Last Action:       09/10/2003         Last Action:       09/10/2003         Last Action:       09/10/2003         Status:       CLOSED         Jurisdiction:       DNR RR         Act Code:       350         Owner Name:       CARL BERGOUIST         Owner Addr:       18930 W 78TH ST         Owner City, SLZip:       CHANNHASSEN, MN 55317         Dept Of Commerce Number:       NONE         EPA Cerclis Id:       NONE         EPA Cerclis Id:       Not reported         Risk Code:       UNKNOWN         Acres 100:       N         PEPA NPL Site?:       No         Poycleaner?:       No         Poycleaner?:       No         Poycleaner?:       No         Poycleaner?:       No         Poycleaner?:       No         Poycleaner?:       No         Public Land Survey System Desc:       ? 1/4 of the ? 1/4 of Sec ?, T	•				
Activitý Detail Áddress:       NONE         Activity Comments:       Not reported         Region Name:       WEST CNTRL         Facility ID:       648038160         Start Date:       09/10/2003         End Date:       09/10/2003         Last Action:       09/10/2003         Status:       CLOSED         Jurisdiction:       DNR RR         Act Code:       350         Owner Name:       CARL BERGQUIST         Owner Addr:       18330 W 78TH ST         Owner Addr:       18330 W 78TH ST         Owner City,St,Zip:       CHANNHASSEN, MN 55317         Dept Of Commerce Number:       NONE         EPA Cerclis Id:       Not reported         Risk Code:       UNKNOWN         Acres:       UNKNOWN         Acres:       UNKNOWN         Acres:       UNKNOWN         Above Ground Storage Tank?:       No         Above Ground Storage Tank?:       No         Public Land Survey System Desc:       ? 1/4 of the ? 1/4 of Sec ?, T?N, R??         Ge Located:       N         DNR GIS Registry View Map Layers:N       GIS Area Point Flag:         Action Date:       09/10/2003       Action Code:       5	•	lu una la na un			
Activity Comments:       Not reported         Region Name:       WEST CNTRL         Facility ID:       648038160         Start Date:       09/10/2003         End Date:       09/10/2003         Last Action:       09/10/2003         Last Action:       09/10/2003         Status:       CLOSED         Jurisdiction:       DNR RR         Act Code:       350         Owner Name:       CARL BERGQUIST         Owner Addr:       183930 W 78TH ST         Owner Addr:       NONE         Comm Occurrence Id:       NONE         Comm Occurrence Id:       NONE         EPA Cerclis Id:       Not reported         Risk Code:       UNKNOWN         Acres:       UNKNOWN         Acres:       UNKNOWN         Acres:       No         Dept Of Commerce Tracking:       No         PECFA Funds Eligible ?:       No         No       Cocated:       N         PECFA Funds Eligible ?:       No         DVCacated:       N         DNR GIS Registry View Map Layers: N       GIS Area Point Flag:         GIS Area Point Flag:       Not reported         Action Date:       09/10/2003					
Region Name:       WEST CNTRL         Facility ID:       648038160         Start Date:       09/10/2003         End Date:       09/10/2003         Last Action:       09/10/2003         Status:       CLOSED         Jurisdiction:       DNR RR         Act Code:       350         Owner Name:       CARL BERGQUIST         Owner Addr:       18330 W 78TH ST         Owner Addr:       18330 W 78TH ST         Owner City,St,Zip:       CHANNHASSEN, MN 55317         Dept Of Commerce Number:       NONE         Comm Occurrence Id:       NONE         EPA Cerclis Id:       Not reported         Risk Code:       UNKNOWN         Acres:       UNKNOWN         Acres:       UNKNOWN         Acres:       UNKNOWN         Acres:       No         Above Ground Story System Desc:       ? 1/4 of the ? 1/4 of Sec ?, T?N, R??         Ge Located:       N         DNR GIS Registry View Map Layers: N       SIS Area Point Flag:         Mot reported       Action Code:       5         Action Date:       09/10/2003       Action Code:       5         Action Date:       09/10/2003       Action Code:       11			-		
Facility ID:       648038160         Start Date:       09/10/2003         End Date:       09/10/2003         Last Action:       09/10/2003         Status Cd:       C         Status:       CLOSED         Jurisdiction:       DNR RR         Act Code:       350         Owner Name:       CARL BERGQUIST         Owner Addr:       18930 W 78TH ST         Owner Addr:       18930 W 78TH ST         Owner City, St, Zip:       CHANNHASSEN, MN 55317         Dept Of Commerce Number:       NONE         Corm Occurrence Id:       NONE         EPA Cerclis Id:       Not reported         Risk Code:       UNKNOWN         Acres:       UNKNOWN         Acres:       UNKNOWN         Acres:       UNKNOWN         Acres:       No         Dept Of Commerce Tracking:       No         PeCFA Funds Eligible ?:       No         Dycleaner?:       No         Co-contamination?:       No         Public Land Survey System Desc:       ? 1/4 of the ? 1/4 of Sec ?, T?N, R??         Geo Located:       N         DNR GIS Registry View Map Layers: N       GIS Area Point Flag:         Action Date:	,	us.	•		
Start Date:       09/10/2003         End Date:       09/10/2003         Last Action:       09/10/2003         Status Cd:       C         Status:       CLOSED         Jurisdiction:       DNR RR         Act Code:       350         Owner Name:       CARL BERGQUIST         Owner Addr:       18930 W 78TH ST         Owner Addr:       18930 W 78TH ST         Owner Commerce Number:       NONE         Comm Occurrence Id:       NONE         Comm Occurrence Id:       NONE         EPA Cerclis Id:       Not reported         Risk Code:       UNKNOWN         Acres 100:       N         EPA NPL Site?:       No         Above Ground Storage Tank?:       No         Public Land Survey System Desc:       ? 1/4 of the ? 1/4 of Sec ?, T?N, R??         Geo Located:       N         Public Land Survey System Desc:       Not reported         Action Date:       09/10/2003       Action Code:       5         Action Date:       09/10/2003       Action Code:       5         Action Date:       09/10/2003       Action Code:       11         Action Date:       09/10/2003       Action Code:       11					
End Date:09/10/2003Last Action:09/10/2003Status Cd:CStatus Cd:CStatus:CLOSEDJurisdiction:DNR RRAct Code:350Owner Name:CARL BERGQUISTOwner Addr:18930 W 78TH STOwner City,St,Zip:CHANNHASSEN, MN 55317Dept Of Commerce Number:NONEEPA Cerclis Id:Not reportedRisk Code:UNKNOWNAcres:UNKNOWNAcres:UNKNOWNAcres:UNKNOWNAcres:NoDept Of Commerce Tracking:NoPECFA Funds Eligible ?:NoAbove Ground Storage Tank?:NoDrycleaner?:NoPublic Land Survey System Desc:? 1/4 of the ? 1/4 of Sec ?, T?N, R??Geo Located:NDNR GIS Registry View Map Layers: NGIS Area Point Flag:Not reportedAction Date:09/10/2003Action Code:5Action Date:09/10/2003Action Code:11Action Date:09/10/2003Action Code:1Action Date:09/10/2003Action Date:09/10/2003<					
Last Action:       09/10/2003         Status Cd:       C         Status:       CLOSED         Jurisdiction:       DNR RR         Act Code:       350         Owner Name:       CARL BERGQUIST         Owner Addr:       18930 W 78TH ST         Owner City, St,Zip:       CHANNHASSEN, MN 55317         Dept Of Commerce Number:       NONE         Comm Occurrence Id:       NONE         Comm Occurrence Id:       NONE         Carces:       UNKNOWN         Acres:       No         Dept Of Commerce Tracking:       No         PECFA Funds Eligible ?:       No         Above Ground Storage Tank?:       No         Public Land Survey System Desc:       ? 1/4 of the ? 1/4 of Sec ?, T?N, R??         Geo Located:       N         DNR GIS Registry View Map Layers: N       GIS Area Point Flag:         Action Date:       09/10/2003       Action Code:       5 <t< td=""><td></td><td></td><td></td><td></td><td></td></t<>					
Status Cd:       C         Status:       CLOSED         Jurisdiction:       DNR RR         Act Code:       350         Owner Name:       CARL BERGQUIST         Owner Addr:       18930 W 78TH ST         Owner Addr:       18930 W 78TH ST         Owner City, St, Zip:       CHANNHASSEN, MN 55317         Dept Of Commerce Number:       NONE         Comm Occurrence Id:       NONE         Commodiation:       No         Pept Of Commerce Tracking:       No         Dept Of Commerce Tracking:       No         Dycleaner?:       No         Co-contamination?:       No         Public Land Survey System Desc:       ? 1/4 of the ? 1/4 of Sec ?, T?N, R??         Geo Located:       N <td< td=""><td></td><td></td><td></td><td></td><td></td></td<>					
Status:       CLOSED         Jurisdiction:       DNR RR         Act Code:       350         Owner Name:       CARL BERGQUIST         Owner Addr:       18930 W 78TH ST         Owner City, St,Zip:       CHANNHASSEN, MN 55317         Dept Of Commerce Number:       NONE         Comm Occurrence Id:       NONE         EPA Cerclis Id:       Not reported         Risk Code:       UNKNOWN         Acress:       UNKNOWN         Acress:       UNKNOWN         Acress:       UNKNOWN         Acress:       UNKNOWN         Acress:       No         Dept Of Commerce Tracking:       No         PECFA Funds Eligible ?:       No         Above Ground Storage Tank?:       No         Public Land Survey System Desc:       ? 1/4 of the ? 1/4 of Sec ?, T?N, R??         Geo Located:       N         DNR GIS Registry View Map Layers: N       GIS Area Point Flag:         GIS Area Point Flag:       Not reported         Action Date:       09/10/2003       Action Code:       5         Action Conts:       No further action; RP is not required to conduct NR716 investigation. NOTE: This is the ONLY action code that will close an activity.         Action Date:       09/10					
Jurisdiction:DNR RRAct Code:350Owner Name:CARL BERGQUISTOwner Addr:18930 W 78TH STOwner City, St, Zip:CHANNHASSEN, MN 55317Dept Of Commerce Number:NONEComm Occurrence Id:NONEComm Occurrence Id:NONEEPA Cerclis Id:Not reportedRisk Code:UNKNOWNAcres:UNKNOWNAcres 100:NEPA NPL Site?:NoDept Of Commerce Tracking:NoPECFA Funds Eligible ?:NoAbove Ground Storage Tank?:NoPublic Land Survey System Desc:? 1/4 of the ? 1/4 of Sec ?, T?N, R??Geo Located:NDNR GIS Registry View Map Layers: NGIS Area Point Flag:Not reportedAction Date:09/10/2003Action Date:09/10/2003Action Code:5Action Date:09/10/2003Action Date:09/10/2003Action Date:09/10/2003Action Date:09/10/2003Action Date:09/10/2003Action Code:11Action Date:09/10/2003Action Code:11Action Date:09/10/2003Action Code:11Action Date:09/10/2003Action Date:09/10/2003Action Code:11Action Date:09/10/2003Action Code:11Action Date:09/10/2003Action Code:11Action Date:09/10/2003Action Date: <td>-</td> <td></td> <td>-</td> <td></td> <td></td>	-		-		
Act Code:350Owner Name:CARL BERGQUISTOwner Addr:18930 W 78TH STOwner City, St, Zip:CHANNHASSEN, MN 55317Dept Of Commerce Number:NONEComm Occurrence Id:NONEEPA Cerclis Id:Not reportedRisk Code:UNKNOWNAcres:UNKNOWNAcres:UNKNOWNAcres:UNKNOWNAcres:NoDept Of Commerce Tracking:NoPECFA Funds Eligible ?:NoDowner?:NoPrycleaner?:NoPublic Land Survey System Desc:? 1/4 of the ? 1/4 of Sec ?, T?N, R??Geo Located:NPUBIC Registry View Map Layers: NGIS Area Point Flag:Not reportedAction Date:09/10/2003Action Desc:No treportedAction Date:09/10/2003Action Date:09/10/2003Action Date:09/10/2003Action Date:09/10/2003Action Date:09/10/2003Action Date:09/10/2003Action Date:09/10/2003 <td< td=""><td></td><td></td><td></td><td></td><td></td></td<>					
Owner Name:       CARL BERGQUIST         Owner Addr:       18930 W 78TH ST         Owner City, St, Zip:       CHANNHASSEN, MN 55317         Dept Of Commerce Number:       NONE         Comm Occurrence Id:       NONE         EPA Cerclis Id:       Not reported         Risk Code:       UNKNOWN         Acres:       No         Dept Of Commerce Tracking:       No         PECFA Funds Eligible ?:       No         Above Ground Storage Tank?:       No         Public Land Survey System Desc:       ? 1/4 of the ? 1/4 of Sec ?, T?N, R??         Geo Located:       N         PNR GIS Registry View Map Layers: N       GIS Area Point Flag:         ONR GIS Registry View Map Layers: N       GIS Area Point Flag:         Not reported       Action Code:       5         Action Date:       09/10/2003       Action Code:       5         Action Date:       09/10/2003       Action Code:       11         Action Date:       09/10/2003       Action Code: <td></td> <td></td> <td></td> <td></td> <td></td>					
Owner Addr:18930 W 78TH STOwner City, St, Zip:CHANNHASSEN, MN 55317Dept Of Commerce Number:NONEComm Occurrence Id:NONEEPA Cerclis Id:Not reportedRisk Code:UNKNOWNAcres:UNKNOWNAcres:UNKNOWNAcres:UNKNOWNAcres:NoDept Of Commerce Tracking:NoPECFA Funds Eligible ?:NoAbove Ground Storage Tank?:NoPublic Land Survey System Desc:? 1/4 of the ? 1/4 of Sec ?, T?N, R??Geo Located:NDNR GIS Registry View Map Layers: NGIS Area Point Flag:Not reportedAction Date:09/10/2003Action Code:1Action Date:09/10/2003Action Code:1Action Date:09/10/2003Action Code:1Action Date:09/10/2003Action Code:1Action Date:09/10/2003Action Code:1Action Dat					
Owner City, St, Zip:       CHANNHASSEN, MN 55317         Dept Of Commerce Number:       NONE         Comm Occurrence Id:       NONE         EPA Cercils Id:       Not reported         Risk Code:       UNKNOWN         Acress:       UNKNOWN         Acres 100:       N         EPA NPL Site?:       No         Dept Of Commerce Tracking:       No         PECFA Funds Eligible ?:       No         Above Ground Storage Tank?:       No         Drycleaner?:       No         Public Land Survey System Desc:       ? 1/4 of the ? 1/4 of Sec ?, T?N, R??         Geo Located:       N         DNR GIS Registry View Map Layers: N       GIS Area Point Flag:         OS Area Point Flag:       Not reported         Action Date:       09/10/2003       Action Code:       5         Action Name:       Spill Reported to DNR       Action Code:       11         Action Date:       09/10/2003       Action Code:       11         Action Date:       09/10/2003       Action Code:       11         Action Date:       Spill Closed       Action Code:       11         Action Date:       09/10/2003       Action Code:       1         Action Desc:       No fur					
Dept Of Commerce Number:       NONE         Comm Occurrence Id:       NONE         EPA Cercils Id:       Not reported         Risk Code:       UNKNOWN         Acres:       No         Dept Of Commerce Tracking:       No         PECFA Funds Eligible ?:       No         Above Ground Storage Tank?:       No         Pycleaner?:       No         Public Land Survey System Desc:       ? 1/4 of the ? 1/4 of Sec ?, T?N, R??         Geo Located:       N         DNR GIS Registry View Map Layers: N       GIS Area Point Flag:         Mot reported       Action Code:       5         Action Date:       09/10/2003       Action Code:       5         Action Comts:       Not reported       Action Code:       11         Action Date:       09/10/2003       Action Code:       11         Action Date:       09/10/2003       Action Code:       11         Action Date:       09/10/2003       Action Code:       11		n.		155317	
Comm Occurrence Id:NONEEPA Cerclis Id:Not reportedRisk Code:UNKNOWNAcres:UNKNOWNAcres:UNKNOWNAcres:UNKNOWNAcres:UNKNOWNAcres:UNKNOWNAcres:NoDept Of Commerce Tracking:NoPECFA Funds Eligible ?:NoAbove Ground Storage Tank?:NoDrycleaner?:NoCo-contamination?:NoPublic Land Survey System Desc:? 1/4 of the ? 1/4 of Sec ?, T?N, R??Geo Located:NDNR GIS Registry View Map Layers: NGIS Area Point Flag:Not reportedAction Date:09/10/2003Action Code:5Action Comts:Not reportedAction Date:09/10/2003Action Date:09/10/2003Action Code:11Action Date:09/10/2003Action Code:11Action Date:09/10/2003Action Date:09/10/2003Action Code:11Action Date:09/10/2003Action Date:09/10/2003Action Code:1Action Date:09/10/2003Action Code:1Action Date:09/10/2003Action Code:1Action Date:09/10/2003Action Code:1Action Date:09/10/2003Action Code:1Action Date:09/10/2003Action Code:1Action Name:Spill Incident Occurred <tr< td=""><td>•</td><td></td><td></td><td>00017</td><td></td></tr<>	•			00017	
EPA Cerclis Id:       Not reported         Risk Code:       UNKNOWN         Acres:       UNKNOWN         Acres 100:       N         EPA NPL Site?:       No         Dept Of Commerce Tracking:       No         Above Ground Storage Tank?:       No         Dycleaner?:       No         Co-contamination?:       No         Public Land Survey System Desc:       ? 1/4 of the ? 1/4 of Sec ?, T?N, R??         Geo Located:       N         DNR GIS Registry View Map Layers: N       GIS Area Point Flag:         Not reported       Action Code:       5         Action Date:       09/10/2003       Action Code:       5         Action Date:       09/10/2003       Action Code:       11         Action Date:       No further action; RP is not required to conduct NR716 investigation. NOTE: This is the ONLY action code that will close an activity.	•		-		
Risk Code:UNKNOWNAcres:UNKNOWNAcres 100:NEPA NPL Site?:NoDept Of Commerce Tracking:NoPECFA Funds Eligible ?:NoAbove Ground Storage Tank?:NoDrycleaner?:NoCo-contamination?:NoPublic Land Survey System Desc:? 1/4 of the ? 1/4 of Sec ?, T?N, R??Geo Located:NDNR GIS Registry View Map Layers: NGIS Area Point Flag:Not reportedAction Date:09/10/2003Action Code:5Action Desc:Date the DNR was notified of the Spill incident.Action Date:09/10/2003Action Date:09/10/2003Action Date:09/10/2003Action Desc:Date the DNR was notified of the Spill incident.Action Date:09/10/2003Action Date:09/10/2003Action Code:11Action Date:09/10/2003Action Desc:No further action; RP is not required to conduct NR716 investigation. NOTE: This is the ONLY action code that will close an activity.Action Date:09/10/2003Action Date:09/10/2003Action Code:1Action Date:09/10/2003Action Code:1Action Name:Spill Incident OccurredAction Name:Spill Incident OccurredAction Date:02Date the Spill loccurred or the date reported to DNR if actual date unknown.			-		
Acres:       UNKNOWN         Acres:       N         EPA NPL Site?:       No         Dept Of Commerce Tracking:       No         PECFA Funds Eligible ?:       No         Above Ground Storage Tank?:       No         Drycleaner?:       No         Co-contamination?:       No         Public Land Survey System Desc:       ? 1/4 of the ? 1/4 of Sec ?, T?N, R??         Geo Located:       N         DNR GIS Registry View Map Layers: N       GIS Area Point Flag:         GIS Area Point Flag:       Not reported         Action Date:       09/10/2003       Action Code:       5         Action Date:       09/10/2003       Action Code:       11         Action Date:       09/10/2003       Action Code:       1         Action Date:       09/10/2003       Action Code:       1         Action Date: <td></td> <td></td> <td>•</td> <td></td> <td></td>			•		
Acres 100:NEPA NPL Site?:NoDept Of Commerce Tracking:NoPECFA Funds Eligible ?:NoAbove Ground Storage Tank?:NoDrycleaner?:NoCo-contamination?:NoPublic Land Survey System Desc:? 1/4 of the ? 1/4 of Sec ?, T?N, R??Geo Located:NDNR GIS Registry View Map Layers: NGIS Area Point Flag:Not reportedAction Date:09/10/2003Action Name:Spill Reported to DNRAction Desc:Date the DNR was notified of the Spill incident.Action Conts:Not reportedAction Name:Spill ClosedAction Desc:No further action; RP is not required to conduct NR716 investigation. NOTE: This is the ONLY action code that will close an activity.Action Date:09/10/2003Action Date:09/10/2003Action Desc:No further action; RP is not required to conduct NR716 investigation. NOTE: This is the ONLY action code that will close an activity.Action Date:09/10/2003Action Date:09/10/2003Action Code:1Action Name:Spill Incident OccurredAction Name:Spill Incident OccurredAction Name:Spill Incident OccurredAction Date:09/10/2003Action Date:Dist the Spill occurred or the date reported to DNR if actual date unknown.					
EPA NPL Site?:       No         Dept Of Commerce Tracking:       No         PECFA Funds Eligible ?:       No         Above Ground Storage Tank?:       No         Drycleaner?:       No         Co-contamination?:       No         Public Land Survey System Desc:       ? 1/4 of the ? 1/4 of Sec ?, T?N, R??         Geo Located:       N         DNR GIS Registry View Map Layers: N       GIS Area Point Flag:         OS Action Date:       09/10/2003       Action Code:       5         Action Date:       09/10/2003       Action Code:       5         Action Date:       09/10/2003       Action Code:       11         Action Desc:       No further action; RP is not required to conduct NR716 investigation. NOTE: This is the ONLY action code that will close an activity.         Action Cmnts:       Not reported       Action Code:       1         Action Date:       09/10/2003       Action Code:       1         Action Date:					
Dept Of Commerce Tracking:NoPECFA Funds Eligible ?:NoAbove Ground Storage Tank?:NoDrycleaner?:NoCo-contamination?:NoPublic Land Survey System Desc:? 1/4 of the ? 1/4 of Sec ?, T?N, R??Geo Located:NDNR GIS Registry View Map Layers: NGIS Area Point Flag:Not reportedAction Date:09/10/2003Action Name:Spill Reported to DNRAction Desc:Date the DNR was notified of the Spill incident.Action Date:09/10/2003Action Date:09/10/2003Action Desc:Date the DNR was notified of the Spill incident.Action Date:09/10/2003Action Date:09/10/2003Action Code:11Action Date:09/10/2003Action Code:11Action Desc:No further action; RP is not required to conduct NR716 investigation. NOTE: This is the ONLY action code that will close an activity.Action Cmnts:Not reportedAction Date:09/10/2003Action Code:1Action Date:09/10/2003Action Code:1Action Name:Spill Incident OccurredAction Name:Spill Incident OccurredAction Desc:Date the Spill occurred or the date reported to DNR if actual date unknown.					
PECFA Funds Eligible ?:       No         Above Ground Storage Tank?:       No         Drycleaner?:       No         Co-contamination?:       No         Public Land Survey System Desc:       ? 1/4 of the ? 1/4 of Sec ?, T?N, R??         Geo Located:       N         DNR GIS Registry View Map Layers: N       GIS Area Point Flag:         ONR GIS Registry View Map Layers: N       GIS Area Point Flag:         Not reported       Action Code:       5         Action Date:       09/10/2003       Action Code:       5         Action Desc:       Date the DNR was notified of the Spill incident.       Action Code:       11         Action Date:       09/10/2003       Action Code:       11         Action Date:       09/10/2003       Action Code:       11         Action Name:       Spill Closed       Action Code:       11         Action Desc:       No further action; RP is not required to conduct NR716 investigation. NOTE: This is the ONLY action code that will close an activity.         Action Cmnts:       Not reported       Action Code:       1         Action Date:       09/10/2003       Action Code:       1         Action Date:       09/10/2003       Action Code:       1         Action Date:       09/10/2003		rce Tracking			
Above Ground Storage Tank?:       No         Drycleaner?:       No         Co-contamination?:       No         Public Land Survey System Desc:       ? 1/4 of the ? 1/4 of Sec ?, T?N, R??         Geo Located:       N         DNR GIS Registry View Map Layers: N       GIS Area Point Flag:         ONT reported       Action Date:         Action Date:       09/10/2003         Action Date:       09/10/2003         Action Desc:       Date the DNR was notified of the Spill incident.         Action Contris:       Not reported         Action Date:       09/10/2003         Action Code:       11         Action Date:       09/10/2003         Action Code:       11         Action Date:       09/10/2003         Action Desc:       No further action; RP is not required to conduct NR716 investigation. NOTE: This is the ONLY action code that will close an activity.         Action Cmnts:       Not reported         Action Date:       09/10/2003       Action Code:       1         Act	•	-			
Drycleaner?:NoCo-contamination?:NoPublic Land Survey System Desc:? 1/4 of the ? 1/4 of Sec ?, T?N, R??Geo Located:NDNR GIS Registry View Map Layers: NGIS Area Point Flag:Not reportedAction Date:09/10/2003Action Name:Spill Reported to DNRAction Desc:Date the DNR was notified of the Spill incident.Action Commts:Not reportedAction Date:09/10/2003Action Code:11Action Desc:Date the DNR was notified of the Spill incident.Action Date:09/10/2003Action Code:11Action Date:09/10/2003Action Desc:No further action; RP is not required to conduct NR716 investigation. NOTE: This is the ONLY action code that will close an activity.Action Cmnts:Not reportedAction Date:09/10/2003Action Code:1Action Date:09/10/2003Action Code:1Action Name:Spill Incident OccurredAction Name:Spill Incident OccurredAction Desc:Date the Spill occurred or the date reported to DNR if actual date unknown.					
Co-contamination?:       No         Public Land Survey System Desc:       ? 1/4 of the ? 1/4 of Sec ?, T?N, R??         Geo Located:       N         DNR GIS Registry View Map Layers: N         GIS Area Point Flag:       Not reported         Action Date:       09/10/2003       Action Code:       5         Action Name:       Spill Reported to DNR       Action Desc:       Date the DNR was notified of the Spill incident.         Action Desc:       Date the DNR was notified of the Spill incident.       Action Code:       11         Action Date:       09/10/2003       Action Code:       11         Action Date:       09/10/2003       Action Code:       11         Action Name:       Spill Closed       Action Code:       11         Action Desc:       No further action; RP is not required to conduct NR716 investigation. NOTE: This is the ONLY action code that will close an activity.         Action Cmnts:       Not reported       Action Code:       1         Action Date:       09/10/2003       Action Code:       1         Action Da		lorugo rumri			
Public Land Survey System Desc:       ? 1/4 of the ? 1/4 of Sec ?, T?N, R??         Geo Located:       N         DNR GIS Registry View Map Layers: N         GIS Area Point Flag:       Not reported         Action Date:       09/10/2003       Action Code:       5         Action Name:       Spill Reported to DNR       Action Code:       1         Action Desc:       Date the DNR was notified of the Spill incident.       Action Code:       11         Action Date:       09/10/2003       Action Code:       11         Action Date:       09/10/2003       Action Code:       11         Action Date:       09/10/2003       Action Code:       11         Action Name:       Spill Closed       Action Desc:       No further action; RP is not required to conduct NR716 investigation. NOTE: This is the ONLY action code that will close an activity.         Action Cmnts:       Not reported       Action Code:       1         Action Date:       09/10/2003       Action Code:       1         Action Name:       Spill Incident Occurred       Action Code:       1         Action Date:       Dy10/2003       Action Code:       1         Action Date:       09/10/2003       Action Code:       1         Action Date:       Dy10/2003       Action C	•	n?:			
Geo Located:       N         DNR GIS Registry View Map Layers: N         GIS Area Point Flag:       Not reported         Action Date:       09/10/2003       Action Code:       5         Action Name:       Spill Reported to DNR				ec ?. T?N. R??	
DNR GIS Registry View Map Layers: N         GIS Area Point Flag:       Not reported         Action Date:       09/10/2003       Action Code:       5         Action Name:       Spill Reported to DNR       Action Code:       5         Action Desc:       Date the DNR was notified of the Spill incident.       Action Code:       11         Action Date:       09/10/2003       Action Code:       11         Action Date:       09/10/2003       Action Code:       11         Action Name:       Spill Closed       No further action; RP is not required to conduct NR716 investigation. NOTE: This is the ONLY action code that will close an activity.         Action Cmnts:       Not reported         Action Date:       09/10/2003       Action Code:       1         Action Date:       09/10/2003       Action Code:       1         Action Date:       09/10/2003       Action Code:       1         Action Name:       Spill Incident Occurred       Action Code:       1         Action Desc:       Date the Spill occurred or the date reported to DNR if actual date unknown.       1		-, -,			
GIS Area Point Flag:       Not reported         Action Date:       09/10/2003       Action Code:       5         Action Name:       Spill Reported to DNR       Action Desc:       Date the DNR was notified of the Spill incident.         Action Desc:       Date the DNR was notified of the Spill incident.       Action Code:       11         Action Date:       09/10/2003       Action Code:       11         Action Name:       Spill Closed       Action Desc:       No further action; RP is not required to conduct NR716 investigation. NOTE: This is the ONLY action code that will close an activity.         Action Cmnts:       Not reported       Action Code:       1         Action Date:       09/10/2003       Action Code:       1         Action Date:       09/10/2003       Action Code:       1         Action Name:       Spill Incident Occurred       Action Code:       1         Action Desc:       Date the Spill occurred or the date reported to DNR if actual date unknown.		rv View Map Lavers	s: N		
Action Date:09/10/2003Action Code:5Action Name:Spill Reported to DNRAction Desc:Date the DNR was notified of the Spill incident.Action Cmnts:Not reportedAction Date:09/10/2003Action Code:11Action Name:Spill ClosedAction Desc:No further action; RP is not required to conduct NR716 investigation. NOTE: This is the ONLY action code that will close an activity.Action Cmnts:Not reportedAction Date:09/10/2003Action Cmnts:Not reportedAction Date:09/10/2003Action Cate:09/10/2003Action Date:09/10/2003Action Date:Date the Spill Incident OccurredAction Desc:Date the Spill occurred or the date reported to DNR if actual date unknown.					
Action Desc:       Date the DNR was notified of the Spill incident.         Action Cmnts:       Not reported         Action Date:       09/10/2003       Action Code:       11         Action Name:       Spill Closed       Action Desc:       No further action; RP is not required to conduct NR716 investigation. NOTE: This is the ONLY action code that will close an activity.         Action Date:       09/10/2003       Action Code:       1         Action Cmnts:       Not reported       Action Code:       1         Action Date:       09/10/2003       Action Code:       1         Action Name:       Spill Incident Occurred       Action Code:       1         Action Desc:       Date the Spill occurred or the date reported to DNR if actual date unknown.		0		Action Code:	5
Action Cmnts:Not reportedAction Date:09/10/2003Action Code:11Action Name:Spill ClosedAction Desc:No further action; RP is not required to conduct NR716 investigation. NOTE: This is the ONLY action code that will close an activity.Action Cmnts:Not reportedAction Date:09/10/2003Action Code:1Action Name:Spill Incident OccurredAction Desc:Date the Spill occurred or the date reported to DNR if actual date unknown.	Action Name:	Spill Reported to	DNR		
Action Cmnts:Not reportedAction Date:09/10/2003Action Code:11Action Name:Spill ClosedAction Desc:No further action; RP is not required to conduct NR716 investigation. NOTE: This is the ONLY action code that will close an activity.Action Cmnts:Not reportedAction Date:09/10/2003Action Code:1Action Name:Spill Incident OccurredAction Desc:Date the Spill occurred or the date reported to DNR if actual date unknown.	Action Desc:	Date the DNR wa	s notified of the Spill in	cident.	
Action Name:Spill ClosedAction Desc:No further action; RP is not required to conduct NR716 investigation. NOTE: This is the ONLY action code that will close an activity.Action Cmnts:Not reportedAction Date:09/10/2003Action Name:Spill Incident OccurredAction Desc:Date the Spill occurred or the date reported to DNR if actual date unknown.	Action Cmnts:				
Action Desc:No further action; RP is not required to conduct NR716 investigation. NOTE: This is the ONLY action code that will close an activity.Action Cmnts:Not reportedAction Date:09/10/2003Action Name:Spill Incident OccurredAction Desc:Date the Spill occurred or the date reported to DNR if actual date unknown.	Action Date:	09/10/2003		Action Code:	11
NOTE: This is the ONLY action code that will close an activity.Action Cmnts:Not reportedAction Date:09/10/2003Action Code:1Action Name:Spill Incident OccurredAction Desc:Date the Spill occurred or the date reported to DNR if actual date unknown.	Action Name:	Spill Closed			
Action Cmnts:Not reportedAction Date:09/10/2003Action Code:1Action Name:Spill Incident OccurredAction Desc:Date the Spill occurred or the date reported to DNR if actual date unknown.	Action Desc:	No further action;	RP is not required to c	onduct NR716 inve	estigation.
Action Date:09/10/2003Action Code:1Action Name:Spill Incident OccurredAction Desc:Date the Spill occurred or the date reported to DNR if actual date unknown.		NOTE: This is the	ONLY action code that	t will close an activ	rity.
Action Name:Spill Incident OccurredAction Desc:Date the Spill occurred or the date reported to DNR if actual date unknown.	Action Cmnts:	Not reported			
Action Desc: Date the Spill occurred or the date reported to DNR if actual date unknown.	Action Date:	09/10/2003		Action Code:	1
unknown.	Action Name:	Spill Incident Occ	urred		
	Action Desc:	Date the Spill occ		ted to DNR if actua	I date
	Action Cmnts:				

Database(s)

EDR ID Number EPA ID Number

# BERGQUIST CO (Continued)

	icu)
Incident Date:	09/10/2003
Report Date:	09/10/2003 4:35:00 PM
Spill Source:	03
Notify Flag:	Not reported
DNR Investigate:	Not reported
Spill Cause:	Employees noticed odor in ventilation system, plant evacuated; high CO
opin oddoo.	level above acid tanks/low level in copper tank set off alarms; no
	release to environment
Spill Color:	
Spill Color:	Not reported
Spill Odor:	Not reported
Physical Description:	Not reported
Spill Comments:	Not reported
Spill Comments:	Not reported
Spill Action Code:	07
Spill Action Desc:	Contractor Hired
Spill Action Cmmnts:	Level A Hazmat Team
Spill Action Code:	03
Spill Action Desc:	Monitor
Spill Action Cmmnts:	Not reported
Substance Desc:	Chlorine Gas
Amount Released:	Not reported
Release Code:	Not reported
Impact Number:	523850
Impact Code:	08
Impact Comments:	Air Contamination
Impact Potential:	Y
Impact Number:	523851
Impact Code:	14
Impact Comments:	Contained/Recovered
Impact Potential:	Not reported
Org. Flag:	N
Contact name:	GREG STEINACKER
Contact Address:	1600 ORRIN RD
Contact Addr2:	Not reported
Contact City,St,Zip:	PRESCOTT, WI 54021
Contact Country:	UNITED STATES
Comany Address:	PRESCOTT, WI 54021
Role Desc:	RP Contact/Agent
Org. Flag:	Y
Contact name:	BERQUIST CO
Contact Address:	1600 ORRIN RD
Contact Addr2:	Not reported
Contact City,St,Zip:	PRESCOTT, WI 54021
Contact Country:	UNITED STATES
Comany Address:	PRESCOTT, WI 54021
Role Desc:	Responsible Party
Org. Flag:	
Contact name:	
Contact Address:	1300 W CLAIREMONT AVE
Contact Addr2:	
Contact City,St,Zip:	EAU CLAIRE, WI 54702-4001
Contact Country:	
Comany Address:	EAU CLAIRE, WI 54702
Role Desc:	Project Manager N
Org. Flag:	JOHN GRUMP
Contact name: Contact Address:	1300 W CLAIREMONT AVE
Contact Address.	

Database(s)

EDR ID Number EPA ID Number

## BERGQUIST CO (Continued)

Contact Addr2:	Not ro	a a wind
Contact Addr2: Contact City,St,Zip:		LAIRE, WI 54702-4001
Contact Country:		D STATES
Comany Address:		LAIRE, WI 54702
Role Desc:		r Project Manager
TIER 2:		
Facility ID:		9458
Facility Municipality:		Not reported
Corporate Name:		Not reported
Year:		2009
Owner Name:		CARL BERGQUIST
Owner Address:		18930 WEST 78TH STREET
Owner City,St,Zip:		CHANHASSEN, MN 55317
CAS Number:		7664939
Chemical Name:		SULFURIC ACID
Actual Max Amount:		9090
Actual Max Units:		1
SIC Code:		3679
NAICS Code:	1/212).	33441
Inv Reporting (Sec 31 Planning/Section 302		-1
Planning Fac:	raciiity.	FALSE
Tier Two Inventory Fa	IC:	TRUE
Location:		CHEMICAL STORAGE, WAREHOUSE & MFG. AREA
Container Code:		Plastic or non-metallic drum
Pressure Code:		Ambient
Temp Code:		Ambient Temp
Trade Secret:		Not reported
Pure:		FALSE
Mix:		TRUE
Solid:		FALSE
Liquid:		TRUE
Gas: EHS:		FALSE TRUE
EHS Name:		SULFURIC ACID
Fire:		FALSE
Pressure:		FALSE
Immediate:		TRUE
Delayed:		FALSE
Iventory Max:		03
Inventory Avg:		03
Inventory Days:		365
Contact Name1:		GREG STEINACKER
Contact Phone1a:		(952) 835-2322
Contact Phone1b: Contact Name2:		(612) 381-7389 KARL CRABTREE
Contact Phone2a:		(715) 262-5898
Contact Phone2b:		(651) 246-5949
MuniCode:		47-271
Unit:		Not reported
Is Hazard Reactivity:		Not reported
Max Daily Amount Co	de:	Not reported
Max Daily Amount:		Not reported
Avg Daily Amount Co	de:	Not reported
Avg Daily Amount:		Not reported
Equility ID:		0458
Facility ID:		9458

Database(s)

EDR ID Number EPA ID Number

## BERGQUIST CO (Continued)

Facility Municipality:	Not reported
Corporate Name:	Not reported
Year:	2009
Owner Name:	CARL BERGQUIST
Owner Address:	18930 WEST 78TH STREET
Owner City,St,Zip:	CHANHASSEN, MN 55317
CAS Number:	300629
Chemical Name:	AMMONIA (10-30% SOLUTION)
Actual Max Amount:	28000
Actual Max Units:	1
SIC Code:	3679
NAICS Code:	33441
Inv Reporting (Sec 311/312):	-1
Planning/Section 302 Facility:	
Planning Fac:	FALSE
Tier Two Inventory Fac: Location:	TRUE CHEMICAL STORAGE ROOM AND MANUFACTURING AREA
Container Code:	Tank inside building
Pressure Code:	Ambient
Temp Code:	Ambient Temp
Trade Secret:	Not reported
Pure:	FALSE
Mix:	TRUE
Solid:	FALSE
Liquid:	TRUE
Gas:	FALSE
EHS:	TRUE
EHS Name:	AMMONIA
Fire:	FALSE
Pressure:	FALSE
Immediate:	TRUE
Delayed:	FALSE
Iventory Max:	04
Inventory Avg:	03
Inventory Days:	365
Contact Name1:	GREG STEINACKER
Contact Phone1a:	(952) 835-2322
Contact Phone1b:	(612) 381-7389
Contact Name2:	KARL CRABTREE
Contact Phone2a:	(715) 262-5898
Contact Phone2b:	(651) 246-5949
MuniCode:	47-271
Unit:	Not reported
Is Hazard Reactivity:	Not reported
Max Daily Amount Code:	Not reported
Max Daily Amount:	Not reported
Avg Daily Amount Code: Avg Daily Amount:	Not reported
Avg Dally Amount.	Not reported
Facility ID:	9458
Facility Municipality:	PRESCOTT, CITY OF - PIERCE
Corporate Name:	Not reported
Year:	2010
Owner Name:	CARL BERGQUIST
Owner Address:	Not reported
Owner City,St,Zip:	Not reported
CAS Number:	7697372

Database(s)

EDR ID Number EPA ID Number

#### BERGQUIST CO (Continued)

Chemical Name: NITRIC ACID Actual Max Amount: Not reported Actual Max Units: Not reported SIC Code: Not reported NAICS Code: 334412 Inv Reporting (Sec 311/312): Not reported Planning/Section 302 Facility: Not reported Planning Fac: Not reported Tier Two Inventory Fac: Not reported Location: Not reported Container Code: Not reported Not reported Pressure Code: Not reported Temp Code: Trade Secret: 0 Pure: FALSE Mix: TRUE Solid: FALSE Liquid: TRUE Gas: FALSE EHS: TRUE EHS Name: NITRIC ACID Fire: FALSE Pressure: FALSE Immediate: TRUE Delayed: FALSE Iventory Max: Not reported Inventory Avg: Not reported Inventory Days: 365 Contact Name1: Not reported Contact Phone1a: Not reported Contact Phone1b: Not reported Contact Name2: Not reported Contact Phone2a: Not reported Contact Phone2b: Not reported Not reported MuniCode: pounds Unit: Is Hazard Reactivity: -1 Max Daily Amount Code: 3 Max Daily Amount: 1794 Avg Daily Amount Code: 3 Avg Daily Amount: 1140 Facility ID: 9458 Facility Municipality: Not reported Corporate Name: Not reported Year: 2008 **Owner Name:** CARL BERGQUIST Owner Address: 18930 WEST 78TH STREET Owner City, St, Zip: CHANHASSEN, MN 55317 CAS Number: 7664939 SULFURIC ACID Chemical Name: Actual Max Amount: 2840 Actual Max Units: SIC Code: Not reported NAICS Code: Not reported Inv Reporting (Sec 311/312): Not reported Planning/Section 302 Facility: Not reported

Database(s)

EDR ID Number **EPA ID Number** 

#### **BERGQUIST CO (Continued)**

Planning Fac: FALSE TRUE Tier Two Inventory Fac: CHEMICAL STORAGE - WASTE Location: Container Code: Plastic or non-metallic drum Pressure Code: Ambient Temp Code: Trade Secret: 0 Pure: FALSE Mix: TRUE Solid: FALSE Liquid: TRUE Gas: FALSE EHS: TRUE EHS Name: Fire: FALSE Pressure: FALSE TRUE Immediate: FALSE Delayed: Iventory Max: 03 Inventory Avg: 03 Inventory Days: 365 Contact Name1: Contact Phone1a: Contact Phone1b: Contact Name2: Contact Phone2a: Contact Phone2b: MuniCode: 47-271 Unit: Is Hazard Reactivity: Max Daily Amount Code: Max Daily Amount: Avg Daily Amount Code: Avg Daily Amount: 9458 Facility ID: Facility Municipality: Corporate Name: 2010 Year: **Owner Name:** Owner Address: Owner City, St, Zip: CAS Number: 7664939 Chemical Name: Actual Max Amount: Actual Max Units: SIC Code:

NAICS Code:

Planning Fac:

Pressure Code:

Temp Code:

Trade Secret:

Location: Container Code:

Inv Reporting (Sec 311/312):

Tier Two Inventory Fac:

Ambient Temp SULFURIC ACID **RICHARD A. MILES** (952) 835-2322 (715) 262-5375 GREG STEINACKER (715) 262-5898 (715) 286-5478 Not reported Not reported Not reported Not reported Not reported Not reported PRESCOTT, CITY OF - PIERCE Not reported CARL BERGQUIST Not reported Not reported SULFURIC ACID Not reported Not reported Not reported 334412 Not reported Planning/Section 302 Facility: Not reported 0

Database(s)

EDR ID Number EPA ID Number

## BERGQUIST CO (Continued)

Pure:	FALSE
Mix:	TRUE
Solid:	FALSE
Liquid:	TRUE
Gas:	FALSE
EHS:	TRUE
EHS Name:	SULFURIC ACID
Fire:	FALSE
Pressure:	FALSE
Immediate:	TRUE
Delayed:	FALSE
Iventory Max:	Not reported
Inventory Avg:	Not reported
Inventory Days:	365
Contact Name1:	
	Not reported
Contact Phone1a:	Not reported
Contact Phone1b:	Not reported
Contact Name2:	Not reported
Contact Phone2a:	Not reported
Contact Phone2b:	Not reported
MuniCode:	Not reported
Unit:	pounds
Is Hazard Reactivity:	-1
Max Daily Amount Code:	3
Max Daily Amount:	8730
Avg Daily Amount Code:	3
Avg Daily Amount:	4365
	0.450
Facility ID:	9458
Facility Municipality:	PRESCOTT, CITY OF - PIERCE
Corporate Name:	Not reported
Year:	2010
Owner Name:	CARL BERGQUIST
Owner Address:	Not reported
Owner City,St,Zip:	Not reported
CAS Number:	7664417
Chemical Name:	AMMONIA (10-30% SOLUTION)
Actual Max Amount:	Not reported
Actual Max Units:	Not reported
SIC Code:	Not reported
NAICS Code:	334412
Inv Reporting (Sec 311/312):	Not reported
Planning/Section 302 Facility:	Not reported
Planning Fac:	Not reported
Tier Two Inventory Fac:	Not reported
Location:	Not reported
Container Code:	Not reported
Pressure Code:	Not reported
Temp Code:	Not reported
•	
Trade Secret:	0
Pure:	FALSE
Mix:	TRUE
Solid:	FALSE
Liquid:	TRUE
Gas:	FALSE
EHS:	
En lo:	FALSE
EHS Name:	FALSE Not reported

Inventory Days:

### MAP FINDINGS

Database(s)

EDR ID Number EPA ID Number

## BERGQUIST CO (Continued) Fire: FALSE Pressure: FALSE Immediate: TRUE Delayed: FALSE Iventory Max: Not reported Inventory Avg: Not reported

365

Contact Name1: Not reported Contact Phone1a: Not reported Contact Phone1b: Not reported Not reported Contact Name2: Not reported Contact Phone2a: Not reported Contact Phone2b: MuniCode: Not reported Unit: pounds Is Hazard Reactivity: -1 Max Daily Amount Code: 4 28000 Max Daily Amount: Avg Daily Amount Code: 4 Avg Daily Amount: 14000 Facility ID: 9458 Facility Municipality: Not reported Corporate Name: Not reported Year: 2008 **Owner Name:** CARL BERGQUIST **Owner Address:** 18930 WEST 78TH STREET Owner City, St, Zip: CHANHASSEN, MN 55317 CAS Number: 300629 AMMONIA (10-30% SOLUTION) Chemical Name: 24000 Actual Max Amount: Actual Max Units: 1 SIC Code: Not reported NAICS Code: Not reported Inv Reporting (Sec 311/312): Not reported Planning/Section 302 Facility: Not reported FALSE Planning Fac: Tier Two Inventory Fac: TRUE CHEMICAL STORAGE ROOM AND MANUFACTURING AREA Location: Tank inside building Container Code: Pressure Code: Ambient Temp Code: Ambient Temp Trade Secret: 0 Pure: FALSE Mix: TRUE FALSE Solid: Liquid: TRUE Gas: FALSE EHS: TRUE EHS Name: AMMONIA Fire: FALSE Pressure: FALSE TRUE Immediate: Delayed: FALSE Iventory Max: 04 Inventory Avg: 03 Inventory Days: 365

Map ID Direction Distance Elevation Site

#### MAP FINDINGS

Database(s)

EDR ID Number EPA ID Number

#### BERGQUIST CO (Continued)

Contact Name1: **RICHARD A. MILES** Contact Phone1a: (952) 835-2322 Contact Phone1b: (715) 262-5375 Contact Name2: GREG STEINACKER Contact Phone2a: (715) 262-5898 (715) 286-5478 Contact Phone2b: 47-271 MuniCode: Unit: Not reported Is Hazard Reactivity: Not reported Max Daily Amount Code: Not reported Max Daily Amount: Not reported Not reported Avg Daily Amount Code: Not reported Avg Daily Amount: Facility ID: 9458 Facility Municipality: Not reported Corporate Name: Not reported 2009 Year: CARL BERGQUIST **Owner Name:** 18930 WEST 78TH STREET Owner Address: Owner City,St,Zip: CHANHASSEN, MN 55317 CAS Number: 7664939 Chemical Name: SULFURIC ACID Actual Max Amount: 9090 Actual Max Units: 1 SIC Code: 3679 NAICS Code: 33441 Inv Reporting (Sec 311/312): -1 Planning/Section 302 Facility: 0 Planning Fac: FALSE Tier Two Inventory Fac: TRUE Location: WASTEWATER ROOM & WAREHOUSE Container Code: Tote bin Pressure Code: Ambient Temp Code: Ambient Temp Trade Secret: Not reported Pure: FALSE Mix: TRUE Solid: FALSE Liquid: TRUE Gas: FALSE EHS: TRUE EHS Name: SULFURIC ACID Fire: FALSE FALSE Pressure: TRUE Immediate: Delayed: FALSE Iventory Max: 03 Inventory Avg: 03 Inventory Days: 365 GREG STEINACKER Contact Name1: Contact Phone1a: (952) 835-2322 (612) 381-7389 Contact Phone1b: Contact Name2: KARL CRABTREE (715) 262-5898 Contact Phone2a: Contact Phone2b: (651) 246-5949 MuniCode: 47-271

Database(s)

EDR ID Number EPA ID Number

1000289280

## **BERGQUIST CO (Continued)**

(GQUIST CO (Continued)	
Unit:	Not reported
Is Hazard Reactivity:	Not reported
Max Daily Amount Code:	Not reported
Max Daily Amount:	Not reported
Avg Daily Amount Code:	Not reported
Avg Daily Amount:	Not reported
0,	
Facility ID:	9458
Facility Municipality:	Not reported
Corporate Name:	Not reported
Year:	2008
Owner Name:	CARL BERGQUIST
Owner Address:	18930 WEST 78TH STREET
Owner City,St,Zip:	CHANHASSEN, MN 55317
CAS Number:	7664939
Chemical Name:	SULFURIC ACID
Actual Max Amount:	2840
Actual Max Units:	1
SIC Code:	Not reported
NAICS Code:	Not reported
Inv Reporting (Sec 311/312):	Not reported
Planning/Section 302 Facility:	Not reported
Planning Fac:	FALSE
Tier Two Inventory Fac:	TRUE
Location:	WASTEWATER PRETREATMENT ROOM AND MFG AREA
Container Code:	Tote bin
Pressure Code:	Ambient
Temp Code:	Ambient Temp
Trade Secret:	0
Pure:	FALSE
Mix:	TRUE
Solid:	FALSE
Liquid:	TRUE
Gas: EHS:	FALSE
EHS Name:	
Fire:	SULFURIC ACID FALSE
Pressure:	FALSE
Immediate:	TRUE
Delayed:	FALSE
Iventory Max:	03
Inventory Avg:	03
Inventory Days:	365
Contact Name1:	RICHARD A. MILES
Contact Phone1a:	(952) 835-2322
Contact Phone1b:	(715) 262-5375
Contact Name2:	GREG STEINACKER
Contact Phone2a:	(715) 262-5898
Contact Phone2b:	(715) 286-5478
MuniCode:	47-271
Unit:	Not reported
Is Hazard Reactivity:	Not reported
Max Daily Amount Code:	Not reported
Max Daily Amount:	Not reported
Avg Daily Amount Code:	Not reported
Avg Daily Amount:	Not reported

Database(s)

EDR ID Number EPA ID Number

#### BERGQUIST CO (Continued)

Facility ID: 9458 Facility Municipality: Not reported Corporate Name: Not reported 2009 Year: Owner Name: CARL BERGQUIST 18930 WEST 78TH STREET **Owner Address:** Owner City, St, Zip: CHANHASSEN, MN 55317 CAS Number: 7664939 Chemical Name: SULFURIC ACID Actual Max Amount: 9090 Actual Max Units: 1 SIC Code: 3679 NAICS Code: 33441 Inv Reporting (Sec 311/312): -1 Planning/Section 302 Facility: 0 Planning Fac: FALSE Tier Two Inventory Fac: TRUE CHEMICAL STORAGE AND WAREHOUSE Location: Container Code: Plastic bottles / jugs Pressure Code: Ambient Temp Code: Ambient Temp Trade Secret: Not reported Pure: FALSE Mix: TRUE Solid: FALSE Liquid: TRUE Gas: FALSE EHS: TRUE SULFURIC ACID EHS Name: Fire: FALSE FALSE Pressure: Immediate: TRUE Delayed: FALSE Iventory Max: 03 Inventory Avg: 03 Inventory Days: 365 Contact Name1: GREG STEINACKER Contact Phone1a: (952) 835-2322 (612) 381-7389 Contact Phone1b: Contact Name2: KARL CRABTREE Contact Phone2a: (715) 262-5898 Contact Phone2b: (651) 246-5949 MuniCode: 47-271 Unit: Not reported Not reported Is Hazard Reactivity: Max Daily Amount Code: Not reported Max Daily Amount: Not reported Avg Daily Amount Code: Not reported Avg Daily Amount: Not reported Facility ID: 9458 Facility Municipality: Not reported Corporate Name: Not reported Year: 2009 Owner Name: CARL BERGQUIST Owner Address: 18930 WEST 78TH STREET Owner City, St, Zip: CHANHASSEN, MN 55317

Database(s)

EDR ID Number EPA ID Number

#### BERGQUIST CO (Continued)

CAS Number: 7697372 NITRIC ACID Chemical Name: Actual Max Amount: 1710 Actual Max Units: 1 SIC Code: 3679 NAICS Code: 33441 Inv Reporting (Sec 311/312): -1 Planning/Section 302 Facility: 0 Planning Fac: FALSE Tier Two Inventory Fac: TRUE CHEMICAL STORAGE Location: Container Code: Steel drum Pressure Code: Ambient Temp Code: Ambient Temp Trade Secret: Not reported Pure: FALSE Mix: TRUE FALSE Solid: Liquid: TRUE Gas: FALSE EHS: TRUE NITRIC ACID EHS Name: Fire: FALSE Pressure: FALSE Immediate: TRUE Delayed: FALSE Iventory Max: 03 Inventory Avg: 03 Inventory Days: 365 GREG STEINACKER Contact Name1: (952) 835-2322 Contact Phone1a: Contact Phone1b: (612) 381-7389 Contact Name2: KARL CRABTREE Contact Phone2a: (715) 262-5898 (651) 246-5949 Contact Phone2b: MuniCode: 47-271 Unit: Not reported Is Hazard Reactivity: Not reported Max Daily Amount Code: Not reported Max Daily Amount: Not reported Avg Daily Amount Code: Not reported Avg Daily Amount: Not reported 9458 Facility ID: Facility Municipality: Not reported Corporate Name: Not reported Year: 2009 CARL BERGQUIST **Owner Name:** Owner Address: 18930 WEST 78TH STREET Owner City,St,Zip: CHANHASSEN, MN 55317 CAS Number: 7697372 Chemical Name: NITRIC ACID Actual Max Amount: 1710 Actual Max Units: SIC Code: 3679 NAICS Code: 33441 Inv Reporting (Sec 311/312): -1

Database(s)

EDR ID Number EPA ID Number

## BERGQUIST CO (Continued)

Planning/Section 302 Facility: 0 Planning Fac: FALSE Tier Two Inventory Fac: TRUE Location: CHEMICAL STORAGE & WAREHOUSE Container Code: Plastic or non-metallic drum Pressure Code: Ambient Temp Code: Ambient Temp Trade Secret: Not reported Pure: FALSE Mix: TRUE Solid: FALSE Liquid: TRUE Gas: FALSE EHS: TRUE NITRIC ACID EHS Name: Fire: FALSE Pressure: FALSE Immediate: TRUE Delayed: FALSE 03 Iventory Max: Inventory Avg: 03 Inventory Days: 365 Contact Name1: GREG STEINACKER Contact Phone1a: (952) 835-2322 Contact Phone1b: (612) 381-7389 Contact Name2: KARL CRABTREE Contact Phone2a: (715) 262-5898 Contact Phone2b: (651) 246-5949 47-271 MuniCode: Unit: Not reported Is Hazard Reactivity: Not reported Max Daily Amount Code: Not reported Max Daily Amount: Not reported Avg Daily Amount Code: Not reported Not reported Avg Daily Amount:

## SHWIMS:

FID:	648038160
Status:	OPERATING
Region:	WEST CENTRAL

### 6

WSW < 1/8 0.081 mi. 426 ft.	1120 HWY 10 PRESCOTT, WI 54021	
Relative:	UST:	
Lower	Facility ID:	54985
	Federally Regulated:	Yes
Actual:	Facility County Code:	47
861 ft.	Site Municipality:	City
	Municipality Name:	PRESCOTT
	Fire Dept ID:	Prescott
	Town Cust ID:	368467
	Land Owner Type:	Private
	Owner Name:	SSG CORP

WI UST	U003477372
WI FINANCIAL ASSURANCE	N/A

Database(s)

EDR ID Number EPA ID Number

## U003477372

(Continued)
Owner Ac

Site

	Owner Address: Owner PO Box: Owner City,St,Zip: Building Name: Building Address: Building City,St,Zip:	512 2ND ST 1000 HUDSON, WI 54016 SSG HOLIDAY #3461 1120 USH 10 PRESCOTT 54021
	Object ID: Object Type: Tank Wang Object ID: <b>Tank Status:</b> Tank Status Date: Tank Size (gal): Tank Contents: Tank Occupancy: Tank Market: Wall Size:	323092 UST 470600244 <b>In Use</b> Not reported 8000 Unleaded Gasoline Gas/Retail Sales Yes Single
	Object ID: Object Type: Tank Wang Object ID: <b>Tank Status:</b> Tank Status Date: Tank Size (gal): Tank Contents: Tank Occupancy: Tank Market: Wall Size:	323093 UST 470600245 <b>In Use</b> Not reported 10000 Unleaded Gasoline Gas/Retail Sales Yes Single
	Object ID: Object Type: Tank Wang Object ID: <b>Tank Status:</b> Tank Status Date: Tank Size (gal): Tank Contents: Tank Occupancy: Tank Market: Wall Size:	323094 UST 470600246 <b>In Use</b> Not reported 12000 Unleaded Gasoline Gas/Retail Sales Yes Single
	Object ID: Object Type: Tank Wang Object ID: <b>Tank Status:</b> Tank Status Date: Tank Size (gal): Tank Contents: Tank Occupancy: Tank Market: Wall Size:	323095 UST 470600247 In Use Not reported 6000 Diesel Gas/Retail Sales Yes Single
W	I FINANCIAL ASSURAI Region:	NCE 2: 2

GREAT AMERICAN ALLIANCE INSURANCE

Database(s)

EDR ID Number EPA ID Number

#### U003477372

(Continued)	
Building ID:	54985
FR Description:	INSURANCE
Regulatory Object Id:	323092
Region:	2
Formatted Name:	GREAT AMERICAN ALLIANCE INSURANCE
Building ID:	54985
FR Description:	INSURANCE
Regulatory Object Id:	323093
Region:	2
Formatted Name:	GREAT AMERICAN ALLIANCE INSURANCE
Building ID:	54985
FR Description:	INSURANCE
Regulatory Object Id:	323094
Region:	2
Formatted Name:	GREAT AMERICAN ALLIANCE INSURANCE
Building ID:	54985
FR Description:	INSURANCE
Regulatory Object Id:	323095

7	
SE	RTE
1/8-1/4	PRESCOTT, WI 54021
0.158 mi.	
835 ft.	

#### UST: **Relative:** Facility ID: 99202 Higher Federally Regulated: No Actual: Facility County Code: 47 911 ft. Site Municipality: City Municipality Name: PRESCOTT Fire Dept ID: Prescott Town Cust ID: 332133 Land Owner Type: Private Owner Name: KENNETH EICHMANN Owner Address: RT 1 BOX 380 Owner PO Box: Not reported Owner City, St, Zip: PRESCOTT, WI 54021 Building Name: **KENNETH EICHMANN** Building Address: RTE PRESCOTT 54021 Building City,St,Zip: 323014 Object ID: Object Type: UST Tank Wang Object ID: 470600164 Tank Status: In Use Tank Status Date: Not reported Tank Size (gal): 500 Tank Contents: Leaded Gasoline Tank Occupancy: Agricultural

Tank Market:

Wall Size:

No

Single

WI UST U003504851 N/A

Database(s)

EDR ID Number EPA ID Number

8 WSW 1/8-1/4 0.201 mi.	1020 USH 10 PRESCOTT, WI 54021		WI UST	U003460405 N/A
1062 ft. Relative:	UST:	400500		
Lower	Facility ID: Federally Regulated:	133593 No		
Actual:	Facility County Code:			
841 ft.	Site Municipality: Municipality Name: Fire Dept ID:	City PRESCOTT Prescott		
	Town Cust ID:	306815		
	Land Owner Type:	Private		
	Owner Name:	FIRST TRUST/ST PAUL		
	Owner Address: Owner PO Box:	180 W 5TH ST		
	Owner City,St,Zip:	Not reported ST PAUL, MN 99999		
	Building Name:	STARDUST MOTEL		
	Building Address:	1020 USH 10		
	Building City,St,Zip:	PRESCOTT 54021		
	Object ID:	323097		
	Object Type:	UST		
	Tank Wang Object ID:			
	Tank Status:	Closed/Removed		
	Tank Status Date:	05/18/1995		
	Tank Size (gal):	3500		
	Tank Contents:	Fuel Oil		
	Tank Occupancy: Tank Market:	Mercantile/Commercial No		
	Wall Size:	Single		
C9	TOM THUMB STORE #171		— WI LUST	S103340124
WSW 1/8-1/4 0.228 mi.	1003 CAMPBELL ST PRESCOTT, WI			N/A
1205 ft.	Site 1 of 2 in cluster C			
Relative:	LUST:			
Lower	Region Name:	WEST CNTRL		
Actual	Facility ID:	648059610		
Actual: 845 ft.	Status: Start Date:	CLOSED 07/27/1998		
/	End Date:	02/16/2006		
	Last Action:	02/16/2006		
	Site Id:	6932500		
	Detail Seq No:	197985		
	Activity Type:	LUST		
	Act Code:			
	Act Code: Activity Name:	TOM THUMB STORE #171		
	Act Code: Activity Name: Activity Number:	TOM THUMB STORE #171 0348197985		
	Act Code: Activity Name: Activity Number: Activity Display Numbe	TOM THUMB STORE #171 0348197985 er: 03-48-197985		
	Act Code: Activity Name: Activity Number:	TOM THUMB STORE #171 0348197985 er: 03-48-197985	FESSIONAL	SERVICES (DSPS) -
	Act Code: Activity Name: Activity Number: Activity Display Numbe Activity Detail Address	TOM THUMB STORE #171 0348197985 er: 03-48-197985 : NONE	FESSIONAL	SERVICES (DSPS) -
	Act Code: Activity Name: Activity Number: Activity Display Number Activity Detail Address Activity Comments: Jurisdiction:	TOM THUMB STORE #171 0348197985 er: 03-48-197985 : NONE *** TRANSFERRED TO DEPT OF SAFETY AND PRO NO LONGER UNDER DNR JURISDICTION *** DSPS	PFESSIONAL	SERVICES (DSPS) -
	Act Code: Activity Name: Activity Number: Activity Display Number Activity Detail Address Activity Comments:	TOM THUMB STORE #171 0348197985 er: 03-48-197985 : NONE *** TRANSFERRED TO DEPT OF SAFETY AND PRO NO LONGER UNDER DNR JURISDICTION ***	FESSIONAL	SERVICES (DSPS) -

Database(s)

EDR ID Number EPA ID Number

TOM THUMB STORE	E #171 (Continued	)			S1
Owner City,St,Z	ip:	Not reported			
Dept Of Comme	•	54021101903			
Comm Occurrer		16135			
EPA Cerclis Id:		Not reported			
Risk Code:		LOW			
Acres:		UNKNOWN			
Acres 100:		No			
EPA NPL Site?:		No			
Dept Of Comme	0	Yes			
PECFA Funds E	0	Yes			
Above Ground S	Storage Tank?:	No			
Drycleaner?:		No			
Co-contaminatio		NO	11/1 of Coo 10 TOCN I		
Geo Located:	vey System Desc:	Yes	/ 1/4 of Sec 10, T26N, F	<b>KZUVV</b>	
	try View Map Layer				
Diffit old Hogid		0.110			
Action Date:	06/28/2001		Action Code:	84	
Action Name:	Conditional Closu	ure			
Action Desc:	Date conditional	closure approval let	tter is sent - the site will	not	
			cumentation of abando		
	wells, disposal of				
Action Cmnts:	*** Conditional C	losure from Comme	erce Data Interchange *	**	
Action Date:	02/16/2006		Action Code:	11	
Action Name:	Activity Closed				
Action Desc:			er Action letter is sent.	NOTE:	
Action Consta		action code that w			
Action Cmnts: Action Date:	09/24/1998	re nom Commerce	Data Interchange *** Action Code:	2	
Action Date:	RP Letter Sent		Action Code.	2	
Action Desc:		RP notifying of legal	responsibilities associa	ated	
		y of contamination.			
Action Cmnts:	Not reported	,			
Action Date:	07/27/1998		Action Code:	1	
Action Name:	Notification				
Action Desc:	Date the DNR is	notified of the disco	overy of the contaminati	on.	
Action Cmnts:	Not reported				
Action Date:	05/07/2001		Action Code:	37	
Action Name:	SI Report Receiv	```	- Continue Descente Descrip	1	
Action Desc:			estigation Report. Provid		
	-		ormed to determine deg a basis for choosing th		
	appropriate reme		a basis for choosing in	e	
Action Cmnts:			INED BY DSPS TO BE	- COMPLETE - FROM	M DSPS
	DATA INTERCH				
Action Date:	01/15/2000		Action Code:	33	
Action Name:	Tank Closure En	vironmental Site As	sessment Rpt Receive	d	
Action Desc:	Date that the DN	R received an Envi	ronmental Site Assessr	nent of a tank	
	system (above-g	round or undergrou	nd) for tank closure or (	change in	
		sually includes sam	ple results.		
Action Cmnts:	Not reported				
Action Date:	02/02/2001		Action Code:	76	
Action Name:		ed to DSPS (forme	, j		
Action Desc:			oleum cleanup has bee		
			and Professional Servic of Commerce until 201		
Action Cmnts:	Not reported	as part of the Dept	or commerce unui 201	1.	
	Not reported				

Database(s)

EDR ID Number EPA ID Number

#### TOM THUMB STORE #171 (Continued)

Incident Date: Not reported Not reported Report Date: Spill Source: Not reported Notify Flag: Not reported **DNR** Investigate: Not reported Spill Cause: Not reported Not reported Spill Color: Spill Odor: Not reported Physical Description: Not reported Spill Comments: Not reported Spill Comments: Not reported Spill Action Code: Not reported Spill Action Desc: Not reported Spill Action Cmmnts: Not reported Substance Desc: Gasoline - Unleaded and Leaded Amount Released: Not reported Not reported Release Code: Impact Number: 197987 Impact Code: 05 Soil Contamination Impact Comments: Impact Potential: Not reported Org. Flag: Υ Contact name: TOM THUMB FOOD MARKETS INC Contact Address: 110 E 17TH ST Contact Addr2: Not reported Contact City,St,Zip: HASTINGS, MN 55033 Contact Country: UNITED STATES Comany Address: HASTINGS, MN 55033 Role Desc: **Responsible Party** Org. Flag: Ν CRAIG SWANSON Contact name: Contact Address: 110 E 17TH ST Contact Addr2: Not reported Contact City, St, Zip: HASTINGS, MN 55033 UNITED STATES Contact Country: HASTINGS, MN 55033 Comany Address: Role Desc: **RP** Contact/Agent Org. Flag: Υ WI DEPT OF SAFETY & PROFESSIONAL SERVICES (DSPS) Contact name: Contact Address: 201 W WASHINGTON AVE Contact Addr2: PO BOX 8044 Contact City, St, Zip: MADISON, WI 53703 Contact Country: UNITED STATES Comany Address: MADISON, WI 53703 Role Desc: **Project Manager** 

## S103340124

## C10

WSW 1/8-1/4 0.228 mi. 1205 ft.	1003 CAMPBELL ST N PRESCOTT, WI 54021 Site 2 of 2 in cluster C	
Relative: Lower	UST: Facility ID: Federally Regulated:	137810 Yes
Actual: 845 ft.	Facility County Code: Site Municipality: Municipality Name: Fire Dept ID:	47 City PRESCOTT Prescott

WI UST U003266706 WI FINANCIAL ASSURANCE N/A Map ID Direction Distance Elevation Site MAP FINDINGS

Database(s)

EDR ID Number EPA ID Number

## (Continued)

Wall Size:

)	ntinued)	
	Town Cust ID: Land Owner Type: Owner Name: Owner Address: Owner PO Box: Owner City,St,Zip: Building Name: Building Address: Building City,St,Zip:	374085 Private TOM THUMB FOOD MARKETS 110 E 17TH ST Not reported HASTINGS, MN 55033 CHURCHILL MARKET 1003 CAMPBELL ST N PRESCOTT 54021
	Object ID: Object Type: Tank Wang Object ID: <b>Tank Status:</b> Tank Status Date: Tank Size (gal): Tank Contents: Tank Occupancy: Tank Market: Wall Size:	322951 UST 470600001 <b>Closed/Removed</b> 07/22/1998 10000 Unleaded Gasoline Gas/Retail Sales Yes Single
	Object ID: Object Type: Tank Wang Object ID: <b>Tank Status:</b> Tank Status Date: Tank Size (gal): Tank Contents: Tank Occupancy: Tank Market: Wall Size:	322952 UST 470600002 <b>Closed/Removed</b> 07/22/1998 10000 Leaded Gasoline Mercantile/Commercial No Single
	Object ID: Object Type: Tank Wang Object ID: <b>Tank Status:</b> Tank Status Date: Tank Size (gal): Tank Contents: Tank Occupancy: Tank Market: Wall Size:	448072 UST Not reported <b>In Use</b> Not reported 12000 Unleaded Gasoline Gas/Retail Sales Yes Single
	Object ID: Object Type: Tank Wang Object ID: <b>Tank Status:</b> Tank Status Date: Tank Size (gal): Tank Contents: Tank Occupancy: Tank Market: Wall Size:	448078 UST Not reported In Use Not reported 4000 Diesel Gas/Retail Sales Yes Single

Single

## U003266706

Bitance       Database(s)       EDR 10 humber         Bitance       Database(s)       EDR 10 humber         Continued)       U00326706         WI FINANCIAL ASSURANCE 2: Region:       2 Fradomic 10 humber         Region:       2 Fradomic 10 humber         Protectpico:       VIII NSURANCE COMPANY         Bailding 10:       13740         Protectpico:       13740         Region:       2 Frantated Name:         Protectpico:       13740         Region:       448072         Region:       2 Frantated Name:         Protectpico:       13740         Region:       448078         WI LUST       5102850575         NA       NA         1240 ST CROOK ST       NA         VA1/12 Facility ID:       64807520         Cover       Region Name:       WEST CNTRL         Actual:       Status:       CLOSED         847.ft.       Status:       CLOSED         Actual:       Contone:	Map ID		MAP FINDINGS		
Elevation     Site     Database(s)     EPA ID Number       Continued)     U003286706       WI FINANCIAL ASSURANCE 2: Region:     COLONY INSURANCE COMPANY Barding Tumme:     State Tumme:       TER Description:     INSURANCE COMPANY Barding Tumme:     State Tumme:       TERSCOTT SCHOOL DIST - BUS GARGE       Region Nume:     WI LUST \$10250575 N/A       State Tumme:     WEST CNTRL       COST       COST SCHOOL DIST - BUS GARGE       Actual:     State Tume:       State Tume:     State Tume:       Actual:     State Tume:       State Tume:     State Tume:       Activity Disploy Number:     COST SCHOOL DIST BUS GARGE       Activity Tume:     State Tume:       Activity Tume:     State Tume:       Activity Disploy Number:     COST SCHOOL DIST BUS GARGE<	•	μ	WAF FINDINGS		
(Continued)     U003266706       WI FINANCIAL ASSURANCE 2: Region:     2 Formatted Name:     COLONY INSURANCE COMPANY Building ID:     137910       FR Description:     1137910     137910       Promatted Name:     COLONY INSURANCE Regulatory Object Id:     448072       Pagion:     2       Formatted Name:     COLONY INSURANCE Regulatory Object Id:     448072       Pagion:     2       Fromatted Name:     COLONY INSURANCE COMPANY Building ID:     137910       WI LUST     137810     137810       USSIGNOV Object Id:     448078       Value Status:     CLOSED       SW     1240 ST CRION ST       Lower     Region Name:     WEST CNTRL       CLOSED     64807520       Actual:     Status:     CLOSED       Bail Id:     04201997       Actual:     Status:     04201998       Actual:     Status:     04361982       Actual:     Status:     044671988       Actual:     Status:     0346151862       Activity Display Number:     0346151862       Activity Display Nu					
VI FINANCIAL ASSURANCE 2: Region: 2 Formated Name: COLONY INSURANCE COMPANY Building ID: 137310 FR Description: INSURANCE Regulatory Object Id: 448072 Region: 2 Performated Name: COLONY INSURANCE COMPANY Building ID: 137310 FR Description: INSURANCE Regulatory Object Id: 448078 VI LUST S102850575 N/A PRESCOTT SCHOOL DIST - BUS GARAGE VI LUST: Lower Region Name: WEST CNTRL Facility ID: 648057520 Actual: But Date: 07/101/998 Siter Date: 07/101/998 Siter Date: 07/101/998 Siter Date: 07/101/998 Siter Date: 0449179 Date: 0449179 Siter Date: 0449178 Activity Name: PRESCOTT SCHOOL DIST BUS GARAGE Activity Number: 034815/822 Activity Number: 034815/822 Activity Name: 034815/822 Activity Name: 034815/822 Activity Mamber: 034815/822 Activity Mamber: 034815/822 Activity Deplay Number: 034815/822 Activity Activity Comments: ************************************	Elevation	Site		Database(s)	EPA ID Number
VI FINANCIAL ASSURANCE 2: Region: 2 Formated Name: COLONY INSURANCE COMPANY Building ID: 137310 FR Description: INSURANCE Regulatory Object Id: 448072 Region: 2 Performated Name: COLONY INSURANCE COMPANY Building ID: 137310 FR Description: INSURANCE Regulatory Object Id: 448078 VI LUST S102850575 N/A PRESCOTT SCHOOL DIST - BUS GARAGE VI LUST: Lower Region Name: WEST CNTRL Facility ID: 648057520 Actual: But Date: 07/101/998 Siter Date: 07/101/998 Siter Date: 07/101/998 Siter Date: 07/101/998 Siter Date: 0449179 Date: 0449179 Siter Date: 0449178 Activity Name: PRESCOTT SCHOOL DIST BUS GARAGE Activity Number: 034815/822 Activity Number: 034815/822 Activity Name: 034815/822 Activity Name: 034815/822 Activity Mamber: 034815/822 Activity Mamber: 034815/822 Activity Deplay Number: 034815/822 Activity Activity Comments: ************************************					
Region:       2         Formated Name:       COLONY INSURANCE COMPANY         Building ID:       137810         FR Description:       INSURANCE         Region:       2         Formated Name:       COLONY INSURANCE COMPANY         Building ID:       137810         FR Description:       INSURANCE         Region:       2         Formated Name:       COLONY INSURANCE COMPANY         Building ID:       137810         FR Description:       INSURANCE         Regulatory Object Id:       448078         Iday ST CROX State       WILUST S102850575         N/A       N/A         10/37 mi.       PRESCOTT SCHOOL DIST - BUS GARAGE         Iday ST CROX State       VILUST S102850575         ILower       Region Name:       WEST CNTRL         Facility ID:       64805720         Actual:       Status:       CLOSED         6471 ft.       Status:       CLOSED         Fild Date:       07/16/1998         Lask Action:       07/16/1998         Sile Id:       64805720         Datail Seq No:       151862         Activity Desil Address:       NONE         Activity Desil Address: <td< th=""><th></th><th>(Continued)</th><th></th><th></th><th>U003266706</th></td<>		(Continued)			U003266706
Region:       2         Formated Name:       COLONY INSURANCE COMPANY         Building ID:       137810         FR Description:       INSURANCE         Region:       2         Formated Name:       COLONY INSURANCE COMPANY         Building ID:       137810         FR Description:       INSURANCE         Region:       2         Formated Name:       COLONY INSURANCE COMPANY         Building ID:       137810         FR Description:       INSURANCE         Regulatory Object Id:       448078         Iday ST CROX State       WILUST S102850575         N/A       N/A         10/37 mi.       PRESCOTT SCHOOL DIST - BUS GARAGE         Iday ST CROX State       VILUST S102850575         ILower       Region Name:       WEST CNTRL         Facility ID:       64805720         Actual:       Status:       CLOSED         6471 ft.       Status:       CLOSED         Fild Date:       07/16/1998         Lask Action:       07/16/1998         Sile Id:       64805720         Datail Seq No:       151862         Activity Desil Address:       NONE         Activity Desil Address: <td< th=""><th></th><th>WI FINANCIAL ASSURANCE 2</th><th></th><th></th><th></th></td<>		WI FINANCIAL ASSURANCE 2			
Building ID: 137810 FR Description: INSURANCE Regulatory Object Id: 448072 Regin: 2 Pormatted Name: CLOONY INSURANCE COMPANY Building ID: 137810 FR Description: INSURANCE Regulatory Object Id: 448078 HIVE SURANCE Regulatory Object Id: 448078 WI LUST \$102850575 N/A 1/4-12 PRESCOTT SCHOOL DIST - BUS GARAGE Regulatory Object Id: 448078 WI LUST \$102850575 N/A 1/4-12 PRESCOTT SCHOOL DIST - BUS GARAGE Regulatory Object Id: 448078 WI LUST \$102850575 N/A 1/4-12 PRESCOTT, WI 0/373 mi. 1/4-12 PRESCOTT, WI 0/373 mi. 1/4-17 PRESCOTT, WI 0/373 mi. 1/4-17 PRESCOTT, WI 0/373 mi. 1/4-17 PRESCOTT, WI 0/374 mi. 1/4-17 PRESCOTT, WI 0/374 mi. 1/4-17 PRESCOTT, WI 0/374 mi. 1/4-17 PRESCOTT, WI 0/374 mi. 1/4-17 PRESCOTT SCHOOL DIST - BUS GARAGE Activity Distance: WEST CNTRL LOWER Actual: Status: CLOSED 1/4-16 Data! Seq No: 151862 Activity Number: 03-48-151862 Activity Number: 03-48-151862 Activity Deta! Address: NONE Activity Number: 03-48-151862 Activity Deta! Address: NONE Activity Deta! Address: NONE A			2		
FR Desiration:       INSURANCE         Regulatory Object Id:       44072         Regulatory Object Id:       44072         Regulatory Object Id:       44072         Pormatica Name:       COLONY INSURANCE COMPANY         Building ID:       13710         FR Description:       INSURANCE         Regulatory Object Id:       440078         PRESCOTT SCHOOL DIST - BUS GARAGE       WI LUST St0280575         SW       1240 ST GROM ST         1/1 PRESCOTT SCHOOL DIST - BUS GARAGE       WI LUST St0280575         SW       1240 ST GROM ST         1/1/171       PRESCOTT WI         0/373 ml.       WI LUST:         Lower       Region Name:       WEST CNTRL         FRelative:       CLOSED         Actual:       Staru Date:       06/20/1997         End Date:       07/16/1998         Last Action:       07/16/1998         State Id:       6469700         Detail Seq No:       15/1862         Activity Number:       03-48-15/1862         Activity Number:       03-48-15/1862         Activity Number:       03-48-15/1862         Activity Number:       03-48-15/1862         Activity Comments:       NOI Teported					
Regulatory Object Id:       448072         Regulatory Object Id:       2         Formatter Name:       COLONY INSURANCE COMPANY Building ID:         Building ID:       137810         FR Description:       INSURANCE Regulatory Object Id:         11       PRESCOTT SCHOOL DIST - BUS GARAGE         1240 ST CORU ST       144078         14/12       PRESCOTT SCHOOL DIST - BUS GARAGE         14/12       Region Name:         14/12       Region Name:         151       Region Name:         164717       Region Name:         17971 H.       Region Name:         Lower       Facility ID:         64007520       CA0201997         End Date:       06/201997         End Date:       07161986         Last Action:       07161986         Statu Date:       048071502         Activity Type:       LUST         Activity Type:       LUST         Activity Display Number:       0348-151862         Activity Display Number:       0348-151862         Activity Comments:       NO LONGER UNDER DNR JURISDICTION ***         Juriadiction:       DSPS         Owmer Addr       Not reported         Owmer Addr       Not repor					
Region: 2 Formatical Name: COLONY INSURANCE COMPANY Building ID: 137810 FR Description: INSURANCE Regulatory Object Id: 448078 PRESCOTT SCHOOL DIST - BUS GARAGE T40 ST GROM ST 144 72 147 74 147 7					
Formatted Name: COLONY INSURANCE COMPANY Building ID: 137310 FR Description: INSURANCE Regulatory Object Id: 448078					
Building ID: 137810 FR Description: INSURANCE Regulatory Object Id: 448078 		-			
FR Description:       INSURANCE         Regulatory Object Id:       448078					
Regulatory Object Id:     448078       11     PRESCOTT SCHOOL DIST - BUS GARAGE     WI LUST S102850575 N/A       SW     1240 ST CROUX ST     N/A       10.373 mi.     1240 ST CROUX ST     N/A       0.373 mi.     1971 ft.     Kesson Status:     CLOSED       Lower     Region Name:     WEST CNTRL     Kesson Status:       CLOSED     644057520     Actual:     Status:       GLast Action:     07/6/1998     Status:     CLOSED       Last Action:     07/6/1998     Status:     G420/1997       End Date:     07/6/1998     Status:     G48700       Detail Seq No:     15/682     Activity Type:     LUST       Activity Name:     0348151862     Activity Number:     0348151862       Activity Name:     0348151862     Activity Ownents:     NONE       Activity Delial Address:     NONE     NONE     Activity Delial Address:       Address:     NONE     Moner Address:     NONE       Activity Denial Address:     NONE     Activity Denies     S48151862       Activity Denial Address:     NONE     NONE     Activity Denies     S4951662       Activity Denial Address:     NONE     NONE     Activity Denies     NOS reported       Owner Addr     Not reported     Owner Chry,SLZ					
SW       1240 ST CROIX ST       N/A         1/4-1/2       PRESCOTT, WI       0.373 mi.         0.373 mi.       IUST:       IUST:         Lower       Region Name:       WEST CNTRL         Facility ID:       648057520         Actual:       Statuas:       CLOSED         947 ft.       Stat Date:       06/20/1997         End Date:       07/16/1998         Site Id:       6435700         Detail Seq No:       151862         Activity Type:       LUST         Act Code:       340         Activity Number:       0348151862         Activity Number:       0348151862         Activity Number:       0348151862         Activity Ocmments:       *** TRANSFERED TO DEPT OF SAFETY AND PROFESSIONAL SERVICES (DSPS) -         NO LONGER UNDER UNDER UNDER UNDER ONR JURISDICTION ***       Jurisdiction:         Jurisdiction:       DSPS         Owner Addr:       Not reported         Owner Addr:       Not reported         Owner Addr:       Not reported         Owner Addr:       No treported         Dept Of Commerce Tracking:       Yes         Actorie:       MOINNON         Acres 100:       No         A		Regulatory Object Id:	448078		
SW       1240 ST CROIX ST       N/A         1/4-1/2       PRESCOTT, WI       0.373 mi.         0.373 mi.       IUST:       IUST:         Lower       Region Name:       WEST CNTRL         Facility ID:       648057520         Actual:       Statuas:       CLOSED         947 ft.       Stat Date:       06/20/1997         End Date:       07/16/1998         Site Id:       6435700         Detail Seq No:       151862         Activity Type:       LUST         Act Code:       340         Activity Number:       0348151862         Activity Number:       0348151862         Activity Number:       0348151862         Activity Ocmments:       *** TRANSFERED TO DEPT OF SAFETY AND PROFESSIONAL SERVICES (DSPS) -         NO LONGER UNDER UNDER UNDER UNDER ONR JURISDICTION ***       Jurisdiction:         Jurisdiction:       DSPS         Owner Addr:       Not reported         Owner Addr:       Not reported         Owner Addr:       Not reported         Owner Addr:       No treported         Dept Of Commerce Tracking:       Yes         Actorie:       MOINNON         Acres 100:       No         A					
1/4.1/2       PRESCOTT, Wi         0.373 mi.       0.373 mi.         1971 ft.       Kegion Name:         Relative:       LUST:         Facility ID:       648057520         Actual:       Status:         947 ft.       Status:         End Date:       06/20/1997         End Date:       06/20/1997         End Date:       07/16/1998         Statu Action:       07/16/1998         Statu Code:       0486700         Detail Seq No:       151862         Activity Type:       LUST         Act Code:       340         Activity Number:       0348-151862         Activity Number:       0348-151862         Activity Number:       0348-151862         Activity Ocmments:       *** TRANSFERRED TO DEPT OF SAFETY AND PROFESSIONAL SERVICES (DSPS) -         NO LONGER UNDER DNR JURISICTION ***       Owner Addr:         Vorisiditanders:       Not reported         Owner Addr:       Not reported         Owner City SLZp:       Not reported         Owner Addr:       Not reported         Owner City SLZp:       Not reported         Owner City SLZp:       Not reported         Risk Code:       MEDUIM			AGE	WI LUST	
0.373 mi.       1971 ft.         Relative:       LUST:         Lower       Region Name:       WEST CNTRL         Facility ID:       648057520         Actual:       Status:       CLOSED         847 ft.       Stat Date:       06/20/1997         End Date:       07/16/1998         Last Action:       07/16/1998         State Id:       64805700         Detail Seq No:       151862         Activity Type:       LUST         Act Code:       340         Activity Name:       PRESCOTT SCHOOL DIST BUS GARAGE         Activity Number:       0348151862         Activity Number:       0348151862         Activity Number:       0348151862         Activity Detail Address:       NONE         Activity Detail Address:       NONE         Activity Comments:       *** TRANSFERRED TO DEPT OF SAFETY AND PROFESSIONAL SERVICES (DSPS) -         NO LONGER UNDER UNDER UNDER UNESTICION ***       NO LONGER UNDER ONR JURISDICTION ***         Jurisdiction:       DSPS         Owner Addr:       Not reported         Owner Addr:       Not reported         Dept Of Commerce Number:       54021104240         Comm Occurrene Id:       12373	-				N/A
Relative:         LUST:           Region Name:         WEST CNTRL Facility ID:         648057520           Actual:         Status:         CLOSED           847 ft.         Status:         06/20/1997           End Date:         07/16/1998         06/20/1997           End Date:         07/16/1998         07/16/1998           Site Id:         6458700         06/20/1997           Detail Seq No:         151862         Activity Type:           Act Code:         340         04           Act Code:         340         04           Activity Name:         0348151862         Activity Number:           Activity Name:         0348151862         Activity NuD PROFESSIONAL SERVICES (DSPS)-           Activity Comments:         *** TRANSFERRED TO DEPT OF SAFETY AND PROFESSIONAL SERVICES (DSPS)-           Activity Comments:         NO LONGER UNDER DNR JURISDICTION ***           Jurisdiction:         DSPS           Owner Addr:         Not reported           Owner City, St, Zip:         Not reported           Owner City, St, Zip:         Not reported           Risk Code:         Not reported           Risk Code:         Not reported           Risk Code:         Not reported           Risk Cod					
Lower         Region Name:         WEST CNTRL           Facility ID:         648057520           Actual:         Status:         CLOSED           847 ft.         Stan Date:         06/20/1997           End Date:         07/16/1998         07/16/1998           Last Action:         07/16/1998         07/16/1998           Site Id:         6483700         0           Detail Seq No:         151862         Activity Type:           Act Code:         340         0           Activity Name:         PRESCOTT SCHOOL DIST BUS GARAGE           Activity Name:         0348151862           Activity Number:         0348151862           Activity Comments:         *** TRANSFERRED TO DEPT OF SAFETY AND PROFESSIONAL SERVICES (DSPS) -           Activity Comments:         *** TRANSFERRED TO DEPT OF SAFETY AND PROFESSIONAL SERVICES (DSPS) -           Jurisdiction:         DSPS           Owner Name:         Not reported           Owner City, SLZp:         Not reported           Owner City, SLZp:         Not reported           Dept Of Commerce Number:         54021104240           Comm Occurrence Id:         12373           EPA Cerclis Id:         Not reported           Risk Code:         Mol <dum< td=""></dum<>					
Actual:         Facility ID:         648057520           Actual:         Status:         CLOSED           847 ft.         Stat Date:         06/20/1997           End Date:         07/16/1998           Last Action:         07/16/1998           Last Action:         07/16/1998           Detail Seq No:         151862           Activity Type:         UST           Activity Name:         PRESCOTT SCHOOL DIST BUS GARAGE           Activity Number:         0348151862           Activity Display Number:         0348151862           Activity Dosplay Aumber:         0348151862           Activity Dosplay Number:         NO LONGER UNDER DNR JURISDICTION ***           NO LONGER UNDER DNR JURISDICTION ***         NO LONGER UNDER DNR JURISDICTION ***           Owner Addr:         Not reported           Owner City, S.Zip:         Not reported           Owner City, S.Zip:         Not reported					
Actual: 847 ft.     Statu Service Start Date:     CLOSED       Start Date:     0%/0/1997       Last Action:     07/16/1998       Last Action:     07/16/1998       Site Id:     6458700       Detail Seq No:     151862       Activity Type:     LUST       Actority Type:     0348151862       Activity Number:     0348151862       Activity Display Number:     0348151862       Activity Oroments:     *** TRANSFERRED TO DEPT OF SAFETY AND PROFESSIONAL SERVICES (DSPS) - NO LONGER UNDER DNR JURISDICTION ***       Jurisdiction:     DSPS       Owner Addr:     Not reported       Owner City, SLZip:     Not reported       Owner City, SLZip:     Not reported       Ocum Occurrence Id:     12373       EPA Cercils Id:     Not reported       Acres:     UNKNOWN       Acres: 100:     No       EPA NPL Site?:     No       Dept Of Commerce Tracking:     Yes       Above Ground Storage Tank?:     No	LOwer				
End Date: 07/16/1998 Last Action: 07/16/1998 Site Id: 6458700 Detail Seq No: 151862 Activity Type: LUST Act Code: 340 Activity Name: PRESCOTT SCHOOL DIST BUS GARAGE Activity Name: 0348151862 Activity Display Number: 0348151862 Activity Detail Address: NONE Activity Comments: *** TRANSFERRED TO DEPT OF SAFETY AND PROFESSIONAL SERVICES (DSPS) - NO LONGER UNDER DNR JURISDICTION *** Durisdiction: DSPS Owner Name: Not reported Owner City, SL <sup>2</sup> p: Not reported Owner City, SL <sup>2</sup> p: Not reported Dept Of Commerce Number: 54021104240 Comm Occurrence Id: 12373 EPA Cerclis Id: Not reported Risk Code: MEDIUM Acres: UNKNOWN Acres: UNKNOWN Acres: UNKNOWN Acres: No Dept Of Commerce Tracking: Yes PECFA Funds Eligible ?: Yes Above Ground Storage Tank?: No Drycleaner?: No Drycleaner?: No Public Land Survey System Desc: SW 1/4 of the NE 1/4 of Sec 10, T26N, R20W					
Last Action:07/16/1998Site Id:6458700Detail Seq No:151862Activity Type:LUSTActocde:340Activity Name:PRESCOTT SCHOOL DIST BUS GARAGEActivity Number:0348151862Activity Display Number:03-48-151862Activity Detail Address:NONEActivity Comments:*** TRANSFERRED TO DEPT OF SAFETY AND PROFESSIONAL SERVICES (DSPS) - NO LONGER UNDER DNR JURISDICTION ***Jurisdiction:DSPSOwner Addr:Not reportedOwner Addr:Not reportedOwner City, St, Zip:Not reportedOwner City, St, Zip:Not reportedCommoccurrence Id:12373EPA Cerclis Id:Not reportedAcres:UNKNOWNAcres:UNKNOWNAcres:UNKNOWNAcres:VIKNOWNAcres:VIKNOWNAcres:VIKNOWNAcres:VIKNOWNAcres:VIKNOWNAcres:VIKNOWNAcres:VIKNOWNAcres:VIKNOWNAcres:VIKNOWNAcres:VIKNOWNAcres:VIKNOWNAcres:VIKNOWNAcres:VIKNOWNPECFA Funds Eligible ?:YesAbove Ground Storage Tank?:NoDrycleaner?:NoDrycleaner?:NoDrycleaner?:NoPublic Land Survey System Desc:SW 1/4 of the NE 1/4 of Sec 10, T26N, R20W	847 ft.	Start Date:	06/20/1997		
Site Id:6458700Detail Seq No:151862Activity Type:LUSTAct Code:340Activity Name:PRESCOTT SCHOOL DIST BUS GARAGEActivity Number:0348151862Activity Display Number:0348-151862Activity Detail Address:NONEActivity Comments:**** TRANSFERED TO DEPT OF SAFETY AND PROFESSIONAL SERVICES (DSPS) - NOLONGER UNDER DNR JURISDICTION ***Jurisdiction:DSPSOwner Name:Not reportedOwner Addr:Not reportedOwner City, St, Zip:Not reportedOwner City, St, Zip:Not reportedComm Occurrence Id:12373EPA Cerclis Id:Not reportedAcres:UNKNOWNAcres 100:NoEPA NPL Site?:NoPECFAF Funds Eligible ?:YesAbove Ground Storage Tank?:NoDycleaner?:NoDrycleaner?:NoPublic Land Survey System Desc:SW 1/4 of the NE 1/4 of Sec 10, T26N, R20W					
Detail Seq No:151862Activity Type:LUSTAct Code:340Activity Name:PRESCOTT SCHOOL DIST BUS GARAGEActivity Number:0348151862Activity Display Number:03-48-151862Activity Detail Address:NONEActivity Comments:*** TRANSFERRED TO DEPT OF SAFETY AND PROFESSIONAL SERVICES (DSPS) - NO LONGER UNDER DNR JURISDICTION ***Jurisdiction:DSPsOwner Name:Not reportedOwner Addr:Not reportedOwner Addr:Not reportedOwner City,SI,Zip:Not reportedDept Of Commerce Number:54021104240Comm Occurrence Id:12373EPA Cerclis Id:Not reportedAcres 100:NoAcres 100:NoPECFA Funds Eligible ?:YesAbove Ground Storage Tank?:NoPECFA Funds Eligible ?:YesAbove Ground Storage Tank?:NoPUCIC Land Sturyey System Desc:SW 1/4 of the NE 1/4 of Sec 10, T26N, R20W					
Activity Type:LUSTAct Code:340Activity Number:PRESCOTT SCHOOL DIST BUS GARAGEActivity Number:0348151862Activity Display Number:03-48-151862Activity Detail Address:NONEActivity Comments:**** TRANSFERRED TO DEPT OF SAFETY AND PROFESSIONAL SERVICES (DSPS) - NO LONGER UNDER DNR JURISDICTION ***Jurisdiction:DSPSOwner Name:Not reportedOwner Addr:Not reportedOwner City,St,Zip:Not reportedOwner City,St,Zip:Not reportedDept Of Commerce Number:54021104240Corm Occurrence Id:12373EPA Cerclis Id:Not reportedAcres 100:NoAcres 100:NoEPA NPL Site?:NoPECFA Funds Eligible ?:YesAbove Ground Storage Tank?:NoPDept Of Commerce Tracking:YesPECFA Funds Eligible ?:YesAbove Ground Storage Tank?:NoPublic Land Survey System Desc:SW 1/4 of the NE 1/4 of Sec 10, T26N, R20W					
Act Code:340Activity Name:PRESCOTT SCHOOL DIST BUS GARAGEActivity Number:0348151862Activity Detail Address:NONEActivity Comments:*** TRANSFERRED TO DEPT OF SAFETY AND PROFESSIONAL SERVICES (DSPS) - NO LONGER UNDER DNR JURISDICTION ***Jurisdiction:DSPSOwner Name:Not reportedOwner Addr:Not reportedOwner City,St,Zip:Not reportedDept Of Commerce Number:54021104240Comm Occurrence Id:12373EPA Cerclis Id:Not reportedAcres:UNKNOWNAcres:UNKNOWNAcres 100:NoEPA NPL Site?:NoDept Of Commerce Tracking:YesAbove Ground Storage Tank?:NoDrycleaner?:NoDrycleaner?:NoPublic Land Survey System Desc:SW 1/4 of the NE 1/4 of Sec 10, T26N, R20W					
Activity Number:0348151862Activity Display Number:03-48-151862Activity Detail Address:NONEActivity Comments:*** TRANSFERRED TO DEPT OF SAFETY AND PROFESSIONAL SERVICES (DSPS) - NO LONGER UNDER DNR JURISDICTION ***Jurisdiction:DSPSOwner Name:Not reportedOwner Addr:Not reportedOwner City, St, Zip:Not reportedDept Of Commerce Number:54021104240Comm Occurrence Id:12373EPA Cerclis Id:Not reportedRisk Code:MEDIUMAcres:UNKNOWNAcres:UNKNOWNAcres:NoDept Of Commerce Tracking:YesPECFA Funds Eligible ?:YesAbove Ground Storage Tank?:NoDrycleaner?:NoCo-contamination?:NoPublic Land Survey System Desc:SW 1/4 of the NE 1/4 of Sec 10, T26N, R20W					
Activity Display Number:03-48-151862Activity Detail Address:NONEActivity Comments:*** TRANSFERRED TO DEPT OF SAFETY AND PROFESSIONAL SERVICES (DSPS) - NO LONGER UNDER DNR JURISDICTION ***Jurisdiction:DSPSOwner Name:Not reportedOwner Addr:Not reportedOwner City,St,Zip:Not reportedDept Of Commerce Number:54021104240Comm Occurrence Id:12373EPA Cerclis Id:Not reportedRisk Code:MEDIUMAcres:UNKNOWNAcres 100:NoEPA NPL Site?:NoDept Of Commerce Tracking:YesPECFA Funds Eligible ?:YesAbove Ground Storage Tank?:NoDrycleaner?:NoPublic Land Survey System Desc:SW 1/4 of the NE 1/4 of Sec 10, T26N, R20W		Activity Name:	PRESCOTT SCHOOL DIST BUS GARAGE		
Activity Detail Address:NONEActivity Comments:*** TRANSFERRED TO DEPT OF SAFETY AND PROFESSIONAL SERVICES (DSPS) - NO LONGER UNDER DNR JURISDICTION ***Jurisdiction:DSPSOwner Name:Not reportedOwner Addr:Not reportedOwner City,St,Zip:Not reportedDept Of Commerce Number:54021104240Comm Occurrence Id:12373EPA Cerclis Id:Not reportedRisk Code:WEDIUMAcres:UNKNOWNAcres:UNKNOWNAcres:NoDept Of Commerce Tracking:YesPECFA Funds Eligible ?:YesPECFA Funds Eligible ?:YesAbove Ground Storage Tank?:NoOrycleaner?:NoPublic Land Survey System Desc:SW 1/4 of the NE 1/4 of Sec 10, T26N, R20W		-			
Activity Comments:**** TRANSFERRED TO DEPT OF SAFETY AND PROFESSIONAL SERVICES (DSPS) - NO LONGER UNDER DNR JURISDICTION ***Jurisdiction:DSPSOwner Name:Not reportedOwner Addr:Not reportedOwner City,St,Zip:Not reportedDept Of Commerce Number:54021104240Comm Occurrence Id:12373EPA Cerclis Id:Not reportedRisk Code:MEDIUMAcres:UNKNOWNAcres:UNKNOWNAcres:NoEPA NPL Site?:NoDept Of Commerce Tracking:YesPECFA Funds Eligible ?:YesPECFA Funds Storage Tank?:NoDrycleaner?:NoCo-contamination?:NoPublic Land Survey System Desc:SW 1/4 of the NE 1/4 of Sec 10, T26N, R20W					
NO LONGER UNDER DNR JURISDICTION ***Jurisdiction:DSPSOwner Name:Not reportedOwner Addr:Not reportedOwner City,St,Zip:Not reportedDept Of Commerce Number:54021104240Comm Occurrence Id:12373EPA Cerclis Id:Not reportedRisk Code:MEDIUMAcres:UNKNOWNAcres 100:NoEPA Of Commerce Tracking:YesPECFA Funds Eligible ?:YesAbove Ground Storage Tank?:NoDrycleaner?:NoCo-contamination?:NoPublic Land Survey System Desc:SW 1/4 of the NE 1/4 of Sec 10, T26N, R20W					
Jurisdiction:DSPSOwner Name:Not reportedOwner Addr:Not reportedOwner City,St,Zip:Not reportedDept Of Commerce Number:54021104240Comm Occurrence Id:12373EPA Cerclis Id:Not reportedRisk Code:MEDIUMAcres:UNKNOWNAcres 100:NoEPA NPL Site?:NoDept Of Commerce Tracking:YesPECFA Funds Eligible ?:YesAbove Ground Storage Tank?:NoDrycleaner?:NoPublic Land Survey System Desc:SW 1/4 of the NE 1/4 of Sec 10, T26N, R20W		Activity Comments.			
Owner Addr:Not reportedOwner City,St,Zip:Not reportedDept Of Commerce Number:54021104240Comm Occurrence Id:12373EPA Cerclis Id:Not reportedRisk Code:MEDIUMAcres:UNKNOWNAcres 100:NoEPA NPL Site?:NoDept Of Commerce Tracking:YesPECFA Funds Eligible ?:YesAbove Ground Storage Tank?:NoDrycleaner?:NoPublic Land Survey System Desc:SW 1/4 of the NE 1/4 of Sec 10, T26N, R20W		Jurisdiction:			
Owner City,St,Zip:Not reportedDept Of Commerce Number:54021104240Comm Occurrence Id:12373EPA Cerclis Id:Not reportedRisk Code:MEDIUMAcres:UNKNOWNAcres 100:NoEPA NPL Site?:NoDept Of Commerce Tracking:YesPECFA Funds Eligible ?:YesAbove Ground Storage Tank?:NoDrycleaner?:NoPublic Land Survey System Desc:SW 1/4 of the NE 1/4 of Sec 10, T26N, R20W					
Dept Of Commerce Number:54021104240Comm Occurrence Id:12373EPA Cerclis Id:Not reportedRisk Code:MEDIUMAcres:UNKNOWNAcres 100:NoEPA NPL Site?:NoDept Of Commerce Tracking:YesPECFA Funds Eligible ?:YesAbove Ground Storage Tank?:NoDrycleaner?:NoCo-contamination?:NoPublic Land Survey System Desc:SW 1/4 of the NE 1/4 of Sec 10, T26N, R20W					
Comm Occurrence Id:12373EPA Cerclis Id:Not reportedRisk Code:MEDIUMAcres:UNKNOWNAcres 100:NoEPA NPL Site?:NoDept Of Commerce Tracking:YesPECFA Funds Eligible ?:YesAbove Ground Storage Tank?:NoDrycleaner?:NoCo-contamination?:NoPublic Land Survey System Desc:SW 1/4 of the NE 1/4 of Sec 10, T26N, R20W			•		
EPA Cerclis Id:Not reportedRisk Code:MEDIUMAcres:UNKNOWNAcres 100:NoEPA NPL Site?:NoDept Of Commerce Tracking:YesPECFA Funds Eligible ?:YesAbove Ground Storage Tank?:NoDrycleaner?:NoCo-contamination?:NoPublic Land Survey System Desc:SW 1/4 of the NE 1/4 of Sec 10, T26N, R20W					
Risk Code:MEDIUMAcres:UNKNOWNAcres 100:NoEPA NPL Site?:NoDept Of Commerce Tracking:YesPECFA Funds Eligible ?:YesAbove Ground Storage Tank?:NoDrycleaner?:NoCo-contamination?:NoPublic Land Survey System Desc:SW 1/4 of the NE 1/4 of Sec 10, T26N, R20W					
Acres 100:NoEPA NPL Site?:NoDept Of Commerce Tracking:YesPECFA Funds Eligible ?:YesAbove Ground Storage Tank?:NoDrycleaner?:NoCo-contamination?:NoPublic Land Survey System Desc:SW 1/4 of the NE 1/4 of Sec 10, T26N, R20W		Risk Code:	•		
EPA NPL Site?:NoDept Of Commerce Tracking:YesPECFA Funds Eligible ?:YesAbove Ground Storage Tank?:NoDrycleaner?:NoCo-contamination?:NoPublic Land Survey System Desc:SW 1/4 of the NE 1/4 of Sec 10, T26N, R20W					
Dept Of Commerce Tracking:YesPECFA Funds Eligible ?:YesAbove Ground Storage Tank?:NoDrycleaner?:NoCo-contamination?:NoPublic Land Survey System Desc:SW 1/4 of the NE 1/4 of Sec 10, T26N, R20W					
PECFA Funds Eligible ?:YesAbove Ground Storage Tank?:NoDrycleaner?:NoCo-contamination?:NoPublic Land Survey System Desc:SW 1/4 of the NE 1/4 of Sec 10, T26N, R20W					
Above Ground Storage Tank?:NoDrycleaner?:NoCo-contamination?:NoPublic Land Survey System Desc:SW 1/4 of the NE 1/4 of Sec 10, T26N, R20W					
Drycleaner?: No Co-contamination?: No Public Land Survey System Desc: SW 1/4 of the NE 1/4 of Sec 10, T26N, R20W					
Co-contamination?: No Public Land Survey System Desc: SW 1/4 of the NE 1/4 of Sec 10, T26N, R20W					
		Co-contamination?:			
Geo Located: Yes				/	
DNR GIS Registry View Map Layers: No					
Action Date: 06/20/1007					

Action Date:

06/20/1997

Action Code:

Database(s)

EDR ID Number EPA ID Number

## PRESCOTT SCHOOL DIST - BUS GARAGE (Continued)

Action Name:	Notification		
Action Desc:	Date the DNR is notified of the discovery of the	ne contamination	
Action Cmnts:	Not reported		
Action Date:		tion Code:	2
Action Name:	RP Letter Sent		
Action Desc:	Date of letter to RP notifying of legal respons	ibilities associate	d
	with the discovery of contamination.		
Action Cmnts:	Not reported		
Action Date:		tion Code:	11
Action Name:	Activity Closed		
Action Desc:	Date the Closure Letter or No Further Action		TE:
	This is the ONLY action code that will close a	,	
Action Cmnts:	*** NR726 Closure from Commerce Data Inte	-	
Action Date:		tion Code:	30
Action Name:	Site Investigation Workplan Go Ahead (notice	. ,	0.110
Action Desc:	Date the DNR allows the RP to proceed with	out approval of th	ie SIWP.
	Either written or by phone call.		
Action Cmnts:	Not reported		05
Action Date:		tion Code:	35
Action Name:	Site Investigation Workplan Received (w/out	,	
Action Desc:	Date the DNR receives the Site Investigation		
	objectives of the investigation to determine the	e degree and ex	tent of
	contamination.		
Action Cmnts:	Not reported		40
Action Date:		tion Code:	43
Action Name:	Status Report Received	he 20, 00, 00 de	
Action Desc:	Date updates on progress are received. Can other interval.	be 30, 60, 90 da	ys or
Action Cmnts:	Not reported		
Action Date:	•	tion Code:	33
Action Name:	Tank Closure Environmental Site Assessmer		55
Action Desc:	Date that the DNR received an Environmenta		nt of a tank
Action Dese.	system (above-ground or underground) for ta		
	services which usually includes sample result		
Action Cmnts:	Not reported		
Action Date:	•	tion Code:	76
Action Name:	Activity Transferred to DSPS (formerly Comm		
Action Desc:	Oversight of medium or low risk petroleum cl		
	transferred to the WI Dept of Safety and Prof		S
	(DSPS). DSPS was part of the Dept of Comn		
Action Cmnts:	Not reported		
Action Date:	05/28/1998 Ac	tion Code:	37
Action Name:	SI Report Received (w/out Fee)		
Action Desc:	Date the DNR receives the Site Investigation	Report. Provides	3
	information regarding activities performed to	determine degree	e &
	extent of contamination and forming a basis f	or choosing the	
	appropriate remedial action.		
Action Cmnts:	Not reported		
Incident Date:	Not reported		
Report Date:	Not reported		
Spill Source:	Not reported		
Notify Flag:	Not reported		
DNR Investigate:			
Spill Cause:	Not reported		
Spill Color:	Not reported		
Spill Odor:	Not reported		
Physical Description	ion: Not reported		

## S102850575

Database(s)

EDR ID Number EPA ID Number

## PRESCOTT SCHOOL DIST - BUS GARAGE (Continued)

Spill Comments: Not reported Not reported Spill Comments: Spill Action Code: Not reported Spill Action Desc: Not reported Spill Action Cmmnts: Not reported Substance Desc: Gasoline - Unleaded and Leaded Amount Released: Not reported Release Code: Not reported Substance Desc: Diesel Fuel Amount Released: Not reported Release Code: Not reported 151864 Impact Number: Impact Code: 05 Impact Comments: Soil Contamination Impact Potential: Not reported Org. Flag: Ν Contact name: TIM RUNDQUIST Contact Address: Not reported Contact Addr2: Not reported Not reported Contact City,St,Zip: Contact Country: Not reported Comany Address: Role Desc: **RP** Contact/Agent Org. Flag: Y PRESCOTT SCHOOL DISTRICT Contact name: Contact Address: 1220 ST CROIX ST Contact Addr2: Not reported Contact City, St, Zip: PRESCOTT, WI 54021 UNITED STATES Contact Country: Comany Address: PRESCOTT, WI 54021 Role Desc: **Responsible Party** Org. Flag: Υ Contact name: WI DEPT OF SAFETY & PROFESSIONAL SERVICES (DSPS) Contact Address: 201 W WASHINGTON AVE PO BOX 8044 Contact Addr2: MADISON, WI 53703 Contact City,St,Zip: UNITED STATES Contact Country: Comany Address: MADISON, WI 53703 Role Desc: **Project Manager** 

### S102850575

#### Count: 21 records.

#### ORPHAN SUMMARY

City	EDR ID	Site Name	Site Address	Zip	Database(s)
PRESCOTT	1004796937	HOLST EXCAVATING INC	RT 1 BOX 317	54021	RCRA-CESQG, FINDS
PRESCOTT	1004796322	CLIFTON HIGHLANDS INC	RTE 1	54021	RCRA-CESQG, FINDS
PRESCOTT	U003479563		RT 1	54021	WI UST
PRESCOTT	U003451162		RT 1	54021	WI UST
PRESCOTT	U003815830		RT 1	54021	WI UST
PRESCOTT	U003499272		RT 1	54021	WI UST
PRESCOTT	U003828614		RT 1	54021	WIUST
PRESCOTT	U003808174		RT 1	54021	WI UST
PRESCOTT	U003810388		RT 1	54021	WI UST
PRESCOTT	U003813313		RT 1	54021	WI UST
PRESCOTT	U003455896		RT 1	54021	WI UST
PRESCOTT	U003827885		RT 1	54021	WI UST
PRESCOTT	U003828044		RT 1	54021	WI UST
PRESCOTT	1008375630	DEA DRUG LAB CLEANUP - PIERCE CNTY	1020 HWY 10	54021	RCRA-NonGen
PRESCOTT	1004797305	COMPU CLEANERS	1120 HWY 10	54021	RCRA-CESQG, FINDS, WI SHWIMS
PRESCOTT	1000282968	VALLEY MOTORS	HWY 10	54021	RCRA-CESQG, FINDS, WI SHWIMS
PRESCOTT	S111705346	WHITETAIL RIDGE ROAD PROJECT	1168TH ST	54021	WI SHWIMS
PRESCOTT	A100272769		12300 HWY 29	54021	WI AST
PRESCOTT	S110959894	RIVER CITY METAL	3941 HWY 35	54021	WI SWRCY
PRESCOTT	1011491500	ALLINA MEDICAL CLINIC - PRESCOTT	1400 NORTH ACRES RD	54021	RCRA-CESQG
PRESCOTT	1004798748	HOLST EXCAVATING INC	3941 STH 35	54021	RCRA-CESQG, WI MANIFEST, WI
					SPILLS, WI SHWIMS

To maintain currency of the following federal and state databases, EDR contacts the appropriate governmental agency on a monthly or quarterly basis, as required.

**Number of Days to Update:** Provides confirmation that EDR is reporting records that have been updated within 90 days from the date the government agency made the information available to the public.

#### STANDARD ENVIRONMENTAL RECORDS

#### Federal NPL site list

#### NPL: National Priority List

National Priorities List (Superfund). The NPL is a subset of CERCLIS and identifies over 1,200 sites for priority cleanup under the Superfund Program. NPL sites may encompass relatively large areas. As such, EDR provides polygon coverage for over 1,000 NPL site boundaries produced by EPA's Environmental Photographic Interpretation Center (EPIC) and regional EPA offices.

Date of Government Version: 05/08/2012 Date Data Arrived at EDR: 05/10/2012 Date Made Active in Reports: 05/15/2012 Number of Days to Update: 5 Source: EPA Telephone: N/A Last EDR Contact: 07/05/2012 Next Scheduled EDR Contact: 10/22/2012 Data Release Frequency: Quarterly

NPL Site Boundaries

Sources:

EPA's Environmental Photographic Interpretation Center (EPIC) Telephone: 202-564-7333

EPA Region 1 Telephone 617-918-1143

EPA Region 3 Telephone 215-814-5418

EPA Region 4 Telephone 404-562-8033

EPA Region 5 Telephone 312-886-6686

EPA Region 10 Telephone 206-553-8665

#### Proposed NPL: Proposed National Priority List Sites

A site that has been proposed for listing on the National Priorities List through the issuance of a proposed rule in the Federal Register. EPA then accepts public comments on the site, responds to the comments, and places on the NPL those sites that continue to meet the requirements for listing.

EPA Region 6

EPA Region 7

EPA Region 8

**EPA Region 9** 

Telephone: 214-655-6659

Telephone: 913-551-7247

Telephone: 303-312-6774

Telephone: 415-947-4246

Date of Government Version: 03/30/2012 Date Data Arrived at EDR: 04/05/2012 Date Made Active in Reports: 05/15/2012 Number of Days to Update: 40

Source: EPA Telephone: N/A Last EDR Contact: 07/05/2012 Next Scheduled EDR Contact: 10/22/2012 Data Release Frequency: Quarterly

#### NPL LIENS: Federal Superfund Liens

Federal Superfund Liens. Under the authority granted the USEPA by CERCLA of 1980, the USEPA has the authority to file liens against real property in order to recover remedial action expenditures or when the property owner received notification of potential liability. USEPA compiles a listing of filed notices of Superfund Liens.

Date of Government Version: 10/15/1991 Date Data Arrived at EDR: 02/02/1994 Date Made Active in Reports: 03/30/1994 Number of Days to Update: 56 Source: EPA Telephone: 202-564-4267 Last EDR Contact: 08/15/2011 Next Scheduled EDR Contact: 11/28/2011 Data Release Frequency: No Update Planned

#### Federal Delisted NPL site list

DELISTED NPL: National Priority List Deletions

The National Oil and Hazardous Substances Pollution Contingency Plan (NCP) establishes the criteria that the EPA uses to delete sites from the NPL. In accordance with 40 CFR 300.425.(e), sites may be deleted from the NPL where no further response is appropriate.

Date of Government Version: 03/30/2012 Date Data Arrived at EDR: 04/05/2012 Date Made Active in Reports: 05/15/2012 Number of Days to Update: 40 Source: EPA Telephone: N/A Last EDR Contact: 07/05/2012 Next Scheduled EDR Contact: 10/22/2012 Data Release Frequency: Quarterly

#### Federal CERCLIS list

CERCLIS: Comprehensive Environmental Response, Compensation, and Liability Information System CERCLIS contains data on potentially hazardous waste sites that have been reported to the USEPA by states, municipalities, private companies and private persons, pursuant to Section 103 of the Comprehensive Environmental Response, Compensation, and Liability Act (CERCLA). CERCLIS contains sites which are either proposed to or on the National Priorities List (NPL) and sites which are in the screening and assessment phase for possible inclusion on the NPL.

Date of Government Version: 12/27/2011 Date Data Arrived at EDR: 02/27/2012 Date Made Active in Reports: 03/12/2012 Number of Days to Update: 14 Source: EPA Telephone: 703-412-9810 Last EDR Contact: 07/05/2012 Next Scheduled EDR Contact: 09/10/2012 Data Release Frequency: Quarterly

## FEDERAL FACILITY: Federal Facility Site Information listing

A listing of National Priority List (NPL) and Base Realignment and Closure (BRAC) sites found in the Comprehensive Environmental Response, Compensation and Liability Information System (CERCLIS) Database where EPA Federal Facilities Restoration and Reuse Office is involved in cleanup activities.

Date of Government Version: 12/10/2010 Date Data Arrived at EDR: 01/11/2011 Date Made Active in Reports: 02/16/2011 Number of Days to Update: 36 Source: Environmental Protection Agency Telephone: 703-603-8704 Last EDR Contact: 07/13/2012 Next Scheduled EDR Contact: 10/22/2012 Data Release Frequency: Varies

#### Federal CERCLIS NFRAP site List

#### CERCLIS-NFRAP: CERCLIS No Further Remedial Action Planned

Archived sites are sites that have been removed and archived from the inventory of CERCLIS sites. Archived status indicates that, to the best of EPA's knowledge, assessment at a site has been completed and that EPA has determined no further steps will be taken to list this site on the National Priorities List (NPL), unless information indicates this decision was not appropriate or other considerations require a recommendation for listing at a later time. This decision does not necessarily mean that there is no hazard associated with a given site; it only means that, based upon available information, the location is not judged to be a potential NPL site.

Date of Government Version: 12/28/2011 Date Data Arrived at EDR: 02/27/2012 Date Made Active in Reports: 03/12/2012 Number of Days to Update: 14 Source: EPA Telephone: 703-412-9810 Last EDR Contact: 07/05/2012 Next Scheduled EDR Contact: 09/10/2012 Data Release Frequency: Quarterly

#### Federal RCRA CORRACTS facilities list

CORRACTS: Corrective Action Report

CORRACTS identifies hazardous waste handlers with RCRA corrective action activity.

Date of Government Version: 08/19/2011 Date Data Arrived at EDR: 08/31/2011 Date Made Active in Reports: 01/10/2012 Number of Days to Update: 132 Source: EPA Telephone: 800-424-9346 Last EDR Contact: 05/15/2012 Next Scheduled EDR Contact: 08/27/2012 Data Release Frequency: Quarterly

### Federal RCRA non-CORRACTS TSD facilities list

RCRA-TSDF: RCRA - Treatment, Storage and Disposal

RCRAInfo is EPA's comprehensive information system, providing access to data supporting the Resource Conservation and Recovery Act (RCRA) of 1976 and the Hazardous and Solid Waste Amendments (HSWA) of 1984. The database includes selective information on sites which generate, transport, store, treat and/or dispose of hazardous waste as defined by the Resource Conservation and Recovery Act (RCRA). Transporters are individuals or entities that move hazardous waste from the generator offsite to a facility that can recycle, treat, store, or dispose of the waste. TSDFs treat, store, or dispose of the waste.

Date of Government Version: 03/15/2012 Date Data Arrived at EDR: 04/04/2012 Date Made Active in Reports: 05/15/2012 Number of Days to Update: 41 Source: Environmental Protection Agency Telephone: 312-886-6186 Last EDR Contact: 07/02/2012 Next Scheduled EDR Contact: 10/15/2012 Data Release Frequency: Quarterly

### Federal RCRA generators list

## RCRA-LQG: RCRA - Large Quantity Generators

RCRAInfo is EPA's comprehensive information system, providing access to data supporting the Resource Conservation and Recovery Act (RCRA) of 1976 and the Hazardous and Solid Waste Amendments (HSWA) of 1984. The database includes selective information on sites which generate, transport, store, treat and/or dispose of hazardous waste as defined by the Resource Conservation and Recovery Act (RCRA). Large quantity generators (LQGs) generate over 1,000 kilograms (kg) of hazardous waste, or over 1 kg of acutely hazardous waste per month.

Date of Government Version: 03/15/2012 Date Data Arrived at EDR: 04/04/2012 Date Made Active in Reports: 05/15/2012 Number of Days to Update: 41 Source: Environmental Protection Agency Telephone: 312-886-6186 Last EDR Contact: 07/02/2012 Next Scheduled EDR Contact: 10/15/2012 Data Release Frequency: Quarterly

### RCRA-SQG: RCRA - Small Quantity Generators

RCRAInfo is EPA's comprehensive information system, providing access to data supporting the Resource Conservation and Recovery Act (RCRA) of 1976 and the Hazardous and Solid Waste Amendments (HSWA) of 1984. The database includes selective information on sites which generate, transport, store, treat and/or dispose of hazardous waste as defined by the Resource Conservation and Recovery Act (RCRA). Small quantity generators (SQGs) generate between 100 kg and 1,000 kg of hazardous waste per month.

Date of Government Version: 03/15/2012 Date Data Arrived at EDR: 04/04/2012 Date Made Active in Reports: 05/15/2012 Number of Days to Update: 41 Source: Environmental Protection Agency Telephone: 312-886-6186 Last EDR Contact: 07/02/2012 Next Scheduled EDR Contact: 10/15/2012 Data Release Frequency: Quarterly

### RCRA-CESQG: RCRA - Conditionally Exempt Small Quantity Generators

RCRAInfo is EPA's comprehensive information system, providing access to data supporting the Resource Conservation and Recovery Act (RCRA) of 1976 and the Hazardous and Solid Waste Amendments (HSWA) of 1984. The database includes selective information on sites which generate, transport, store, treat and/or dispose of hazardous waste as defined by the Resource Conservation and Recovery Act (RCRA). Conditionally exempt small quantity generators (CESQGs) generate less than 100 kg of hazardous waste, or less than 1 kg of acutely hazardous waste per month.

Date of Government Version: 03/15/2012 Date Data Arrived at EDR: 04/04/2012 Date Made Active in Reports: 05/15/2012 Number of Days to Update: 41 Source: Environmental Protection Agency Telephone: 312-886-6186 Last EDR Contact: 07/02/2012 Next Scheduled EDR Contact: 10/15/2012 Data Release Frequency: Varies

#### Federal institutional controls / engineering controls registries

#### US ENG CONTROLS: Engineering Controls Sites List

A listing of sites with engineering controls in place. Engineering controls include various forms of caps, building foundations, liners, and treatment methods to create pathway elimination for regulated substances to enter environmental media or effect human health.

Date of Government Version: 12/30/2011 Date Data Arrived at EDR: 12/30/2011 Date Made Active in Reports: 01/10/2012 Number of Days to Update: 11

Source: Environmental Protection Agency Telephone: 703-603-0695 Last EDR Contact: 06/11/2012 Next Scheduled EDR Contact: 09/24/2012 Data Release Frequency: Varies

#### US INST CONTROL: Sites with Institutional Controls

A listing of sites with institutional controls in place. Institutional controls include administrative measures, such as groundwater use restrictions, construction restrictions, property use restrictions, and post remediation care requirements intended to prevent exposure to contaminants remaining on site. Deed restrictions are generally required as part of the institutional controls.

Date of Government Version: 12/30/2011 Date Data Arrived at EDR: 12/30/2011 Date Made Active in Reports: 01/10/2012 Number of Days to Update: 11 Source: Environmental Protection Agency Telephone: 703-603-0695 Last EDR Contact: 06/11/2012 Next Scheduled EDR Contact: 09/24/2012 Data Release Frequency: Varies

## Federal ERNS list

ERNS: Emergency Response Notification System

Emergency Response Notification System. ERNS records and stores information on reported releases of oil and hazardous substances.

Date of Government Version: 04/02/2012 Date Data Arrived at EDR: 04/03/2012 Date Made Active in Reports: 06/14/2012 Number of Days to Update: 72 Source: National Response Center, United States Coast Guard Telephone: 202-267-2180 Last EDR Contact: 07/02/2012 Next Scheduled EDR Contact: 10/15/2012 Data Release Frequency: Annually

## State- and tribal - equivalent CERCLIS

WI SHWS: Hazard Ranking List

State Hazardous Waste Sites. State hazardous waste site records are the states' equivalent to CERCLIS. These sites may or may not already be listed on the federal CERCLIS list. Priority sites planned for cleanup using state funds (state equivalent of Superfund) are identified along with sites where cleanup will be paid for by potentially responsible parties. Available information varies by state.

Date of Government Version: 11/30/1994 Date Data Arrived at EDR: 02/10/1995 Date Made Active in Reports: 03/01/1995 Number of Days to Update: 19 Source: Department of Natural Resources Telephone: 608-266-2632 Last EDR Contact: 07/02/2012 Next Scheduled EDR Contact: 10/15/2012 Data Release Frequency: No Update Planned

#### MN SHWS: Superfund Site Information Listing

The SRS database includes all sites that the State Superfund Program is dealing with or has dealt with. The Superfund Program identifies, investigates and determines appropriate cleanup plans for abandoned or uncontrolled hazardous waste sites where a release or potential release of a hazardous substance poses a risk to human health or the environment.

Date of Government Version: 01/11/2012 Date Data Arrived at EDR: 03/14/2012 Date Made Active in Reports: 04/18/2012 Number of Days to Update: 35 Source: Minnesota Pollution Control Agency Telephone: 651-296-6300 Last EDR Contact: 06/15/2012 Next Scheduled EDR Contact: 09/24/2012 Data Release Frequency: Annually

#### State and tribal landfill and/or solid waste disposal site lists

#### WI SWF/LF: List of Licensed Landfills

Solid Waste Facilities/Landfill Sites. SWF/LF type records typically contain an inventory of solid waste disposal facilities or landfills in a particular state. Depending on the state, these may be active or inactive facilities or open dumps that failed to meet RCRA Subtitle D Section 4004 criteria for solid waste landfills or disposal sites.

Date of Government Version: 04/12/2012	Source: Department of Natural Resources
Date Data Arrived at EDR: 04/17/2012	Telephone: 608-267-7557
Date Made Active in Reports: 05/17/2012	Last EDR Contact: 07/02/2012
Number of Days to Update: 30	Next Scheduled EDR Contact: 10/15/2012
	Data Release Frequency: Semi-Annually

#### MN SWF/LF: Permitted Solid Waste Disposal Facilities

Solid Waste Facilities/Landfill Sites. SWF/LF type records typically contain an inventory of solid waste disposal facilities or landfills in a particular state. Depending on the state, these may be active or inactive facilities or open dumps that failed to meet RCRA Subtitle D Section 4004 criteria for solid waste landfills or disposal sites.

Date of Government Version: 05/01/2012 Date Data Arrived at EDR: 05/15/2012 Date Made Active in Reports: 06/22/2012 Number of Days to Update: 38 Source: Minnesota Pollution Control Agency Telephone: 651-296-7276 Last EDR Contact: 05/15/2012 Next Scheduled EDR Contact: 08/27/2012 Data Release Frequency: Varies

#### WI WDS: Registry of Waste Disposal Sites

The registry was created by the DNR to serve as a comprehensive listing of all sites where solid or hazardous wastes have been or may have been deposited.

Date of Government Version: 12/22/2011 Date Data Arrived at EDR: 01/06/2012 Date Made Active in Reports: 02/10/2012 Number of Days to Update: 35 Source: Department of Natural Resources Telephone: 608-266-2632 Last EDR Contact: 07/05/2012 Next Scheduled EDR Contact: 10/15/2012 Data Release Frequency: No Update Planned

WI SHWIMS: Solid & Hazardous Waste Information Management System

Information on sites, and facilities operating at sites, that are regulated by the Waste Management program

Date of Government Version: 04/05/2012 Date Data Arrived at EDR: 04/05/2012	Source: Department of Natural Resources Telephone: 608-266-2414
Date Made Active in Reports: 05/01/2012	Last EDR Contact: 07/05/2012
Number of Days to Update: 26	Next Scheduled EDR Contact: 10/15/2012 Data Release Frequency: Quarterly

#### State and tribal leaking storage tank lists

#### WI LUST: Leaking Underground Storage Tank Database

Leaking Underground Storage Tank Incident Reports. LUST records contain an inventory of reported leaking underground storage tank incidents. Not all states maintain these records, and the information stored varies by state.

Date of Government Version: 03/21/2012 Date Data Arrived at EDR: 04/11/2012 Date Made Active in Reports: 05/29/2012 Number of Days to Update: 48 Source: Department of Natural Resources Telephone: 608-261-6422 Last EDR Contact: 07/13/2012 Next Scheduled EDR Contact: 10/22/2012 Data Release Frequency: Quarterly

#### MN LUST: Leak Sites

Leaking Underground Storage Tank Incident Reports. LUST records contain an inventory of reported leaking underground storage tank incidents. Not all states maintain these records, and the information stored varies by state.

D D	Date of Government Version: 05/01/2012 Date Data Arrived at EDR: 05/15/2012 Date Made Active in Reports: 06/22/2012 Number of Days to Update: 38	Source: Minnesota Pollution Control Agency Telephone: 651-296-6300 Last EDR Contact: 06/22/2012 Next Scheduled EDR Contact: 08/27/2012 Data Release Frequency: Semi-Annually
	ST: Leaking Aboveground Storage Tank Listin A listing of leaking aboveground storage tank si	
D D	Date of Government Version: 03/21/2012 Date Data Arrived at EDR: 04/11/2012 Date Made Active in Reports: 05/29/2012 Number of Days to Update: 48	Source: Department of Natural Resources Telephone: 608-261-6422 Last EDR Contact: 07/13/2012 Next Scheduled EDR Contact: 10/22/2012 Data Release Frequency: Varies
	ST: Leaking Aboveground Storage Tanks A listing of leaking aboveground storage tanks.	
D D	Date of Government Version: 05/01/2012 Date Data Arrived at EDR: 05/15/2012 Date Made Active in Reports: 06/22/2012 Number of Days to Update: 38	Source: Pollution Control Agency Telephone: 651-296-6300 Last EDR Contact: 06/22/2012 Next Scheduled EDR Contact: 08/27/2012 Data Release Frequency: Semi-Annually
	N LUST R9: Leaking Underground Storage Ta .USTs on Indian land in Arizona, California, Ne	
D D	Date of Government Version: 05/25/2012 Date Data Arrived at EDR: 05/25/2012 Date Made Active in Reports: 07/16/2012 Jumber of Days to Update: 52	Source: Environmental Protection Agency Telephone: 415-972-3372 Last EDR Contact: 04/30/2012 Next Scheduled EDR Contact: 08/13/2012 Data Release Frequency: Quarterly
	N LUST R4: Leaking Underground Storage Ta .USTs on Indian land in Florida, Mississippi an	
D D	Date of Government Version: 12/14/2011 Date Data Arrived at EDR: 12/15/2011 Date Made Active in Reports: 01/10/2012 Number of Days to Update: 26	Source: EPA Region 4 Telephone: 404-562-8677 Last EDR Contact: 04/30/2012 Next Scheduled EDR Contact: 08/13/2012 Data Release Frequency: Semi-Annually
	N LUST R10: Leaking Underground Storage T .USTs on Indian land in Alaska, Idaho, Oregon	
D D	Date of Government Version: 05/07/2012 Date Data Arrived at EDR: 05/08/2012 Date Made Active in Reports: 07/10/2012 Number of Days to Update: 63	Source: EPA Region 10 Telephone: 206-553-2857 Last EDR Contact: 04/30/2012 Next Scheduled EDR Contact: 08/13/2012 Data Release Frequency: Quarterly
	N LUST R1: Leaking Underground Storage Ta A listing of leaking underground storage tank lo	
	Date of Government Version: 04/12/2012	Source: EPA Region 1

Date Data Arrived at EDR: 05/09/2012 Telephone: 617-918-1313 Date Made Active in Reports: 07/10/2012 Last EDR Contact: 05/01/2012 Next Scheduled EDR Contact: 08/13/2012 Data Release Frequency: Varies

Number of Days to Update: 62

INDIAN LUST R6: Leaking Underground Storage T LUSTs on Indian land in New Mexico and Okla		
Date of Government Version: 09/12/2011 Date Data Arrived at EDR: 09/13/2011 Date Made Active in Reports: 11/11/2011 Number of Days to Update: 59	Source: EPA Region 6 Telephone: 214-665-6597 Last EDR Contact: 04/23/2012 Next Scheduled EDR Contact: 08/13/2012 Data Release Frequency: Varies	
INDIAN LUST R7: Leaking Underground Storage Tanks on Indian Land LUSTs on Indian land in Iowa, Kansas, and Nebraska		
Date of Government Version: 02/07/2012 Date Data Arrived at EDR: 02/17/2012 Date Made Active in Reports: 05/15/2012 Number of Days to Update: 88	Source: EPA Region 7 Telephone: 913-551-7003 Last EDR Contact: 04/30/2012 Next Scheduled EDR Contact: 08/13/2012 Data Release Frequency: Varies	
INDIAN LUST R8: Leaking Underground Storage Tanks on Indian Land LUSTs on Indian land in Colorado, Montana, North Dakota, South Dakota, Utah and Wyoming.		
Date of Government Version: 08/18/2011	Source: EPA Region 8	

Date of Government version. 06/16/2011	Source. LFA Region o
Date Data Arrived at EDR: 08/19/2011	Telephone: 303-312-6271
Date Made Active in Reports: 09/13/2011	Last EDR Contact: 04/30/2012
Number of Days to Update: 25	Next Scheduled EDR Contact: 08/13/2012
	Data Release Frequency: Quarterly

#### State and tribal registered storage tank lists

WI UST: Registered Underground Storage Tanks

Registered Underground Storage Tanks. UST's are regulated under Subtitle I of the Resource Conservation and Recovery Act (RCRA) and must be registered with the state department responsible for administering the UST program. Available information varies by state program.

Date of Government Version: 04/27/2012 Date Data Arrived at EDR: 05/03/2012 Date Made Active in Reports: 05/25/2012 Number of Days to Update: 22 Source: Department of Commerce Telephone: 608-266-7874 Last EDR Contact: 06/21/2012 Next Scheduled EDR Contact: 10/01/2012 Data Release Frequency: Quarterly

#### MN UST: Underground Storage Tank Database

Registered Underground Storage Tanks. UST's are regulated under Subtitle I of the Resource Conservation and Recovery Act (RCRA) and must be registered with the state department responsible for administering the UST program. Available information varies by state program.

Date of Government Version: 05/01/2012 Date Data Arrived at EDR: 05/15/2012 Date Made Active in Reports: 06/22/2012 Number of Days to Update: 38 Source: Minnesota Pollution Control Agency Telephone: 651-649-5451 Last EDR Contact: 06/22/2012 Next Scheduled EDR Contact: 08/27/2012 Data Release Frequency: Varies

#### WI AST: Tanks Database

Aboveground storage tank site locations.

Date of Government Version: 04/27/2012 Date Data Arrived at EDR: 05/03/2012 Date Made Active in Reports: 05/25/2012 Number of Days to Update: 22 Source: Department of Commerce Telephone: 608-266-7874 Last EDR Contact: 06/21/2012 Next Scheduled EDR Contact: 10/01/2012 Data Release Frequency: Quarterly

MN AST: Aboveground Storage Tanks Registered Aboveground Storage Tanks.	
Date of Government Version: 05/01/2012 Date Data Arrived at EDR: 05/15/2012 Date Made Active in Reports: 06/22/2012 Number of Days to Update: 38	Source: Minnesota Pollution Control Agency Telephone: 651-296-0930 Last EDR Contact: 06/22/2012 Next Scheduled EDR Contact: 08/27/2012 Data Release Frequency: Semi-Annually
INDIAN UST R5: Underground Storage Tanks on In The Indian Underground Storage Tank (UST) land in EPA Region 5 (Michigan, Minnesota an	database provides information about underground storage tanks on Indian
Date of Government Version: 02/28/2012 Date Data Arrived at EDR: 02/29/2012 Date Made Active in Reports: 05/15/2012 Number of Days to Update: 76	Source: EPA Region 5 Telephone: 312-886-6136 Last EDR Contact: 04/30/2012 Next Scheduled EDR Contact: 08/13/2012 Data Release Frequency: Varies
	ndian Land database provides information about underground storage tanks on Indian assachusetts, New Hampshire, Rhode Island, Vermont and ten Tribal
Date of Government Version: 04/12/2012 Date Data Arrived at EDR: 05/02/2012 Date Made Active in Reports: 07/16/2012 Number of Days to Update: 75	Source: EPA, Region 1 Telephone: 617-918-1313 Last EDR Contact: 05/01/2012 Next Scheduled EDR Contact: 08/13/2012 Data Release Frequency: Varies
INDIAN UST R10: Underground Storage Tanks on The Indian Underground Storage Tank (UST) land in EPA Region 10 (Alaska, Idaho, Oregor	database provides information about underground storage tanks on Indian
Date of Government Version: 05/07/2012 Date Data Arrived at EDR: 05/08/2012 Date Made Active in Reports: 07/16/2012 Number of Days to Update: 69	Source: EPA Region 10 Telephone: 206-553-2857 Last EDR Contact: 04/30/2012 Next Scheduled EDR Contact: 08/13/2012 Data Release Frequency: Quarterly
INDIAN UST R6: Underground Storage Tanks on In The Indian Underground Storage Tank (UST) land in EPA Region 6 (Louisiana, Arkansas, C	database provides information about underground storage tanks on Indian
Date of Government Version: 05/10/2011 Date Data Arrived at EDR: 05/11/2011 Date Made Active in Reports: 06/14/2011 Number of Days to Update: 34	Source: EPA Region 6 Telephone: 214-665-7591 Last EDR Contact: 04/23/2012 Next Scheduled EDR Contact: 08/13/2012 Data Release Frequency: Semi-Annually
	ndian Land database provides information about underground storage tanks on Indian gia, Kentucky, Mississippi, North Carolina, South Carolina, Tennessee
Date of Government Version: 12/14/2011 Date Data Arrived at EDR: 12/15/2011 Date Made Active in Reports: 01/10/2012 Number of Days to Update: 26	Source: EPA Region 4 Telephone: 404-562-9424 Last EDR Contact: 04/30/2012 Next Scheduled EDR Contact: 08/13/2012 Data Release Frequency: Semi-Annually

## INDIAN UST R9: Underground Storage Tanks on Indian Land

The Indian Underground Storage Tank (UST) database provides information about underground storage tanks on Indian land in EPA Region 9 (Arizona, California, Hawaii, Nevada, the Pacific Islands, and Tribal Nations).

Date of Government Version: 11/28/2011 Date Data Arrived at EDR: 11/29/2011 Date Made Active in Reports: 01/10/2012 Number of Days to Update: 42 Source: EPA Region 9 Telephone: 415-972-3368 Last EDR Contact: 04/30/2012 Next Scheduled EDR Contact: 08/13/2012 Data Release Frequency: Quarterly

INDIAN UST R8: Underground Storage Tanks on Indian Land

The Indian Underground Storage Tank (UST) database provides information about underground storage tanks on Indian land in EPA Region 8 (Colorado, Montana, North Dakota, South Dakota, Utah, Wyoming and 27 Tribal Nations).

Date of Government Version: 08/18/2011	Source: EPA Region 8
Date Data Arrived at EDR: 08/19/2011	Telephone: 303-312-6137
Date Made Active in Reports: 09/13/2011	Last EDR Contact: 04/30/2012
Number of Days to Update: 25	Next Scheduled EDR Contact: 08/13/2012
	Data Release Frequency: Quarterly

### INDIAN UST R7: Underground Storage Tanks on Indian Land

The Indian Underground Storage Tank (UST) database provides information about underground storage tanks on Indian land in EPA Region 7 (Iowa, Kansas, Missouri, Nebraska, and 9 Tribal Nations).

Date of Government Version: 02/07/2012	
Date Data Arrived at EDR: 02/17/2012	
Date Made Active in Reports: 05/15/2012	
Number of Days to Update: 88	

Source: EPA Region 7 Telephone: 913-551-7003 Last EDR Contact: 04/30/2012 Next Scheduled EDR Contact: 08/13/2012 Data Release Frequency: Varies

### FEMA UST: Underground Storage Tank Listing

A listing of all FEMA owned underground storage tanks.

Date of Government Version: 01/01/2010 Date Data Arrived at EDR: 02/16/2010 Date Made Active in Reports: 04/12/2010 Number of Days to Update: 55 Source: FEMA Telephone: 202-646-5797 Last EDR Contact: 07/12/2012 Next Scheduled EDR Contact: 10/29/2012 Data Release Frequency: Varies

### State and tribal institutional control / engineering control registries

#### WI CRS: Closed Remediation Sites

A Closed Remediation Site is parcel of land at which the groundwater has become contaminated and which is affected by a particular type of legal restriction. Specifically, certain steps have been taken to stabilize/remediate the contamination, and the state is satisfied that no further efforts are necessary provided that the property is not used for certain purposes.

Date of Government Version: 05/22/2012 Date Data Arrived at EDR: 05/25/2012 Date Made Active in Reports: 06/26/2012 Number of Days to Update: 32 Source: Department of Natural Resources Telephone: 608-267-0554 Last EDR Contact: 05/25/2012 Next Scheduled EDR Contact: 09/03/2012 Data Release Frequency: Semi-Annually

### WI AUL: Deed Restriction at Closeout Sites

Date a deed restriction is recorded at the Register of Deeds office for a property. Extent of soil contamination is known but impracticable to remove now or an engineering control is required to be maintained or NR720 industrial stds are applied. Restricts property use or requires future actions.

Date of Government Version: 03/21/2012 Date Data Arrived at EDR: 04/11/2012 Date Made Active in Reports: 05/29/2012 Number of Days to Update: 48 Source: Department of Natural Resources Telephone: 608-261-6422 Last EDR Contact: 07/13/2012 Next Scheduled EDR Contact: 10/22/2012 Data Release Frequency: Quarterly

#### State and tribal voluntary cleanup sites

WI VCP: Voluntary Party Liability Exemption Sites The Voluntary Party Liability Exemption is an elective environmental cleanup program. Interested persons who meet the definition of "voluntary party" are eligible to apply. A "voluntary party" is any person who submits an application and pays all the necessary fees.	
Date of Government Version: 03/21/2012 Date Data Arrived at EDR: 04/11/2012 Date Made Active in Reports: 05/29/2012 Number of Days to Update: 48	Source: Department of Natural Resources Telephone: 608-261-6422 Last EDR Contact: 07/13/2012 Next Scheduled EDR Contact: 10/22/2012 Data Release Frequency: Varies
INDIAN VCP R7: Voluntary Cleanup Priority Lisitn A listing of voluntary cleanup priority sites loc	
Date of Government Version: 03/20/2008 Date Data Arrived at EDR: 04/22/2008 Date Made Active in Reports: 05/19/2008 Number of Days to Update: 27	Source: EPA, Region 7 Telephone: 913-551-7365 Last EDR Contact: 04/20/2009 Next Scheduled EDR Contact: 07/20/2009 Data Release Frequency: Varies
MN VIC: Voluntary Investigation and Cleanup Pro Voluntary Investigation and Cleanup (VIC) Pr	
Date of Government Version: 01/11/2012 Date Data Arrived at EDR: 03/14/2012 Date Made Active in Reports: 04/18/2012 Number of Days to Update: 35	Source: Minnesota Pollution Control Agency Telephone: 651-296-7291 Last EDR Contact: 06/15/2012 Next Scheduled EDR Contact: 09/24/2012 Data Release Frequency: Quarterly
INDIAN VCP R1: Voluntary Cleanup Priority Listin A listing of voluntary cleanup priority sites loc	
Date of Government Version: 02/17/2012 Date Data Arrived at EDR: 04/03/2012 Date Made Active in Reports: 05/15/2012 Number of Days to Update: 42	Source: EPA, Region 1 Telephone: 617-918-1102 Last EDR Contact: 07/02/2012 Next Scheduled EDR Contact: 10/15/2012 Data Release Frequency: Varies
State and tribal Brownfields sites	
WI BEAP: Brownfields Environmental Assessment Program The Brownfields Environmental Assessment Program (BEAP) was a federal program that assisted municipalities with Environmental Site Assessments (ESA's) for tax delinquent or bankrupt properties, or properties a local government acquired for redevelopment. Using federal dollars, site assessments were conducted by Department of Natural Resources (DNR) staff to determine if the properties were contaminated	

Date of Government Version: 12/31/2000Source: Department of Natural ResourcesDate Data Arrived at EDR: 05/29/2001Telephone: 608-266-1618Date Made Active in Reports: 06/29/2001Last EDR Contact: 08/17/2009Number of Days to Update: 31Next Scheduled EDR Contact: 11/16/2009Data Release Frequency: No Update Planned

#### MN BROWNFIELDS: Petroleum Brownfields Program Sites

(DNR) staff to determine if the properties were contaminated.

Purchasing, selling, or developing property can present a special set of obstacles if the property is contaminated with chemicals. The Petroleum Brownfields Program is one of several programs within the Minnesota Pollution Control Agency (MPCA) designed to help people address these obstacles. The purpose of the Petroleum Brownfields Program is to provide the technical assistance and liability assurance needed to expedite and facilitate the development, transfer, investigation and/or cleanup of property that is contaminated with petroleum.

Date of Government Version: 09/30/2011 Date Data Arrived at EDR: 02/24/2012 Date Made Active in Reports: 03/22/2012 Number of Days to Update: 27 Source: Pollution Control Agency Telephone: 651-296-7999 Last EDR Contact: 05/21/2012 Next Scheduled EDR Contact: 09/03/2012 Data Release Frequency: Varies

### WI BROWNFIELDS: Brownfields Site Locations Listing

A listing of brownfields sites included in the BRRTS database. Brownfields are abandoned, idle or underused commercial or industrial properties, where the expansion or redevelopment is hindered by real or perceived contamination. Brownfields vary in size, location, age, and past use -- they can be anything from a five-hundred acre automobile assembly plant to a small, abandoned corner gas station.

Date of Government Version: 03/21/2012 Date Data Arrived at EDR: 04/11/2012 Date Made Active in Reports: 05/29/2012 Number of Days to Update: 48 Source: Department of Natural Resources Telephone: 608-266-3084 Last EDR Contact: 07/13/2012 Next Scheduled EDR Contact: 10/22/2012 Data Release Frequency: Quarterly

## ADDITIONAL ENVIRONMENTAL RECORDS

### Local Brownfield lists

US BROWNFIELDS: A Listing of Brownfields Sites

Brownfields are real property, the expansion, redevelopment, or reuse of which may be complicated by the presence or potential presence of a hazardous substance, pollutant, or contaminant. Cleaning up and reinvesting in these properties takes development pressures off of undeveloped, open land, and both improves and protects the environment. Assessment, Cleanup and Redevelopment Exchange System (ACRES) stores information reported by EPA Brownfields grant recipients on brownfields properties assessed or cleaned up with grant funding as well as information on Targeted Brownfields Assessments performed by EPA Regions. A listing of ACRES Brownfield sites is obtained from Cleanups in My Community. Cleanups in My Community provides information on Brownfields properties for which information is reported back to EPA, as well as areas served by Brownfields grant programs.

Date of Government Version: 06/27/2011 Date Data Arrived at EDR: 06/27/2011 Date Made Active in Reports: 09/13/2011 Number of Days to Update: 78 Source: Environmental Protection Agency Telephone: 202-566-2777 Last EDR Contact: 06/25/2012 Next Scheduled EDR Contact: 10/08/2012 Data Release Frequency: Semi-Annually

### Local Lists of Landfill / Solid Waste Disposal Sites

#### **ODI: Open Dump Inventory**

An open dump is defined as a disposal facility that does not comply with one or more of the Part 257 or Part 258 Subtitle D Criteria.

Date of Government Version: 06/30/1985
Date Data Arrived at EDR: 08/09/2004
Date Made Active in Reports: 09/17/2004
Number of Days to Update: 39

Source: Environmental Protection Agency Telephone: 800-424-9346 Last EDR Contact: 06/09/2004 Next Scheduled EDR Contact: N/A Data Release Frequency: No Update Planned

DEBRIS REGION 9: Torres Martinez Reservation Illegal Dump Site Locations

A listing of illegal dump sites location on the Torres Martinez Indian Reservation located in eastern Riverside County and northern Imperial County, California.

Date of Government Version: 01/12/2009	Source: EPA, Region 9
Date Data Arrived at EDR: 05/07/2009	Telephone: 415-947-4219
Date Made Active in Reports: 09/21/2009	Last EDR Contact: 07/03/2012
Number of Days to Update: 137	Next Scheduled EDR Contact: 10/08/2012
	Data Release Frequency: No Update Planned

WI SWRCY: Recycling Center Listing A listing of recycling center locations.	
Date of Government Version: 03/14/2012 Date Data Arrived at EDR: 03/16/2012 Date Made Active in Reports: 04/24/2012 Number of Days to Update: 39	Source: Solid & Hazardous Waste Education center Telephone: 608-262-0936 Last EDR Contact: 07/13/2012 Next Scheduled EDR Contact: 10/29/2012 Data Release Frequency: Varies
MN SWRCY: Recycling Facilities A listing of companies that accept commercial	quantities of recyclable materials.
Date of Government Version: 05/15/2012 Date Data Arrived at EDR: 05/16/2012 Date Made Active in Reports: 06/22/2012 Number of Days to Update: 37	Source: Pollution Control Agency Telephone: 651-296-6300 Last EDR Contact: 05/15/2012 Next Scheduled EDR Contact: 08/27/2012 Data Release Frequency: Varies
INDIAN ODI: Report on the Status of Open Dumps on Indian Lands Location of open dumps on Indian land.	
Date of Government Version: 12/31/1998 Date Data Arrived at EDR: 12/03/2007 Date Made Active in Reports: 01/24/2008 Number of Days to Update: 52	Source: Environmental Protection Agency Telephone: 703-308-8245 Last EDR Contact: 05/07/2012 Next Scheduled EDR Contact: 08/20/2012 Data Release Frequency: Varies

## Local Lists of Hazardous waste / Contaminated Sites

#### US CDL: Clandestine Drug Labs

A listing of clandestine drug lab locations. The U.S. Department of Justice ("the Department") provides this web site as a public service. It contains addresses of some locations where law enforcement agencies reported they found chemicals or other items that indicated the presence of either clandestine drug laboratories or dumpsites. In most cases, the source of the entries is not the Department, and the Department has not verified the entry and does not guarantee its accuracy. Members of the public must verify the accuracy of all entries by, for example, contacting local law enforcement and local health departments.

Date of Government Version: 03/16/2012	Source: Drug Enforcement Administration
Date Data Arrived at EDR: 06/12/2012	Telephone: 202-307-1000
Date Made Active in Reports: 07/16/2012	Last EDR Contact: 06/04/2012
Number of Days to Update: 34	Next Scheduled EDR Contact: 09/17/2012
	Data Release Frequency: Quarterly

#### WI ERP: Environmental Repair Program Database

Environmental Repair Program sites are sites other than LUST's that have contaminated soil and/or groundwater. Often, these are old historic releases to the environment.

Date of Government Version: 03/21/2012	
Date Data Arrived at EDR: 04/11/2012	
Date Made Active in Reports: 05/29/2012	
Number of Days to Update: 48	

Source: Department of Natural Resources Telephone: 608-261-6422 Last EDR Contact: 07/13/2012 Next Scheduled EDR Contact: 10/22/2012 Data Release Frequency: Quarterly

#### WI CDL: Clandestine Drug Lab Listing

A listing of clandestine drug lab locations in the state.

Date of Government Version: 05/07/2012	Source: Department of Justice
Date Data Arrived at EDR: 06/01/2012	Telephone: 920-832-2751
Date Made Active in Reports: 06/26/2012	Last EDR Contact: 05/15/2012
Number of Days to Update: 25	Next Scheduled EDR Contact: 07/28/2012
	Data Release Frequency: Varies

#### MN CDL: Clandestine Drug Labs

This data was passively gathered. That is, the DOH asks law enforcement and other agencies to notify them of Clandestine Drug Labs (CDLs). They do not require reporting of events. Therefore the data represents only a subset of all CDLs. This data has not been verified. The DOH has made no attempt to verify that reported CDLs actually occurred. They have no knowledge if the CDL was involved in cooking or just consisted of chemicals associated with Meth production. The reports they receive are that a suspected CDL was seized.

Date of Government Version: 04/09/2012 Date Data Arrived at EDR: 04/09/2012 Date Made Active in Reports: 04/18/2012 Number of Days to Update: 9 Source: Department of Health Telephone: 651-215-5800 Last EDR Contact: 07/05/2012 Next Scheduled EDR Contact: 10/22/2012 Data Release Frequency: Varies

## US HIST CDL: National Clandestine Laboratory Register

A listing of clandestine drug lab locations. The U.S. Department of Justice ("the Department") provides this web site as a public service. It contains addresses of some locations where law enforcement agencies reported they found chemicals or other items that indicated the presence of either clandestine drug laboratories or dumpsites. In most cases, the source of the entries is not the Department, and the Department has not verified the entry and does not guarantee its accuracy. Members of the public must verify the accuracy of all entries by, for example, contacting local law enforcement and local health departments.

Date of Government Version: 09/01/2007 Date Data Arrived at EDR: 11/19/2008 Date Made Active in Reports: 03/30/2009 Number of Days to Update: 131 Source: Drug Enforcement Administration Telephone: 202-307-1000 Last EDR Contact: 03/23/2009 Next Scheduled EDR Contact: 06/22/2009 Data Release Frequency: No Update Planned

#### Local Land Records

#### LIENS 2: CERCLA Lien Information

A Federal CERCLA ('Superfund') lien can exist by operation of law at any site or property at which EPA has spent Superfund monies. These monies are spent to investigate and address releases and threatened releases of contamination. CERCLIS provides information as to the identity of these sites and properties.

Date of Government Version: 02/16/2012 Date Data Arrived at EDR: 03/26/2012 Date Made Active in Reports: 06/14/2012 Number of Days to Update: 80 Source: Environmental Protection Agency Telephone: 202-564-6023 Last EDR Contact: 04/30/2012 Next Scheduled EDR Contact: 08/13/2012 Data Release Frequency: Varies

#### LUCIS: Land Use Control Information System

LUCIS contains records of land use control information pertaining to the former Navy Base Realignment and Closure properties.

Date of Government Version: 12/09/2005 Date Data Arrived at EDR: 12/11/2006 Date Made Active in Reports: 01/11/2007 Number of Days to Update: 31

WI LIENS: Environmental Liens Listing Environmental liens listing.

> Date of Government Version: 04/10/2012 Date Data Arrived at EDR: 04/10/2012 Date Made Active in Reports: 05/16/2012 Number of Days to Update: 36

Source: Department of the Navy Telephone: 843-820-7326 Last EDR Contact: 05/21/2012 Next Scheduled EDR Contact: 09/03/2012 Data Release Frequency: Varies

Source: Department of Natural Resources Telephone: 608-267-6713 Last EDR Contact: 07/09/2012 Next Scheduled EDR Contact: 10/22/2012 Data Release Frequency: Varies

## MN LIENS: Environmental Liens Sites included in the Site Remediation System Database that have Environmental Liens. Date of Government Version: 07/06/2006 Date Data Arrived at EDR: 07/07/2006 Date Made Active in Reports: 08/14/2006 Number of Days to Update: 38 Records of Emergency Release Reports HMIRS: Hazardous Materials Information Reporting System

Hazardous Materials Incident Report System. HMIRS contains hazardous material spill incidents reported to DOT.

Date of Government Version: 04/01/2012 Date Data Arrived at EDR: 04/03/2012	Source: U.S. Department of Transportation Telephone: 202-366-4555
Date Made Active in Reports: 06/14/2012	Last EDR Contact: 07/02/2012
Number of Days to Update: 72	Next Scheduled EDR Contact: 10/15/2012 Data Release Frequency: Annually

#### WI SPILLS: Spills Database

A discharge of a hazardous substance that may adversely impact, or threaten to adversely impact public health, welfare or the environment. Spills are usually cleaned up quickly.

Date of Government Version: 03/21/2012	Source: Department of Natural Resources
Date Data Arrived at EDR: 04/11/2012	Telephone: 608-261-6422
Date Made Active in Reports: 05/29/2012	Last EDR Contact: 07/13/2012
Number of Days to Update: 48	Next Scheduled EDR Contact: 10/22/2012
	Data Release Frequency: Quarterly

## MN SPILLS: Spills Database

Spills reported to the Pollution Control Agency.

Date of Government Version: 05/01/2012	Source: Minnesota Pollution Control Agency
Date Data Arrived at EDR: 05/15/2012	Telephone: 651-649-5451
Date Made Active in Reports: 06/22/2012	Last EDR Contact: 06/22/2012
Number of Days to Update: 38	Next Scheduled EDR Contact: 08/27/2012
	Data Release Frequency: Quarterly

### WI AG SPILLS: Agricultural Spill Cases

Spills reported to the Department of Agriculture, Trade & Consumer Protection. There are two types of spills. Long-term: These are mainly pesticide and fertilizer cases. Some might include other contaminants at the same site. Some might involve wood-treaters - which use pesticides. All of them involve spills of products, but these spills generally result from day to day use (chronic spills) rather than accidental spills (acute). Accidental: These are the acute spills of pesticides and fertilizers and only involve pesticides and fertilizers. Most of these are cleaned up and closed within 3 to 6 months.

Date of Government Version: 05/15/2012	Source: Department of Agriculture, Trade & Consumer Protection
Date Data Arrived at EDR: 05/18/2012	Telephone: 608-224-5058
Date Made Active in Reports: 06/26/2012	Last EDR Contact: 05/15/2012
Number of Days to Update: 39	Next Scheduled EDR Contact: 05/28/2012
	Data Release Frequency: Varies

## MN AG SPILLS: Department of Agriculture Spills

This data is a list of pesticide/fertilizer incidents reported to have occurred in Minnesota.

Date of Government Version: 05/15/2012	Source: Department of Agriculture
Date Data Arrived at EDR: 05/17/2012	Telephone: 651-297-3997
Date Made Active in Reports: 06/22/2012	Last EDR Contact: 05/15/2012
Number of Days to Update: 36	Next Scheduled EDR Contact: 08/27/2012
	Data Release Frequency: Semi-Annually

#### Other Ascertainable Records

RCRA-NonGen: RCRA - Non Generators

RCRAInfo is EPA's comprehensive information system, providing access to data supporting the Resource Conservation and Recovery Act (RCRA) of 1976 and the Hazardous and Solid Waste Amendments (HSWA) of 1984. The database includes selective information on sites which generate, transport, store, treat and/or dispose of hazardous waste as defined by the Resource Conservation and Recovery Act (RCRA). Non-Generators do not presently generate hazardous waste.

Date of Government Version: 03/15/2012	Source: Environmental Protection Agency
Date Data Arrived at EDR: 04/04/2012	Telephone: 312-886-6186
Date Made Active in Reports: 05/15/2012	Last EDR Contact: 07/02/2012
Number of Days to Update: 41	Next Scheduled EDR Contact: 10/15/2012
	Data Release Frequency: Varies

#### DOT OPS: Incident and Accident Data

Department of Transporation, Office of Pipeline Safety Incident and Accident data.

Date of Government Version: 07/29/2011	Source: Department of Transporation, Office of Pipeline Safety
Date Data Arrived at EDR: 08/09/2011	Telephone: 202-366-4595
Date Made Active in Reports: 11/11/2011	Last EDR Contact: 05/08/2012
Number of Days to Update: 94	Next Scheduled EDR Contact: 08/20/2012
	Data Release Frequency: Varies

### DOD: Department of Defense Sites

This data set consists of federally owned or administered lands, administered by the Department of Defense, that have any area equal to or greater than 640 acres of the United States, Puerto Rico, and the U.S. Virgin Islands.

Date of Government Version: 12/31/2005 Date Data Arrived at EDR: 11/10/2006 Date Made Active in Reports: 01/11/2007 Number of Days to Update: 62 Source: USGS Telephone: 888-275-8747 Last EDR Contact: 07/19/2012 Next Scheduled EDR Contact: 10/29/2012 Data Release Frequency: Semi-Annually

#### FUDS: Formerly Used Defense Sites

The listing includes locations of Formerly Used Defense Sites properties where the US Army Corps of Engineers is actively working or will take necessary cleanup actions.

Date of Government Version: 12/31/2009		
Date Data Arrived at EDR: 08/12/2010		
Date Made Active in Reports: 12/02/2010		
Number of Days to Update: 112		

Source: U.S. Army Corps of Engineers Telephone: 202-528-4285 Last EDR Contact: 06/11/2012 Next Scheduled EDR Contact: 09/24/2012 Data Release Frequency: Varies

#### CONSENT: Superfund (CERCLA) Consent Decrees

Major legal settlements that establish responsibility and standards for cleanup at NPL (Superfund) sites. Released periodically by United States District Courts after settlement by parties to litigation matters.

Date of Government Version: 12/01/2011	Source: Department of Justice, Consent Decree Library
Date Data Arrived at EDR: 01/25/2012	Telephone: Varies
Date Made Active in Reports: 03/01/2012	Last EDR Contact: 06/27/2012
Number of Days to Update: 36	Next Scheduled EDR Contact: 10/15/2012
	Data Release Frequency: Varies

#### ROD: Records Of Decision

Record of Decision. ROD documents mandate a permanent remedy at an NPL (Superfund) site containing technical and health information to aid in the cleanup.

Date of Government Version: 02/27/2012
Date Data Arrived at EDR: 03/14/2012
Date Made Active in Reports: 06/14/2012
Number of Days to Update: 92

Source: EPA Telephone: 703-416-0223 Last EDR Contact: 06/13/2012 Next Scheduled EDR Contact: 09/24/2012 Data Release Frequency: Annually

### UMTRA: Uranium Mill Tailings Sites

Uranium ore was mined by private companies for federal government use in national defense programs. When the mills shut down, large piles of the sand-like material (mill tailings) remain after uranium has been extracted from the ore. Levels of human exposure to radioactive materials from the piles are low; however, in some cases tailings were used as construction materials before the potential health hazards of the tailings were recognized.

Date of Government Version: 09/14/2010 Date Data Arrived at EDR: 10/07/2011 Date Made Active in Reports: 03/01/2012 Number of Days to Update: 146	Source: Department of Energy Telephone: 505-845-0011 Last EDR Contact: 05/29/2012 Next Scheduled EDR Contact: 09/10/2012 Data Release Frequency: Varies	
MINES: Mines Master Index File Contains all mine identification numbers issue violation information.	ed for mines active or opened since 1971. The data also includes	
Date of Government Version: 08/18/2011 Date Data Arrived at EDR: 09/08/2011 Date Made Active in Reports: 09/29/2011 Number of Days to Update: 21	Source: Department of Labor, Mine Safety and Health Administration Telephone: 303-231-5959 Last EDR Contact: 06/05/2012 Next Scheduled EDR Contact: 09/17/2012 Data Release Frequency: Semi-Annually	
TRIS: Toxic Chemical Release Inventory System Toxic Release Inventory System. TRIS identi land in reportable quantities under SARA Title	fies facilities which release toxic chemicals to the air, water and e III Section 313.	
Date of Government Version: 12/31/2009 Date Data Arrived at EDR: 09/01/2011 Date Made Active in Reports: 01/10/2012 Number of Days to Update: 131	Source: EPA Telephone: 202-566-0250 Last EDR Contact: 05/29/2012 Next Scheduled EDR Contact: 09/10/2012 Data Release Frequency: Annually	
	es manufacturers and importers of chemical substances included on the includes data on the production volume of these substances by plant	
Date of Government Version: 12/31/2006 Date Data Arrived at EDR: 09/29/2010 Date Made Active in Reports: 12/02/2010 Number of Days to Update: 64	Source: EPA Telephone: 202-260-5521 Last EDR Contact: 06/29/2012 Next Scheduled EDR Contact: 10/08/2012 Data Release Frequency: Every 4 Years	
FTTS tracks administrative cases and pestici	ederal Insecticide, Fungicide, & Rodenticide Act)/TSCA (Toxic Substances Control Act) de enforcement actions and compliance activities related to FIFRA, d Community Right-to-Know Act). To maintain currency, EDR contacts the	
Date of Government Version: 04/09/2009 Date Data Arrived at EDR: 04/16/2009 Date Made Active in Reports: 05/11/2009 Number of Days to Update: 25	Source: EPA/Office of Prevention, Pesticides and Toxic Substances Telephone: 202-566-1667 Last EDR Contact: 05/23/2012 Next Scheduled EDR Contact: 09/10/2012 Data Release Frequency: Quarterly	
FTTS INSP: FIFRA/ TSCA Tracking System - FIFRA (Federal Insecticide, Fungicide, & Rodenticide Act)/TSCA (Toxic Substances Control Act) A listing of FIFRA/TSCA Tracking System (FTTS) inspections and enforcements.		
Date of Government Version: 04/09/2009 Date Data Arrived at EDR: 04/16/2009 Date Made Active in Reports: 05/11/2009 Number of Days to Update: 25	Source: EPA Telephone: 202-566-1667 Last EDR Contact: 05/23/2012 Next Scheduled EDR Contact: 09/10/2012 Data Release Frequency: Quarterly	

#### HIST FTTS: FIFRA/TSCA Tracking System Administrative Case Listing

A complete administrative case listing from the FIFRA/TSCA Tracking System (FTTS) for all ten EPA regions. The information was obtained from the National Compliance Database (NCDB). NCDB supports the implementation of FIFRA (Federal Insecticide, Fungicide, and Rodenticide Act) and TSCA (Toxic Substances Control Act). Some EPA regions are now closing out records. Because of that, and the fact that some EPA regions are not providing EPA Headquarters with updated records, it was decided to create a HIST FTTS database. It included records that may not be included in the newer FTTS database updates. This database is no longer updated.

Date of Government Version: 10/19/2006	Source: Environmental Protection Agency
Date Data Arrived at EDR: 03/01/2007	Telephone: 202-564-2501
Date Made Active in Reports: 04/10/2007	Last EDR Contact: 12/17/2007
Number of Days to Update: 40	Next Scheduled EDR Contact: 03/17/2008
	Data Release Frequency: No Update Planned

#### HIST FTTS INSP: FIFRA/TSCA Tracking System Inspection & Enforcement Case Listing

A complete inspection and enforcement case listing from the FIFRA/TSCA Tracking System (FTTS) for all ten EPA regions. The information was obtained from the National Compliance Database (NCDB). NCDB supports the implementation of FIFRA (Federal Insecticide, Fungicide, and Rodenticide Act) and TSCA (Toxic Substances Control Act). Some EPA regions are now closing out records. Because of that, and the fact that some EPA regions are not providing EPA Headquarters with updated records, it was decided to create a HIST FTTS database. It included records that may not be included in the newer FTTS database updates. This database is no longer updated.

Date of Government Version: 10/19/2006	Source: Environmental Protection Agency
Date Data Arrived at EDR: 03/01/2007	Telephone: 202-564-2501
Date Made Active in Reports: 04/10/2007	Last EDR Contact: 12/17/2008
Number of Days to Update: 40	Next Scheduled EDR Contact: 03/17/2008
	Data Release Frequency: No Update Planned

#### SSTS: Section 7 Tracking Systems

Section 7 of the Federal Insecticide, Fungicide and Rodenticide Act, as amended (92 Stat. 829) requires all registered pesticide-producing establishments to submit a report to the Environmental Protection Agency by March 1st each year. Each establishment must report the types and amounts of pesticides, active ingredients and devices being produced, and those having been produced and sold or distributed in the past year.

Date of Government Version: 12/31/2009 Date Data Arrived at EDR: 12/10/2010 Date Made Active in Reports: 02/25/2011 Number of Days to Update: 77 Source: EPA Telephone: 202-564-4203 Last EDR Contact: 04/30/2012 Next Scheduled EDR Contact: 08/13/2012 Data Release Frequency: Annually

#### ICIS: Integrated Compliance Information System

The Integrated Compliance Information System (ICIS) supports the information needs of the national enforcement and compliance program as well as the unique needs of the National Pollutant Discharge Elimination System (NPDES) program.

Date of Government Version: 07/20/2011 Date Data Arrived at EDR: 11/10/2011 Date Made Active in Reports: 01/10/2012 Number of Days to Update: 61 Source: Environmental Protection Agency Telephone: 202-564-5088 Last EDR Contact: 06/21/2012 Next Scheduled EDR Contact: 10/08/2012 Data Release Frequency: Quarterly

#### PADS: PCB Activity Database System

PCB Activity Database. PADS Identifies generators, transporters, commercial storers and/or brokers and disposers of PCB's who are required to notify the EPA of such activities.

Date of Government Version: 11/01/2010	Source: EPA
Date Data Arrived at EDR: 11/10/2010	Telephone: 202-566-0500
Date Made Active in Reports: 02/16/2011	Last EDR Contact: 07/19/2012
Number of Days to Update: 98	Next Scheduled EDR Contact: 10/29/2012
	Data Release Frequency: Annually

#### MLTS: Material Licensing Tracking System

MLTS is maintained by the Nuclear Regulatory Commission and contains a list of approximately 8,100 sites which possess or use radioactive materials and which are subject to NRC licensing requirements. To maintain currency, EDR contacts the Agency on a quarterly basis.

Date of Government Version: 06/21/2011	Source: Nuclear Regulatory Commission
Date Data Arrived at EDR: 07/15/2011	Telephone: 301-415-7169
Date Made Active in Reports: 09/13/2011	Last EDR Contact: 06/11/2012
Number of Days to Update: 60	Next Scheduled EDR Contact: 09/24/2012
	Data Release Frequency: Quarterly

#### RADINFO: Radiation Information Database

The Radiation Information Database (RADINFO) contains information about facilities that are regulated by U.S. Environmental Protection Agency (EPA) regulations for radiation and radioactivity.

Date of Government Version: 01/10/2012 Date Data Arrived at EDR: 01/12/2012 Date Made Active in Reports: 03/01/2012 Number of Days to Update: 49

Source: Environmental Protection Agency Telephone: 202-343-9775 Last EDR Contact: 07/11/2012 Next Scheduled EDR Contact: 10/22/2012 Data Release Frequency: Quarterly

#### FINDS: Facility Index System/Facility Registry System

Facility Index System. FINDS contains both facility information and 'pointers' to other sources that contain more detail. EDR includes the following FINDS databases in this report: PCS (Permit Compliance System), AIRS (Aerometric Information Retrieval System), DOCKET (Enforcement Docket used to manage and track information on civil judicial enforcement cases for all environmental statutes), FURS (Federal Underground Injection Control), C-DOCKET (Criminal Docket System used to track criminal enforcement actions for all environmental statutes), FFIS (Federal Facilities Information System), STATE (State Environmental Laws and Statutes), and PADS (PCB Activity Data System).

Date of Government Version: 10/23/2011 Date Data Arrived at EDR: 12/13/2011 Date Made Active in Reports: 03/01/2012 Number of Days to Update: 79

Source: EPA Telephone: (312) 353-2000 Last EDR Contact: 06/12/2012 Next Scheduled EDR Contact: 09/24/2012 Data Release Frequency: Quarterly

### RAATS: RCRA Administrative Action Tracking System

RCRA Administration Action Tracking System. RAATS contains records based on enforcement actions issued under RCRA pertaining to major violators and includes administrative and civil actions brought by the EPA. For administration actions after September 30, 1995, data entry in the RAATS database was discontinued. EPA will retain a copy of the database for historical records. It was necessary to terminate RAATS because a decrease in agency resources made it impossible to continue to update the information contained in the database.

Date of Government Version: 04/17/1995 Date Data Arrived at EDR: 07/03/1995 Date Made Active in Reports: 08/07/1995 Number of Days to Update: 35

Source: EPA Telephone: 202-564-4104 Last EDR Contact: 06/02/2008 Next Scheduled EDR Contact: 09/01/2008 Data Release Frequency: No Update Planned

#### BRS: Biennial Reporting System

The Biennial Reporting System is a national system administered by the EPA that collects data on the generation and management of hazardous waste. BRS captures detailed data from two groups: Large Quantity Generators (LQG) and Treatment, Storage, and Disposal Facilities.

Date of Government Version: 12/31/2009 Date Data Arrived at EDR: 03/01/2011	Source: EPA/NTIS Telephone: 800-424-9346
Date Made Active in Reports: 05/02/2011	Last EDR Contact: 06/01/2012
Number of Days to Update: 62	Next Scheduled EDR Contact: 09/10/2012
	Data Release Frequency: Biennially

#### WI BRRTS: Bureau of Remediation & Redevelopment Tracking System

BRRTS is a tracking system of contaminated sites. It holds key information for finding out more about a site or an activity. Activity types included are: Abandoned Container - An abandoned container with potentially hazardous contents recovered from a site. No discharge to the environment occurs. If the container did release a hazardous substance, a spill would be associated with the site. Superfund - is a federal program created by Congress in 1980 to finance cleanup of the nation's worst hazardous waste sites. VPLE - Voluntary Property Liability Exemptions apply to sites in which a property owner conducts an environmental investigation and cleanup of an entire property and then receives limits on their future liability. General Property - Environmental actions which apply to the property as a whole, rather than a specific source of contamination, such as the LUST or environmental repair site. Examples would be off-site letters, municipal liability clarification letters, lease letters, voluntary party liability exemption actions, and general liability clarification letters.

Date of Government Version: 03/21/2012 Date Data Arrived at EDR: 04/11/2012 Date Made Active in Reports: 05/29/2012 Number of Days to Update: 48 Source: Department of Natural Resources Telephone: 608-261-6422 Last EDR Contact: 07/13/2012 Next Scheduled EDR Contact: 10/22/2012 Data Release Frequency: Quarterly

#### WI NPDES: NPDES Permit Listing

٧

Ν

A listing of stormwater permit industrial facilities.

	Date of Government Version: 05/29/2012 Date Data Arrived at EDR: 06/01/2012 Date Made Active in Reports: 06/26/2012 Number of Days to Update: 25	Source: Department of Natural Resources Telephone: 608-264-8971 Last EDR Contact: 06/01/2012 Next Scheduled EDR Contact: 09/10/2012 Data Release Frequency: Quarterly
WI N	IANIFEST: Manifest Information Hazardous waste manifest information.	
	Date of Government Version: 12/31/2010 Date Data Arrived at EDR: 08/19/2011 Date Made Active in Reports: 09/15/2011 Number of Days to Update: 27	Source: Department of Natural Resources Telephone: N/A Last EDR Contact: 07/16/2012 Next Scheduled EDR Contact: 10/01/2012 Data Release Frequency: Annually
MN	MANIFEST: Hazardous Waste Manifest Data Hazardous waste manifest data.	
	Date of Government Version: 12/31/2010 Date Data Arrived at EDR: 04/19/2011 Date Made Active in Reports: 05/13/2011 Number of Days to Update: 24	Source: Pollution Control Agency Telephone: 651-296-7258 Last EDR Contact: 05/16/2012 Next Scheduled EDR Contact: 07/02/2012 Data Release Frequency: Annually

#### WI DRYCLEANERS: Five Star Recognition Program Sites

Drycleaning facilities enrolled in the Five Star Recognition Program. The primary focus of the Five Star program is to encourage reductions in the use and emissions of perchloroethylene (perc), a common but potentially hazardous drycleaning solvent. Participating cleaners pursue recycling opportunities, spill prevention strategies, more efficient solvent use, and more wet cleaning to reduce their perc consumption.

Date of Government Version: 04/02/2012 Date Data Arrived at EDR: 04/05/2012 Date Made Active in Reports: 04/24/2012 Number of Days to Update: 19 Source: Department of Natural Resources Telephone: 608-267-3125 Last EDR Contact: 04/02/2012 Next Scheduled EDR Contact: 07/02/2012 Data Release Frequency: Varies

### MN DRYCLEANERS: Registered Drycleaning Facilities

A listing of coin-operated laundries and drycleaning; drycleaning plants, except rug cleaning; and industrial launderers.

Date of Government Version: 03/19/2012 Date Data Arrived at EDR: 03/19/2012 Date Made Active in Reports: 04/18/2012 Number of Days to Update: 30	Source: Pollution Control Agency Telephone: 651-296-6300 Last EDR Contact: 07/16/2012 Next Scheduled EDR Contact: 10/01/2012 Data Release Frequency: Varies
WI WRRSER: Wisconsin Remedial Response Site The WRRSER provides information about loca are known to cause or have a high potential to	ation, status, and priority of sites or facilities in the state which
Date of Government Version: 10/01/1995 Date Data Arrived at EDR: 01/02/1996 Date Made Active in Reports: 02/01/1996 Number of Days to Update: 30	Source: Department of Natural Resources Telephone: 608-261-6422 Last EDR Contact: 07/02/2012 Next Scheduled EDR Contact: 10/15/2012 Data Release Frequency: No Update Planned
WI AIRS: Air Permit Program Listing A listing of permits issued by the Air Permit Pr	ogram.
Date of Government Version: 12/31/2010 Date Data Arrived at EDR: 08/05/2011 Date Made Active in Reports: 09/15/2011 Number of Days to Update: 41	Source: Department of Natural Resources Telephone: 608-266-2621 Last EDR Contact: 07/19/2012 Next Scheduled EDR Contact: 11/05/2012 Data Release Frequency: Annually
MN AIRS: Permit Contact List A listing of permitted AIRS facilities.	
Date of Government Version: 05/31/2012 Date Data Arrived at EDR: 06/01/2012 Date Made Active in Reports: 06/22/2012 Number of Days to Update: 21	Source: Pollution Control Agency Telephone: 651-296-7351 Last EDR Contact: 05/29/2012 Next Scheduled EDR Contact: 05/28/2012 Data Release Frequency: Varies
WI TIER 2: Tier 2 Facility Listing A listing of facilities which store or manufactur	e hazardous materials that submit a chemical inventory report.
Date of Government Version: 12/31/2010 Date Data Arrived at EDR: 04/24/2012 Date Made Active in Reports: 05/03/2012 Number of Days to Update: 9	Source: Department of Natural Resources Telephone: 608-242-3225 Last EDR Contact: 05/21/2012 Next Scheduled EDR Contact: 09/03/2012 Data Release Frequency: Varies
MN TIER 2: Tier 2 Facility Listing A listing of facilities which store or manufactur	e hazardous materials that submit a chemical inventory report.
Date of Government Version: 12/31/2011 Date Data Arrived at EDR: 03/14/2012 Date Made Active in Reports: 04/18/2012 Number of Days to Update: 35	Source: Department of Public Safety Telephone: 651-296-2233 Last EDR Contact: 05/15/2012 Next Scheduled EDR Contact: 08/27/2012 Data Release Frequency: Varies
WI LEAD: Lead Inspection Data Lead inspection information.	
Date of Government Version: 04/29/2011 Date Data Arrived at EDR: 04/29/2011 Date Made Active in Reports: 06/06/2011 Number of Days to Update: 38	Source: Department of Health & Family Services Telephone: 608-267-0473 Last EDR Contact: 06/22/2012 Next Scheduled EDR Contact: 10/08/2012 Data Release Frequency: Annually

#### INDIAN RESERV: Indian Reservations

This map layer portrays Indian administered lands of the United States that have any area equal to or greater than 640 acres.

Date of Government Version: 12/31/2005	Source: USGS
Date Data Arrived at EDR: 12/08/2006	Telephone: 202-208-3710
Date Made Active in Reports: 01/11/2007	Last EDR Contact: 07/19/2012
Number of Days to Update: 34	Next Scheduled EDR Contact: 10/29/2012
	Data Release Frequency: Semi-Annually

SCRD DRYCLEANERS: State Coalition for Remediation of Drycleaners Listing

The State Coalition for Remediation of Drycleaners was established in 1998, with support from the U.S. EPA Office of Superfund Remediation and Technology Innovation. It is comprised of representatives of states with established drycleaner remediation programs. Currently the member states are Alabama, Connecticut, Florida, Illinois, Kansas, Minnesota, Missouri, North Carolina, Oregon, South Carolina, Tennessee, Texas, and Wisconsin.

Date of Government Version: 03/07/2011	Source: Environmental Protection Agency
Date Data Arrived at EDR: 03/09/2011	Telephone: 615-532-8599
Date Made Active in Reports: 05/02/2011	Last EDR Contact: 07/19/2012
Number of Days to Update: 54	Next Scheduled EDR Contact: 11/05/2012
	Data Release Frequency: Varies

#### WI FINANCIAL ASSURANCE 2: Financial Assurance Information Listing

Information for underground storage tanks. Financial assurance is intended to ensure that resources are available to pay for the cost of closure, post-closure care, and corrective measures if the owner or operator of a regulated facility is unable or unwilling to pay.

Date of Government Version: 03/27/2012 Date Data Arrived at EDR: 03/29/2012 Date Made Active in Reports: 04/26/2012 Number of Days to Update: 28

Source: Department of Commerce Telephone: 608-266-0956 Last EDR Contact: 06/22/2012 Next Scheduled EDR Contact: 10/08/2012 Data Release Frequency: Varies

WI FINANCIAL ASSURANCE 3: Financial Assurance Information Listing Financial assurance information listing for hazardous waste facilities.

Date of Government Version: 06/04/2012	Source: Department of Natural Resources	
Date Data Arrived at EDR: 06/06/2012	Telephone: 608-266-1486	
Date Made Active in Reports: 06/26/2012	Last EDR Contact: 05/29/2012	
Number of Days to Update: 20	Next Scheduled EDR Contact: 09/10/2012	
	Data Release Frequency: Annually	
WI FINANCIAL ASSURANCE 1: Financial Assurance Information Listing		
Financial Assurance information.		

Date of Government Version: 03/26/2012 Date Data Arrived at EDR: 03/26/2012 Date Made Active in Reports: 04/24/2012 Number of Days to Update: 29

WI COAL ASH: Coal Ash Disposal Site Listing A listing of coal combusion monofills.

> Date of Government Version: 03/16/2011 Date Data Arrived at EDR: 03/18/2011 Date Made Active in Reports: 04/12/2011 Number of Days to Update: 25

Source: Department of Natural Resources Telephone: 608-266-6965 Last EDR Contact: 07/24/2012 Next Scheduled EDR Contact: 10/08/2012 Data Release Frequency: Varies

Source: Deaprtment of Natural Resources Telephone: 608-267-3538 Last EDR Contact: 07/02/2012 Next Scheduled EDR Contact: 10/15/2012 Data Release Frequency: Varies

MN FINANCIAL ASSURANCE 3: Financial Assurar	nce Information Listing
A listing of financial assurance information for	hazardous waste facilities.
Date of Covernment Version: 00/20/2010	Source: Pollution Control Agona

Date of Government Version: 09/30/2010 Date Data Arrived at EDR: 10/26/2010 Date Made Active in Reports: 11/30/2010 Number of Days to Update: 35 Source: Pollution Control Agency Telephone: 651-296-7258 Last EDR Contact: 06/18/2012 Next Scheduled EDR Contact: 10/01/2012 Data Release Frequency: Varies

#### FEDLAND: Federal and Indian Lands

Federally and Indian administrated lands of the United States. Lands included are administrated by: Army Corps of Engineers, Bureau of Reclamation, National Wild and Scenic River, National Wildlife Refuge, Public Domain Land, Wilderness, Wilderness Study Area, Wildlife Management Area, Bureau of Indian Affairs, Bureau of Land Management, Department of Justice, Forest Service, Fish and Wildlife Service, National Park Service.

Date of Government Version: 12/31/2005 Date Data Arrived at EDR: 02/06/2006 Date Made Active in Reports: 01/11/2007 Number of Days to Update: 339 Source: U.S. Geological Survey Telephone: 888-275-8747 Last EDR Contact: 07/19/2012 Next Scheduled EDR Contact: 10/29/2012 Data Release Frequency: N/A

PCB TRANSFORMER: PCB Transformer Registration Database The database of PCB transformer registrations that includes all PCB registration submittals.

Date of Government Version: 02/01/2011 Date Data Arrived at EDR: 10/19/2011 Date Made Active in Reports: 01/10/2012 Number of Days to Lodote: 83	Source: Environmental Protection Agency Telephone: 202-566-0517 Last EDR Contact: 05/04/2012 Next Scheduled EDR Contact: 08/13/2012
Number of Days to Update: 83	Next Scheduled EDR Contact: 08/13/2012 Data Release Frequency: Varies
	Data Release Frequency. Valles

#### MN FINANCIAL ASSURANCE 1: Financial Assurance Information Listing

Financial assurance is intended to ensure that resources are available to pay for the cost of closure, post-closure care, and corrective measures if the owner or operator of a regulated facility is unable or unwilling to pay.

Date of Government Version: 05/01/2012 Date Data Arrived at EDR: 05/15/2012 Date Made Active in Reports: 06/22/2012 Number of Days to Update: 38 Source: Pollutiona Control Agency Telephone: 651-297-8220 Last EDR Contact: 06/22/2012 Next Scheduled EDR Contact: 08/27/2012 Data Release Frequency: Quarterly

COAL ASH EPA: Coal Combustion Residues Surface Impoundments List

A listing of coal combustion residues surface impoundments with high hazard potential ratings.

Date of Government Version: 08/17/2010	Source: Environmental Protection Agency
Date Data Arrived at EDR: 01/03/2011	Telephone: N/A
Date Made Active in Reports: 03/21/2011	Last EDR Contact: 06/12/2012
Number of Days to Update: 77	Next Scheduled EDR Contact: 09/24/2012
	Data Release Frequency: Varies

#### US FIN ASSUR: Financial Assurance Information

All owners and operators of facilities that treat, store, or dispose of hazardous waste are required to provide proof that they will have sufficient funds to pay for the clean up, closure, and post-closure care of their facilities.

Date of Government Version: 05/24/2012 Date Data Arrived at EDR: 06/05/2012 Date Made Active in Reports: 06/14/2012 Number of Days to Update: 9 Source: Environmental Protection Agency Telephone: 202-566-1917 Last EDR Contact: 05/21/2012 Next Scheduled EDR Contact: 09/03/2012 Data Release Frequency: Quarterly

#### EPA WATCH LIST: EPA WATCH LIST

EPA maintains a "Watch List" to facilitate dialogue between EPA, state and local environmental agencies on enforcement matters relating to facilities with alleged violations identified as either significant or high priority. Being on the Watch List does not mean that the facility has actually violated the law only that an investigation by EPA or a state or local environmental agency has led those organizations to allege that an unproven violation has in fact occurred. Being on the Watch List does not represent a higher level of concern regarding the alleged violations that were detected, but instead indicates cases requiring additional dialogue between EPA, state and local agencies - primarily because of the length of time the alleged violation has gone unaddressed or unresolved.

Date of Government Version: 03/31/2012
Date Data Arrived at EDR: 05/17/2012
Date Made Active in Reports: 06/14/2012
Number of Days to Update: 28

Source: Environmental Protection Agency Telephone: 617-520-3000 Last EDR Contact: 05/15/2012 Next Scheduled EDR Contact: 08/27/2012 Data Release Frequency: Quarterly

#### PRP: Potentially Responsible Parties

A listing of verified Potentially Responsible Parties

Date of Government Version: 02/27/2012	Source: EPA
Date Data Arrived at EDR: 04/04/2012	Telephone: 202-564-6023
Date Made Active in Reports: 05/15/2012	Last EDR Contact: 07/02/2012
Number of Days to Update: 41	Next Scheduled EDR Contact: 10/15/2012
	Data Release Frequency: Quarterly

#### 2020 COR ACTION: 2020 Corrective Action Program List

The EPA has set ambitious goals for the RCRA Corrective Action program by creating the 2020 Corrective Action Universe. This RCRA cleanup baseline includes facilities expected to need corrective action. The 2020 universe contains a wide variety of sites. Some properties are heavily contaminated while others were contaminated but have since been cleaned up. Still others have not been fully investigated yet, and may require little or no remediation. Inclusion in the 2020 Universe does not necessarily imply failure on the part of a facility to meet its RCRA obligations.

Date of Government Version: 11/11/2011 Date Data Arrived at EDR: 05/18/2012 Date Made Active in Reports: 05/25/2012 Number of Days to Update: 7 Source: Environmental Protection Agency Telephone: 703-308-4044 Last EDR Contact: 05/18/2012 Next Scheduled EDR Contact: 08/27/2012 Data Release Frequency: Varies

MN COAL ASH: Coal Ash Disposal Site Listing A listing of coal ash disposal site locations.

> Date of Government Version: 05/22/2012 Date Data Arrived at EDR: 05/22/2012 Date Made Active in Reports: 06/22/2012 Number of Days to Update: 31

Source: Pollution Control Agency Telephone: 651-757-2740 Last EDR Contact: 05/16/2012 Next Scheduled EDR Contact: 08/27/2012 Data Release Frequency: Varies

MN FINANCIAL ASSURANCE 2: Financial Assurance Information listing A listing of financial assurance information for solid waste facilities.

Date of Government Version: 05/01/2012	Sou
Date Data Arrived at EDR: 05/15/2012	Tele
Date Made Active in Reports: 06/22/2012	Las
Number of Days to Update: 38	Nex

Source: Pollution Control Agency Telephone: 651-296-6066 Last EDR Contact: 05/15/2012 Next Scheduled EDR Contact: 08/27/2012 Data Release Frequency: Quarterly

## COAL ASH DOE: Sleam-Electric Plan Operation Data

A listing of power plants that store ash in surface ponds.

Date of Government Version: 12/31/2005
Date Data Arrived at EDR: 08/07/2009
Date Made Active in Reports: 10/22/2009
Number of Days to Update: 76

Source: Department of Energy Telephone: 202-586-8719 Last EDR Contact: 07/16/2012 Next Scheduled EDR Contact: 10/29/2012 Data Release Frequency: Varies

#### EDR PROPRIETARY RECORDS

#### EDR Proprietary Records

Manufactured Gas Plants: EDR Proprietary Manufactured Gas Plants

The EDR Proprietary Manufactured Gas Plant Database includes records of coal gas plants (manufactured gas plants) compiled by EDR's researchers. Manufactured gas sites were used in the United States from the 1800's to 1950's to produce a gas that could be distributed and used as fuel. These plants used whale oil, rosin, coal, or a mixture of coal, oil, and water that also produced a significant amount of waste. Many of the byproducts of the gas production, such as coal tar (oily waste containing volatile and non-volatile chemicals), sludges, oils and other compounds are potentially hazardous to human health and the environment. The byproduct from this process was frequently disposed of directly at the plant site and can remain or spread slowly, serving as a continuous source of soil and groundwater contamination.

Date of Government Version: N/A Date Data Arrived at EDR: N/A Date Made Active in Reports: N/A Number of Days to Update: N/A Source: EDR, Inc. Telephone: N/A Last EDR Contact: N/A Next Scheduled EDR Contact: N/A Data Release Frequency: No Update Planned

#### **OTHER DATABASE(S)**

Depending on the geographic area covered by this report, the data provided in these specialty databases may or may not be complete. For example, the existence of wetlands information data in a specific report does not mean that all wetlands in the area covered by the report are included. Moreover, the absence of any reported wetlands information does not necessarily mean that wetlands do not exist in the area covered by the report.

#### CT MANIFEST: Hazardous Waste Manifest Data

Facility and manifest data. Manifest is a document that lists and tracks hazardous waste from the generator through transporters to a tsd facility.

	Date of Government Version: 05/21/2012 Date Data Arrived at EDR: 05/22/2012 Date Made Active in Reports: 05/31/2012 Number of Days to Update: 9	Source: Department of Energy & Environmental Protection Telephone: 860-424-3375 Last EDR Contact: 05/22/2012 Next Scheduled EDR Contact: 09/03/2012 Data Release Frequency: Annually
NJ N	MANIFEST: Manifest Information Hazardous waste manifest information.	
	Date of Government Version: 12/31/2010 Date Data Arrived at EDR: 07/20/2011 Date Made Active in Reports: 08/11/2011 Number of Days to Update: 22	Source: Department of Environmental Protection Telephone: N/A Last EDR Contact: 07/19/2012 Next Scheduled EDR Contact: 10/29/2012 Data Release Frequency: Annually
NYI	MANIFEST: Facility and Manifest Data Manifest is a document that lists and tracks has facility.	zardous waste from the generator through transporters to a TSD
	Date of Government Version: 05/01/2012 Date Data Arrived at EDR: 05/09/2012 Date Made Active in Reports: 06/14/2012	Source: Department of Environmental Conservation Telephone: 518-402-8651 Last EDR Contact: 05/09/2012

Next Scheduled EDR Contact: 08/20/2012 Data Release Frequency: Annually

PA MANIFEST: Manifest Information Hazardous waste manifest information.

Number of Days to Update: 36

Date of Government Version: 12/31/2010 Date Data Arrived at EDR: 04/27/2012 Date Made Active in Reports: 06/05/2012 Number of Days to Update: 39	Source: Department of Environmental Protection Telephone: 717-783-8990 Last EDR Contact: 07/19/2012 Next Scheduled EDR Contact: 11/05/2012 Data Release Frequency: Annually
RI MANIFEST: Manifest information Hazardous waste manifest information	
Date of Government Version: 12/31/2010	Source: Department of Environmental Management

Date of Government Version: 12/31/2010 Date Data Arrived at EDR: 06/24/2011 Date Made Active in Reports: 06/30/2011 Number of Days to Update: 6

VT MANIFEST: Hazardous Waste Manifest Data Hazardous waste manifest information.

> Date of Government Version: 05/11/2012 Date Data Arrived at EDR: 05/24/2012 Date Made Active in Reports: 06/14/2012 Number of Days to Update: 21

Source: Department of Environmental Conservation Telephone: 802-241-3443 Last EDR Contact: 07/23/2012 Next Scheduled EDR Contact: 11/05/2012 Data Release Frequency: Annually

Oil/Gas Pipelines: This data was obtained by EDR from the USGS in 1994. It is referred to by USGS as GeoData Digital Line Graphs from 1:100,000-Scale Maps. It was extracted from the transportation category including some oil, but primarily gas pipelines.

Telephone: 401-222-2797

Last EDR Contact: 02/27/2012

Data Release Frequency: Annually

Next Scheduled EDR Contact: 06/11/2012

Electric Power Transmission Line Data Source: Rextag Strategies Corp. Telephone: (281) 769-2247 U.S. Electric Transmission and Power Plants Systems Digital GIS Data

Sensitive Receptors: There are individuals deemed sensitive receptors due to their fragile immune systems and special sensitivity to environmental discharges. These sensitive receptors typically include the elderly, the sick, and children. While the location of all sensitive receptors cannot be determined, EDR indicates those buildings and facilities - schools, daycares, hospitals, medical centers, and nursing homes - where individuals who are sensitive receptors are likely to be located.

AHA Hospitals:

Source: American Hospital Association, Inc.

Telephone: 312-280-5991

The database includes a listing of hospitals based on the American Hospital Association's annual survey of hospitals.

Medical Centers: Provider of Services Listing

Source: Centers for Medicare & Medicaid Services

Telephone: 410-786-3000

A listing of hospitals with Medicare provider number, produced by Centers of Medicare & Medicaid Services,

a federal agency within the U.S. Department of Health and Human Services.

Nursing Homes

Source: National Institutes of Health

Telephone: 301-594-6248

Information on Medicare and Medicaid certified nursing homes in the United States.

Public Schools

Source: National Center for Education Statistics

Telephone: 202-502-7300

The National Center for Education Statistics' primary database on elementary

and secondary public education in the United States. It is a comprehensive, annual, national statistical

database of all public elementary and secondary schools and school districts, which contains data that are comparable across all states.

Private Schools

Source: National Center for Education Statistics

Telephone: 202-502-7300

The National Center for Education Statistics' primary database on private school locations in the United States.

Daycare Centers: Day Care Directory Source: Department of Health & Family Services Telephone: 608-266-9314

Flood Zone Data: This data, available in select counties across the country, was obtained by EDR in 2003 & 2011 from the Federal Emergency Management Agency (FEMA). Data depicts 100-year and 500-year flood zones as defined by FEMA.

NWI: National Wetlands Inventory. This data, available in select counties across the country, was obtained by EDR in 2002 and 2005 from the U.S. Fish and Wildlife Service.

Scanned Digital USGS 7.5' Topographic Map (DRG)

Source: United States Geologic Survey

A digital raster graphic (DRG) is a scanned image of a U.S. Geological Survey topographic map. The map images are made by scanning published paper maps on high-resolution scanners. The raster image is georeferenced and fit to the Universal Transverse Mercator (UTM) projection.

#### STREET AND ADDRESS INFORMATION

© 2010 Tele Atlas North America, Inc. All rights reserved. This material is proprietary and the subject of copyright protection and other intellectual property rights owned by or licensed to Tele Atlas North America, Inc. The use of this material is subject to the terms of a license agreement. You will be held liable for any unauthorized copying or disclosure of this material.

## APPENDIX B

Sanborn® Map Report

# Eagle Ridge Business Park

US Hwy 10/STH 29 Prescott, WI 54021

Inquiry Number: 3374549.2 July 25, 2012

# **Certified Sanborn® Map Report**



440 Wheelers Farms Road Milford, CT 06461 800.352.0050 www.edrnet.com

## **Certified Sanborn® Map Report**

<b>Site Name:</b> Eagle Ridge Business Park US Hwy 10/STH 29 Prescott, WI 54021	<b>Client Name:</b> Cedar Corporation 604 Wilson Avenue Menomonie, WI 54751	EDR <sup>®</sup> Environmental Data Resources Inc
EDR Inquiry # 3374549.2	Contact: Matt Taylor	

The complete Sanborn Library collection has been searched by EDR, and fire insurance maps covering the target property location provided by Cedar Corporation were identified for the years listed below. The certified Sanborn Library search results in this report can be authenticated by visiting www.edrnet.com/sanborn and entering the certification number. Only Environmental Data Resources Inc. (EDR) is authorized to grant rights for commercial reproduction of maps by Sanborn Library LLC, the copyright holder for the collection.

## Certified Sanborn Results:

Site Name:	Eagle Ridge Business Park
Address:	US Hwy 10/STH 29
City, State, Zip:	Prescott, WI 54021
Cross Street:	
P.O. #	NA
Project:	NA
Certification #	852B-4D4E-8BAF

## UNMAPPED PROPERTY

This report certifies that the complete holdings of the Sanborn Library, LLC collection have been searched based on client supplied target property information, and fire insurance maps covering the target property were not found.



7/25/12

Sanborn® Library search results Certification # 852B-4D4E-8BAF

The Sanborn Library includes more than 1.2 million Sanborn fire insurance maps, which track historical property usage in approximately 12,000 American cities and towns. Collections searched:

Library of Congress
 University Publications of America
 EDR Private Collection

The Sanborn Library LLC Since 1866™

## Limited Permission To Make Copies

Cedar Corporation (the client) is permitted to make up to THREE photocopies of this Sanborn Map transmittal and each fire insurance map accompanying this report solely for the limited use of its customer. No one other than the client is authorized to make copies. Upon request made directly to an EDR Account Executive, the client may be permitted to make a limited number of additional photocopies. This permission is conditioned upon compliance by the client, its customer and their agents with EDR's copyright policy; a copy of which is available upon request.

#### **Disclaimer - Copyright and Trademark notice**

This Report contains certain information obtained from a variety of public and other sources reasonably available to Environmental Data Resources, Inc. It cannot be concluded from this Report that coverage information for the target and surrounding properties does not exist from other sources. NO WARRANTY EXPRESSED OR IMPLIED, IS MADE WHATSOEVER IN CONNECTION WITH THIS REPORT. ENVIRONMENTAL DATA RESOURCES, INC. SPECIFICALLY DISCLAIMS THE MAKING OF ANY SUCH WARRANTIES, INCLUDING WITHOUT LIMITATION, MERCHANTABILITY OR FITNESS FOR A PARTICULAR USE OR PURPOSE. ALL RISK IS ASSUMED BY THE USER. IN NO EVENT SHALL ENVIRONMENTAL DATA RESOURCES, INC. BE LIABLE TO ANYONE, WHETHER ARISING OUT OF ERRORS OR OMISSIONS, NEGLIGENCE, ACCIDENT OR ANY OTHER CAUSE, FOR ANY LOSS OF DAMAGE, INCLUDING, WITHOUT LIMITATION, SPECIAL, INCIDENTAL CONSEQUENTIAL, OR EXEMPLARY DAMAGES. ANY LIABILITY ON THE PART OF ENVIRONMENTAL DATA RESOURCES, INC. IS STRICTLY LIMITED TO A REFUND OF THE AMOUNT PAID FOR THIS REPORT. Purchaser accepts this Report "AS IS". Any analyses, estimates, ratings, environmental risk for any property. Only a Phase I Environmental Site Assessment performed by an environmental professional can provide information regarding the environmental risk for any property. Additionally, the information provided in this Report is not to be construed as legal advice.

Copyright 2012 by Environmental Data Resources, Inc. All rights reserved. Reproduction in any media or format, in whole or in part, of any report or map of Environmental Data Resources, Inc., or its affiliates, is prohibited without prior written permission.

EDR and its logos (including Sanborn and Sanborn Map) are trademarks of Environmental Data Resources, Inc. or its affiliates. All other trademarks used herein are the property of their respective owners.

# APPENDIX C

Aerial Photographs



1939 Aerial Photo – USDA



1947 Aerial Photo – USGS



1984 Aerial Photo – WDOT



1994 Aerial Photo – WDOT (right-hand corners of photo are edges of original photo)



2001 Aerial Photo – WDOT



2010 Aerial Photo – WROC



2010 Aerial Photo – NAIP